ECOLOGIA BALKANICA

International Scientific Research Journal of Ecology

Special Edition 5

2022

BSB ECO MONITORING

Joint Monitoring for Environmental Protection in BSB countries Project Number: BSB-884





UNION OF SCIENTISTS IN BULGARIA – PLOVDIV



UNIVERSITY OF PLOVDIV PUBLISHING HOUSE

International Standard Serial Number Online ISSN 1313-9940; Print ISSN 1314-0213 (from 2009-2015)

Aim & Scope

"Ecologia Balkanica" is an international scientific journal, in which original research articles in various fields of Ecology are published, including ecology and conservation of microorganisms, plants, aquatic and terrestrial animals, physiological ecology, behavioural ecology, population ecology, population genetics, community ecology, plant-animal interactions, ecosystem ecology, parasitology, animal evolution, ecological monitoring and bioindication, landscape and urban ecology, conservation ecology, as well as new methodical contributions in ecology. The journal is dedicated to publish studies conducted on the Balkans and Europe. Studies conducted anywhere else in the World may be accepted only as an exception after decision of the Editorial Board and the Editor-In-Chief.

Published by the Union of Scientists in Bulgaria – Plovdiv and the University of Plovdiv Publishing house – twice a year. Language: English.

Peer review process

All articles included in "Ecologia Balkanica" are peer reviewed. Submitted manuscripts are sent to two or three independent peer reviewers, unless they are either out of scope or below threshold for the journal. These manuscripts will generally be reviewed by experts with the aim of reaching a first decision as soon as possible. The journal uses the double anonymity standard for the peer-review process. Reviewers do not have to sign their reports and they do not know who the author(s) of the submitted manuscript are.

We ask all authors to provide the contact details (including e-mail addresses) of at least four potential reviewers of their manuscript. These should be experts in their field of study, who will be able to provide an objective assessment of the manuscript. Any suggested peer reviewers should not have published with any of the authors of the manuscript within the past five years and should not be members of the same research institution. Members of the Editorial Board of the journal can be nominated. Suggested reviewers will be considered alongside potential reviewers identified by their publication record or recommended by Editorial Board members.

Once an article is accepted, it is published in Ecologia Balkanica immediately online first as a PDF file. The paper will subsequently be published in both full text formatted PDF online (open access).

Abstracting & Coverage

- Scopus (SJR₂₀₂₁ = 0.137; SiteScore₂₀₂₁ = 0.4; SNIP₂₀₂₁ = 0.241)
- SCImago Journal Rank (SJR, 2016-2021 Q4)
- Thomson Reuters Master Journal List Zoological Record (Web Of Science)
- Thomson Reuters BIOSIS Reviews (Web Of Science)
- Thomson Reuters Biological Abstracts (Web Of Science)
- Index Copernicus (ICv₂₀₁₉=111.46; ICv₂₀₂₀=115.02)
- EBSCO
- CAB International CABI Abstracts
- Elsevier (GEOBASE)
- Ulrich's Web (ProQuest)
- Google Scholar Search Engine and many others.

Editorial Board

Editor-In-Chief:

Prof. Iliana Velcheva, PhD University of Plovdiv, Faculty of Biology, Department of Ecology and Environmental Conservation, Plovdiv, BULGARIA

Co-Editor-In-Chief:

Assoc. Prof. Ivelin Mollov, PhD University of Plovdiv, Faculty of Biology, Department of Ecology and Environmental Conservation, Plovdiv, BULGARIA

Editorial Secretary:

Chief Assist. Prof. Vessela Yancheva, PhD University of Plovdiv, Faculty of Biology, Department of Ecology and Environmental Conservation, Plovdiv, BULGARIA

Subject Editors/Responsible Editors:

*Ecology and conservation of microorganisms -*Prof. Velizar Gochev, PhD University of Plovdiv, Faculty of Biology, Department of Biochemistry and Microbiology, BULGARIA

Ecology of plants, community ecology -

Assoc. Prof. Kiril Vasilev, PhD Institute of Biodiversity and Ecosystem Research, BAS, Sofia, BULGARIA

Ecology of invertebrates – Sára Ferenti, PhD

University of Oradea, Faculty of Informatics and Sciences, Department of Biology, Oradea, ROMANIA

*Ecology of vertebrates, animal evolution -*Prof. Kerim Çiçek, PhD

Ege University, Faculty of Science, Biology Department, Bornova/Izmir, TURKEY

Landscape and urban ecology; conservation ecology; physiological ecology; behavioral ecology; parasitology -

Assoc. Prof. Ivelin Mollov, PhD University of Plovdiv, Faculty of Biology, Department of Ecology and Environmental Conservation, Plovdiv, BULGARIA

*Population genetics; genotoxicity -*Prof. Evgenya Ivanova, DSc University of Plovdiv, Faculty of Biology, Department of Developmental Biology, BULGARIA

Ecological monitoring and bioindication; ecotoxicology; soil ecology; ecosystem ecology - Assoc. Prof. Gana Gecheva, PhD

University of Plovdiv, Faculty of Biology, Department of Ecology and Environmental Conservation, Plovdiv, BULGARIA

Advisory Board:

Assoc. Prof. Dilian Georgiev, DSc University of Plovdiv, Faculty of Biology, Department of Ecology and Environmental Conservation, Plovdiv, BULGARIA

Chief Assist. Prof. Slaveya Petrova, PhD University of Plovdiv, Faculty of Biology, Department of Ecology and Environmental Conservation, Plovdiv, BULGARIA

Prof. Peter Genov, DSc Institute of Biodiversity and Ecosystem Research, BAS, Sofia, BULGARIA

Prof. Rumen Mladenov, PhD University of Plovdiv, Faculty of Biology, Department of Botany, BULGARIA

Prof. Georgi Georgiev, DSc Forest Research Institute, BAS, Sofia, BULGARIA

Prof. Dan Cogălniceanu, PhD Ovidius University Constanta, ROMANIA

Prof. Bilal Öztürk. PhD EGE University, Izmir, TURKEY

Prof. Elena Zheleva, PhD University of Forestry, Sofia, BULGARIA

Prof. Željko Tomanović, DSc Belgrade University, Faculty of Biology, Department of Comparative Morphology and Systematics of Animals, SERBIA

Prof. Jordan Živanović, PhD "Goce Delcev" University, Department of Geology and Geophysics, Stip, MACEDONIA

Prof. Vladimir Pešić, PhD University of Montenegro, Department of Biology, MONTENEGRO

Assoc Prof. Emilia Varadinova, PhD Institute of Biodiversity and Ecosystem Research, BAS, Sofia, BULGARIA South-West University, Blagoevgrad, BULGARIA

Assoc Prof. Atanas Arnaudov, PhD University of Plovdiv, Faculty of Biology, Department of Human Anatomy and Physiology, Plovdiv, BULGARIA

Assoc. Prof. Marko Sabovljević, PhD University of Belgrade, Faculty of Biology, Institute of Botany and Garden, SERBIA

Assoc. Prof. Ignacy Kitowski, PhD State School of Higher Education in Chelm, POLAND

Assist. Prof. Joanna Czarnecka, PhD Maria Curie-Sklodowska University, Institute of Biology, Department of Ecology, Lublin, POLAND Assist. Prof. László Antal, PhD

University of Debrecen, Faculty of Science and Technology, Department of Hydrobiology, Debrecen, HUNGARY

Pedro Vinagre, PhD

WavEC - Offshore Renewables, Marine Environment and Public Policies Team, Lisboa, PORTUGAL

Contact Publisher

Union of Scientists in Bulgaria – Plovdiv 6 Metropolit Paisii Str., 4000 Plovdiv, BULGARIA E-mail: ecologia_balkanica@abv.bg University of Plovdiv Publishing House 24 Tsar Assen Str., 4000 Plovdiv, BULGARIA

IMPORTANT: Since 2016 the journal is published ONLY electronically (**open access**). You may access the full text of all issues of "Ecologia Balkanica" from our website: **https://www.ecologia-balkanica.com**

Open Access Policy

Ecologia Balkanica provides immediate open access to its content on the principle that making research freely available to the public supports a greater global exchange of knowledge. Open Access in journal publishing means:

* Direct, barrier-free, online dissemination of scientific results at no charge for readers Authors retain the copyright of their articles,

* Open Access papers may be copied, downloaded, and used for text- and data-mining purposes, provided that such uses are fully attributed on a non-commercial basis,

* High visibility of the work - anyone can read your article at no charge,

* Higher citation rates due to higher visibility,

* Quick publishing as pre-prints published immediately upon acceptance,

* Articles are archived and searched through several major OA repositories

Manuscript submission

The following types of manuscripts are accepted: short research notes (up to 4 pages), research articles (up to 10 pages) and review papers (up to 20 pages). Short research notes are shorter submissions of a preliminary nature or those including new records or observed phenomenon etc. Research articles should present significant original research in the various fields of ecology. Review papers should deal with topics of general interest or of contemporary importance, being synthetic rather than comprehensive in emphasis. Authors of Review papers should consult with the Editor before submission.

Submitted manuscripts are sent to two or three independent peer reviewers, unless they are either out of scope or below threshold for the journal. These manuscripts will generally be reviewed by experts with the aim of reaching a first decision as soon as possible. The journal uses the double anonymity standard for the peer-review process. Reviewers do not have to sign their reports and they do not know who the author(s) of the submitted manuscript are.

Once an article is accepted, it is published in Ecologia Balkanica immediately online first as a PDF file. The paper will subsequently be published in both full text formatted PDF online (open access) and in the print copy of the journal. The **rejection rate** of received manuscripts of the journal for **2021** is **47.95**%.

Cover photo: The mouth of Veleka River, Sinemorets, Strndzha Mts., photo: Ivelin Mollov.

BSB ECO MONITORING Joint Monitoring for Environmental Protection in BSB countries Project Number: BSB-884

Project "Joint Monitoring for Environmental Protection in BSB countries" is aimed at solving common problems of nature parks and protected areas in the Black Sea Basin (BSB). The overall project objective is to contribute to increasing the level of availability of crossborder compatible environmental monitoring data and information in nature parks and protected areas in BSB. The major project outcome will be the creation of an intelligent platform for the collection, processing and analysis of environmental data via Web-based cloud service for automatic data collection from wireless sensor networks and Web-based cloud service for video content. An Online Monitoring System (OMS) for environmental data in BSB will integrate the measurement data and will serve as a platform for the dissemination of the collected information and data. The developed smart technologies and intelligent wireless sensor networks will also be used for conducting a monitoring of the condition of natural habitats and the availability of invasive species, and for distance observation of territories which are most dependent on climate change and anthropogenic influences.

A cross-border team of researchers will develop a common methodology for monitoring the condition of natural habitats and the availability of invasive species and conduct the monitoring. The methodology will guarantee the collection of compatible data and topical information about the location and size of damaged areas, the types of pressure and the evaluation of potential sources and forms of threat. For each nature park or protected area, permanent sampling control sites will be designated in which experts and volunteers will perform annual field observations. Based on the collected monitoring information a report will be developed based on the assessed existing and potential sources and forms of pressure on key areas within protected territories of the Black Sea Basin and a List of proposed measures to be undertaken towards pollution preservation and restoration of the monitored key areas.

More information available at: https://bsbecomonitoring.net/ and https://aktorpus.eu.



Prof. Nevena Mileva, PhD Project supervisor

ECOLOGIA BALKANICA - Special Edition 5/2022

CONTENTS

Research Articles

Macrophytes in the Veleka River, Bulgaria: Species Diversity and Assessment of the Ecological Status <i>Gana M. Gecheva , Emil S. Yordanov, Silviya Y. Stankova</i>
Monitoring of Vascular Plant Species from the Southeastern Part of Strandzha Nature Park, Bulgaria
Plamen S. Stoyanov, Rumen D. Mladenov, Nevena S. Mileva, Krasimir T. Todorov
New Records of Terrestrial Gastropods (Gastropoda, Mollusca) from Strandzha Mts. (Bulgaria) and its Adjacent Coastal Area
Dilian Georgiev, Ivaylo Dedov
The Psocoptera of Strandzha Mts and its Adjacent Black Sea Coast: Published Data and New Records
Dilian G. Georgiev
Comparing Two Models of UAVs (drones) as a Monitoring Tool for Freshwater Turtles <i>Emil S. Yordanov, Ivelin A. Mollov</i>
Distribution of the Amphibians and Reptiles along the Southern Black Sea Coast and Strandzha Nature Park (SE Bulgaria) Ivelin A. Mollov, Nikolay D. Natchev, Teodora V. Koynova, Ivan Z. Kambourov, Milen H. Rashkov, Dimityr A. Dimitrov, Ognyan B. Todorov, Tsvetelina D. Petrova, Kristian B. Vladov, Spas G. Uzunov
Short notes
On the Distribution of the Otter (<i>Lutra lutra</i> L.) in Nature Park "Strandzha" (Bulgaria) Dilian G. Georgiev
On the Freshwater Snails of Strandzha Mountains and its Adjacent Coastal Area Dilian Georgiev, Teodora Trichkova, Milcho Todorov, Ivaylo Dedov
A Case of Deformed Carapaces of the European Pond Turtle (<i>Emys orbicularis</i>) from Veleka River (SE Bulgaria)
Ivelin A. Mollov, Tsvetelina D. Petrova
Body Condition of the European Pond Turtle (<i>Emys orbicularis</i>) and the Balkan Pond Turtle (<i>Mauremys rivulata</i>) from Silistar River (SE Bulgaria)
Ivelin A. Mollov

ECOLOGIA BALKANICA

2022, Special Edition 5

pp. 1-5

Macrophytes in the Veleka River, Bulgaria: Species Diversity and Assessment of the Ecological Status

Gana M. Gecheva^{*0}, Emil S. Yordanov, Silviya Y. Stankova

University of Plovdiv "Paisii Hilendarski", Faculty of Biology, Department of Ecology and Environmental Conservation, 2 Todor Samodumov Str., 4000 Plovdiv, BULGARIA *Corresponding author: ggecheva@uni-plovdiv.bg

Abstract. Thirty-seven aquatic macrophyte species from three taxonomic groups (pteridophytes, bryophytes, spermatophytes) were registered at four sites along Veleka River in the period 2009-2020. Hydrophytes and bryophytes dominated macrophyte assemblages. Macrophyte-based assessment resulted in good and high ecological status. Based on the results it was suggested the lower Veleka River to be regularly studied in order to maintain its good ecological status and to monitor the highly invasive *Elodea canadensis* and *Elodea nuttallii*.

Key words: aquatic macrophytes, invasive macrophytes, ecological status.

Introduction

Veleka River is the largest and the longest river in Strandzha Mountain, Southeastern part of Bulgaria. It springs into Turkish territory through many karst springs;, runs through primary forest within ecosystems the natural park Strandzha and flows into the Black Sea, near the village of Sinemorets. Its watershed covers an area of 1054.6 km² of which 788 km² on the territory of Bulgaria (Lizama-Rivas & Koleva-Lizama, 2017).

A strong reduction in river flow during 1991-2007 was reported with 44% decline in mean annual volumes (Lizama-Rivas & Koleva-Lizama, 2017). In addition, in the area of Veleka River the forecast for change in the flow is the spring flow to decrease to 30%, summer to 35% (Environmental Assessment Report of the draft Cross-Border Cooperation Programme 2021-2027, 2021).

Ecologia Balkanica https://ecologia-balkanica.com Biological literature data for Veleka River canyon are scarce. Algae cenoses were studied in 2010–2012 (Velichkova & Kiryakov, 2014), as well as the two native freshwater turtles (*Emys orbicularis* and *Mauremys rivulata*) were studied in 2010– 2014 (Popgeorgiev et al., 2017) and again in 2021 (Mollov et al., 2021).

Macrophytes – the major primary producers in rivers, food and refuge for macroinvertebrates and fish, are one of the biological elements for assessing the ecological status. There were no published data for macrophyte communities along Veleka River in Bulgaria and the current study aimed to contribute to the knowledge of aquatic flora in the river.

Material and Methods

The data was collected during the period 2009 to 2020 years and covered 3

Union of Scientists in Bulgaria – Plovdiv University of Plovdiv Publishing House

Macrophytes in the Veleka River, Bulgaria: Species Diversity and Assessment of the Ecological Status

different river types (R4, R10 and R16) and 4 sites (Fig.1). Aquatic macrophytes were studied along a 100 m sections and records were made at species level. The nomenclature followed Hill et al. (2006) for mosses and Euro + Med (Euro+Med PlantBase, 2022) for vascular plants. The abundance was registered using a five-level scale (Kohler, 1978): 1 = very rare, 2 = infrequent, 3 = common, 4 = frequent, 5 =abundant, predominant.

The database contained also abiotic data featuring site characteristics (altitude, channel width and level, flow velocity, etc.) and some basic physio-chemical characteristics (pH, temperature, electrical conductivity). Abiotic parameters flow velocity, shading, mean water level were determined in a semi-quantitative way as described in Gecheva et al. (2021).

Reference Index (RI) and ecological quality ratio (EQR) were calculated after Gecheva et al. (2013).



Fig. 1. Location of the studied sites.

Results and Discussion

Studied sites along the upper Veleka River were slightly alkaline and with

moderate conductivity, while river water at the mouth was influenced by the Black Sea (Table 1).

species Thirty-seven from 3 taxonomic groups (bryophytes, spermatophytes) pteridophytes, were recorded (Table 2). Almost 40% of taxa were hydrophytes. Helophytes (n=15) were the second largest group. Only 3 aquatic moss species were registered but they were common for all river sites of the upper and middle Veleka River. Platyhypnidium riparioides, indicator of undisturbed habitats, dominated communities at sites close to Brashlyan and Kosti villages. Myriophyllum spicatum was the most common species along the river.

Species richness varied between 5 and 14 taxa. Sites with highest richness were those close to Brodilovo and Sinemorets villages. The macrophyte assemblage at the last site in 2020, was dominated by hornwort, naiads and waterweeds, and includes also endangered yellow waterlily and pondweeds. Two invasive aquatic macrophyte species *Elodea nuttallii* and *Elodea canadensis* were recorded during the last sampling campaign at the site. Both species tolerate disturbances, brackish water and salinity (Josefsson, 2011). Among the *Elodea* species negative effects are rapid development of dense monospecific stands, decreased light penetration and water movement. Thus, in the next years it should be monitored whether they will occur upstream and if they replace natural aquatic macrophytes.

The macrophyte-based ecological status was in the range from good to high for the studied 4 sites during the years 2009 to 2020 (Table 1). The assessed good status at the semi-mountain river site in 2009 can be linked to the slight deterioration of the water, particularly of nitrogen (Environmental nitrate Assessment Report of the draft Cross-Border Cooperation Programme 2021-2027, 2021). As pointed out above, the lower Veleka River has to be regularly studied in order to maintain its good ecological status and to monitor the highly invasive taxa development.

Table 1. List of the studied sites, coordinates, altitude, abiotic and physio-chemical parameters. Legend: R4 – semi-mountain rivers in Ecoregion 12 Pontic province; R10 – large Black Sea rivers; R16 – Balck Sea river firths in Ecoregion 12 Pontic province.

Site	Brashlyan village	before Kosti village	Brodlilovo village	Sinemorets village
National type	R4	R10	R10	R16
Latitude	42.068957	42.051667	42.0815	42.0605
Longitude	27.452058	27.765	27.85983333	27.96669
Altitude (m a.s.l.)	240	27	14	4
Mean width (m)	6	6	6	50
Velocity	rapidly running	slowly running	slowly running	barely visible
Shading	sunny	completely shaded	sunny	sunny
Water level	medium	low	low	low
pН	8.7	7.9	8.2	9.1
T (°C)	16.4	16.3	19.6	25.1
$C (\mu S \text{ cm}^{-1})$	298	468	401	838
Macrophyte-based status	good	high	high	good

Table 2. List of the registered aquatic macrophte species and groups with regard the link to the water after Birk et al. (2007). Legend: BRm - mosses; PHe - helophytes ; PHg - hygrophytes; PHy - hydrophytes; PTE - pteridophytes.

Species	Group
Bidens tripartita L.	PHe
Bryum pallens Sw. ex anon.	BRm
Carex acuta L.	PHe
Ceratophyllum demersum L.	PHy
Cyperus fuscus L.	PHe
Cyperus longus L.	PHg
Elodea canadensis Michx.	PHy
Elodea nuttallii (Planch.) H.St.John	PHy
Equisetum arvense L.	PTĚ
Equisetum telmateia Ehrh.	PTE
Groenlandia densa (L.) Fourr.	PHy
Juncus effusus L.	PHe
Lemna minor L.	PHy
<i>Leptodictyum riparium</i> (Hedw.) Warnst.	BRm
Lycopus europaeus L.	PHe
Lythrum salicaria L.	PHe
Mentha aquatica L.	PHe
Myriophyllum spicatum L.	PHy
Najas marina L.	PHy
Najas minor All.	PHy
Nuphar lutea Sm.	PHy
Iris pseudacorus L.	PHe
Paspalum paspalodes (Michx.) Scribn.	PHg
Phragmites australis (Cav.) Trin. ex Steud.	PHe
Platyhypnidium riparioides (Hedw.) Dixon	BRm
Polygonum hydropiper L.	PHe
Polygonum lapathifolium L.	PHe
Polygonum mite Schrank	PHe
Potamogeton crispus L.	PHy
Potamogeton natans L.	PHy
Potamogeton nodosus Poir.	PHy
Potamogeton perfoliatus L.	PHy
Potamogeton polygonifolius Pourr.	PHy
Ranunculus repens L.	PHg
Sparganium erectum L.	PHe
Typha angustifolia L.	PHe
Typha latifolia L.	PHe

Acknowledgments

This publication was produced with the financial assistance of the European Union under the project "BSB ECO MONITORING - 884" funded by Joint Operational Program for Cross-Border Cooperation - the European Neighborhood Instrument "Black Sea Basin 2014-2020. Its contents are the sole responsibility of the authors and do not necessarily reflect the views of the European Union.

This research was partially conducted under the project "Validation of the typology and classification system in Bulgaria for assessment the ecological status of surface water bodies of categories "river", "lake", and "transitional waters", Dicon– UBA–Deltares, World Bank.

References

- Birk, S., Willby, N., Chauvin, C., Coops, H.C., Denis, L. & Galoux, D. (2007). Report on the Central Baltic River GIG Macrophyte Intercalibration Exercise. Retrieved from uni-due.de.
- Environmental Assessment Report of the draft Cross-Border Cooperation Programme 2021-2027 co-financed under the Instrument for Pre-Accession Assistance between the Republic of Bulgaria and the Republic of Turkey and the draft Territorial Strategy for Integrated (2021). Ministry Measures. of Regional Development and Public Works. BT-Engineering EOOD, 497. Retrieved from ipa-cbc-007.eu.
- Euro+Med PlantBase The Information Resource for Euro-Mediterranean Plant Diversity. (2006). Retrieved from bgbm.org/EuroPlusMed/.
- Gecheva, G., Pall, K., Todorov, M., Traykov, I., Gribacheva, N., Stankova, S. & Birk, S. (2021). Anthropogenic Stressors in Upland Rivers: Aquatic Macrophyte Responses. A Case Study from Bulgaria. *Plants, 10,* 2708. doi: 10.3390/plants10122708.
- Gecheva, G., Dimitrova-Dyugerova, I. & Cheshmedjiev, S. (2013). Macrophytes. In: Belkinova, D. & Gecheva, G. (Eds.). *Biological analysis* and ecological assessment of the surface

water types in Bulgaria. Plovdiv, Bulgaria: Plovdiv University Press.

- Popgeorgiev, G., Kornilev, Y.V., Natchev, N., Naumov, B., Ivanchev, I., Slavchev, М., Stoyanov, Α & (2017). Tzankov, N. Spatial Distribution of Emys orbicularis (L., 1758) and Mauremys rivulata (Valenciennes, 1833) in the Lower River, Bulgaria: Veleka First Observations. Acta zoologica bulgarica, Suppl. 10, 129-132.
- Hill, M.O., Bell, N., Bruggeman-Nannenga, M.A., Brugués, M., Cano, M.J., Enroth, J., Flatberg, K.I., Frahm, J.-P., Gallego, M.T., Garilleti, R., Guerra, J., Holyoak, Hedenäs, L., D.T., Hyvönen, Ignatov, M.S., Lara, F., Mazimpaka, V., Muñoz J. & Söderström L. (2006). An annotated checklist of the mosses of Europe and Macaronesia. Journal of Bryology, 198-267. 28, doi: 10.1179/174328206X119998.
- Josefsson, M. (2011). NOBANIS Invasive Species Fact Sheet - *Elodea canadensis*, *Elodea nuttallii* and *Elodea callitrichoides*. Retrieved from nobanis.org.
- Kohler, A. (1978). Methoden der Kartierung von Flora und Vegetation von Süßwasserbiotopen. *Landschaft und Stadt*, 10, 73–85.
- Lizama-Rivas, B.L. & Koleva-Lizama, I. (2017). Influence of climate variability on water resources in the Bulgarian South Black Sea basin. *International Journal of Science and Research*, 6(5), 64-69.
- Mollov, I., Petrova, Ts., Todorov, O. (2021). Local and Invasive Species of Freshwater Turtles (Reptilia: Emydidae, Geoemydidae) in the Eastern Part of Strandzha Nature Park (Bulgaria) - Distribution and Populations Assessment. *Ecologia Balkanica*, 13(2), 223-237.

Velichkova, K. & Kiryakov, I. (2014). Algae cenoses with dominate *Homoeothrix varians* Geitler and *Homoeothrix crustaceae* Woronichin in the Veleka River, Bulgaria. Agricultural Science *and Technology*, 6(4), 460–464.

> Received: 01.07.2022 Accepted: 23.07.2022

ECOLOGIA BALKANICA

2022, Special Edition 5

pp. 7-15

Monitoring of Vascular Plant Species from the Southeastern Part of Strandzha Nature Park, Bulgaria

Plamen S. Stoyanov^{1,2°}, Rumen D. Mladenov^{1,2°}, Nevena S. Mileva^{3°}, Krasimir T. Todorov^{1*°}

¹University of Plovdiv "Paisii Hilendarski", Faculty of Biology, Department of Botany andBiological Education, 24 Tzar Assen Str., Plovdiv 4000, BULGARIA ²Medical University of Plovdiv, Faculty of Pharmacy, Department of Bioorganic Chemistry,120 Bratya Bukston Blvd., Plovdiv 4000, BULGARIA ³University of Plovdiv "Paisii Hilendarski", Faculty of Physics and Technology, Department of Electronics, Communications and Information Technology, 24 Tzar Assen Str., Plovdiv 4000, BULGARIA ^{*}Corresponding author: ktodorov@uni-plovdiv.bg

Abstract. The study presents data on some invasive and conservation-significant species in two protected areas of the Strandzha Nature Park – Protected Area "Marina Reka" and Protected Area "Silistar". There were monitored the protected species *Pancratium maritimum, Calluna vulgaris, Daphne pontica, Ilex colchica, Rhododendron ponticum, Mespilus germanica,* and *Taxus baccata,* as well as an invasive species – *Amorpha fruticosa,* whose population borders that of *Pancratium maritimum.* The projective coverage of species in the sample areas and the total projective coverage of the vegetation have been studied also measures for their protection have been indicated.

Key words: invasive and protected plants, Protected Area "Marina Reka", Protected Area "Silistar", Strandzha Nature Park.

Introduction

Strandzha Nature Park is one of the largest protected areas in Bulgaria. It is located in the southeastern part of the country and borders the Republic of Turkey. It was declared a national park by Order NoRD-30 from 24 January 1995, State Gazette number 15/1995. The goal is longterm conservation of the unique nature of Veleka River and Rezovska River watersheds and ensuring sustainable socio-economic development in the region (Zahariev, 2014).

The category of the park is changed in the natural park by Order NoRD-350 from 14

Ecologia Balkanica https://ecologia-balkanica.com July 2000, State Gazette number 66/2000. In the park areas present their own status of nature conservation: 5 reserves, 19 protected areas and 7 landmarks. After twice reducing the area of the park in 2001 and 2013, its total area is 116054.21 ha.

The flora of the Nature Park is distinguished by its large number of species, which were widespread during the Tertiary (Tertiary relics) – 63 species. Among them, *Rhododendron ponticum, Daphne pontica,* and less often *Vaccinium arctostaphylos* are major participants and formers of plant communities

> Union of Scientists in Bulgaria – Plovdiv University of Plovdiv Publishing House

and the rest are among the species of greatest conservation importance, such as *Ilex colchica* and others (Zahariev, 2016).

The aim of the present research work is a pilot study on the status of some plant species of conservation importance in the two protected areas within the Strandzha Nature Park – "Marina Reka" and "Silistar", as well as to identify possible threats to their conservation that would serve as a basis for further monitoring studies.

Material and Methods

The subject of the study were the species *Amorpha fruticosa* Linnaeus,

Pancratium maritimum Linnaeus, Calluna vulgaris (Linnaeus) Hull, Daphne pontica Linnaeus, Ilex colchica Pojark., Rhododendron Mespilus germanica ponticum Linnaeus, Linnaeus, and Taxus baccata Linnaeus; from the two protected localities: Silistar Protected Area, next to the road to the village of Sinemorets (Amorpha fruticosa and Pancratium maritimum) and Marina River Protected Area, on the road to the town of Malko Tarnovo, near the village of Bulgari (Calluna vulgaris, Daphne pontica, Ilex colchica, Rhododendron ponticum, Mespilus germanica, and Taxus baccata) (Fig. 1).

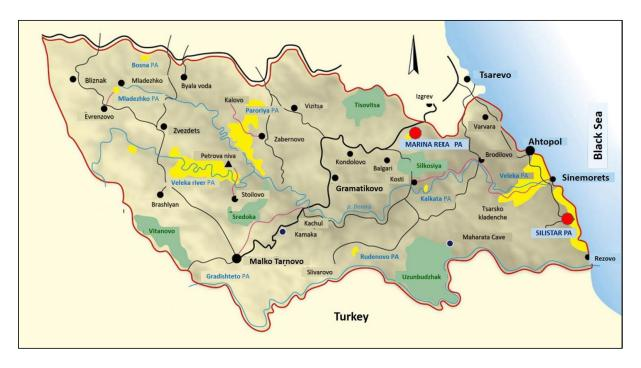


Fig. 1. Map of the study area in Strandzha Nature Park, SE Bulgaria.

The monitoring of higher plants followed the National biodiversity monitoring system, Environmental Executive Agency, Ministry of Environment and Water, Bulgaria (Gusev & Bancheva, 2016). The following parameters were be defined for each population: Location and floristic region; Sampling plot of the local population; GPS coordinates of the sampling plot of the local population with portable GPS receiver GARMIN 530; Different number of sampling sites will be defined depend on the size of the local population. Sampling sites will be approximately 20x20 m. When the total area of the studied habitat is small, then the size of the sampling sites will be smaller; In order to study the major part of the population and to receive reliable data, the sampling sites will be marked uniformly, at about 20 m intervals; Population density will be estimated as a number of individuals per m².

Inventory of the plants was carried out in 2021. The collected materials were identified at the Department of Botany and Biological education of Plovdiv University "Paisii Hilendarski" using a stereo magnifying glass and identification keys. Nomenclature was according to Delipavlov & Cheshmedjiev (2011).

Results and Discussion

Eight plant species in the area of Strandzha Nature Park were studied. Table

1 presents data on the geographical coordinates of the localities in which the plant species studied were found.

Amorpha fruticosa is an invasive species; Pancratium maritimum, Calluna vulgaris, Daphne pontica, Ilex colchica, Rhododendron ponticum, Mespilus germanica and Taxus baccata are species with conservation status (Table 2). Here is a brief description of each of the species.

Table 1. List of studied taxa and localities of their establishment.

Species	Locality (latitude/longitude and altitude)	Floristic region and year of sampling
Amorpha fruticosa L.	N 42°01`26.4``; E 028°00`35.1``/ 12 m	Black Sea coast (Southern), 2021
<i>Calluna vulgaris</i> L.	N 42°07`00.9``; E 027°45`57.5``/ 246 m	Strandzha, 2021
Daphne pontica L.	N 42°07`05.8``; E 027°45`59.5``/ 235 m	Strandzha, 2021
<i>Ilex colchica</i> Pojark.	N 42°06`43.4``; E 027°45`51.9``/ 180 m	Strandzha, 2021
<i>Mespilus germanica</i> L.	N 42°07`05.8``; E 027°45`59.5``/ 235 m	Strandzha, 2021
Pancratium maritimum L.	N 42°01`24.6``; E 028°00`36.9``/ 3 m N 42°01`22.0``; E 028°00`37.4``/ 3 m	Black Sea coast (Southern), 2021
Rhododendron ponticum L.	N 42°07`00.4``; E 027°45`57.5``/ 240 m N 42°06`50.9``; E 027°45`57.5``/ 240 m N 42°06`45.9``; E 027°51`23.1``/ 240 m N 42°06`45.9``; E 027°45`53.0``/ 240 m	Strandzha, 2021
<i>Taxus baccata</i> L.	N 42°06`43.4``; E 027°45`51.9``/ 185 m	Strandzha, 2021

Table 2. List of studied taxa and their conservation status. *Legend:* BDA (Biological Diversity Act), EN (Endangered), IUCN (IUCN Red List of Threatened Plants), VU (Vulnerable), RLBVP (Red List of Bulgarian vascular plants), LC (Least Concern), RB (Red Book of the Republic of Bulgaria), MPA (Medicinal Plants Act).

Species	Criteria for selection
Amorpha fruticosa	Invasive
Calluna vulgaris	BDA; RLBVP [VU]
Daphne pontica	BDA; RLBVP [EN]; RB [EN]
Ilex colchica	BDA; RLBVP [EN]; RB [EN]
Mespilus germanica	IUCN [LC]; RLBVP [LC]
Pancratium maritimum	BDA; RLBVP [EN]; RB [EN]
Rhododendron ponticum	BDA; RLBVP [VU]
Taxus baccata	BDA; IUCN [LC]; RLBVP [EN]; RB [EN]; MPA

Amorpha fruticosa L. (Fabaceae) (Fig. 2) *Global distribution:* The origin is from southeastern parts of North America (Petrova et al., 2013). It is naturalized in Europe and temperate parts of Asia. In Europe it was brought for the first time as an ornamental plant in England in 1724.

Distribution in Bulgaria: It is found throughout the country, from sea level to 1200 (1500) m asl. It was introduced in

culture in the early 19th century decorative and anti-erosion purposes. The first evidence of spontaneous distribution in natural habitats in the country was since 1898 (Petrova et al., 2013).

Morphology: Shrub up to 6m. Leaflets 5-12 pairs, 15-40 x 8-20 mm, ovate or elliptical, pubescent or subglabrous, glandularpunctate. Inflorescence 7-15 cm. Standart c. 6 mm, blue or purplish. Legume 7-9 mm, glandular-punctate (Tutin et al., 1980).

Population analysis: A population in an area of 500 m² was reported. The projective vegetation cover in the sample area is 95%, of which 90% are represented by the studied species, and 5% consist of the species *Cyonura erecta, Periploca graeca, Silene euxina, Melilotus alba, Salix* sp., *Fraxinus* sp. The invasive nature of the species requires control of the area of its population because it is located near the sandy strip along which *Pancratium maritimum* grows.

PancratiummaritimumL.(Amaryllidaceae) (Fig. 3)

Global distribution: Mediterranean region, Black Sea coast of Bulgaria, Turkey, Western Caucasus.

in *Morphology:* Bulb very large, deeply sunk, tapered to a long neck. Leaves up to

Sea coast.

50 cm x 20 mm, lorate, glaucous, appearing before anthesis. Scape stout compressed. Spathe 4-7 cm. Pedicels 5-10 mm, shorter than ovary. Hypanthial tube 60-80 mm, very slender. Perianth-segments 30-50 mm, linear-lanceolate, erecto-patent to patent. Corona c. 2/3 as long as perianth-segments; margin with 12 triangular teeth. Free part of filament about equaling anther. Flowering in mid-summer (Tutin et al., 1980).

Distribution in Bulgaria: Southern Black

Population analysis: A population in an area of 200 m² was reported, including four sites of reporting - A, B, C, and D (Fig. 4). The projective vegetation cover in the sample area is 20%, of which 10% are represented by the studied species, while 10% comprise the species Anchusa leptophylla, *Elymus* sp., Silene euxina, Eryngium maritimum, Galilea mucronata, Medicago marina, Periploca graeca. Threats: the locality is close to a camping site and a beach strip; the presence of competing plant species: Silene euxina, Eryngium maritimum, Medicago marina, Periploca graeca.



Fig. 2. General view of Amorpha fruticosa.



Fig. 3. General view of *Pancratium maritimum*

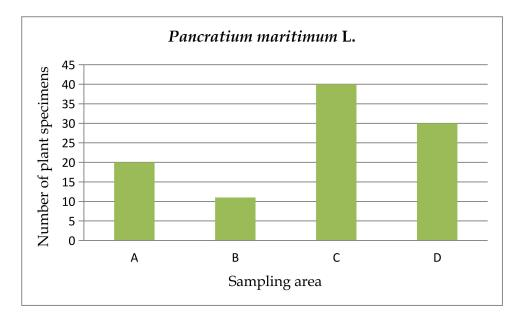


Fig. 4. Number of plant specimens in the sample areas.

Calluna vulgaris (L.) Hull (Ericaceae) (Fig. 5)

Global distribution: Mainly in Europe.

Distribution in Bulgaria: Strandzha Mountain.

Morphology: Subglabrous to densely grey-pubescent. Stems 15-80(-150) cm, erect, freely branched. Leaves 2,5-3,5 mm (including auricles), closely appressed, widely spaced on leading shoots but densely imbricate on lateral, non-flowering branches, oblong-lanceolate, concave on adaxial, keeled on abaxial surface, amplexicaul, proximally directed with auricles. Flowers shortly pedicellate, in narrow racemes which are sometimes grouped into panicles; bracteoles usually 6-8, crowded together beneath the flower, the upper 4 simulating sepals. Sepals 3-4 mm, oblong, pinkish-lilac; corolla lobed nearly to the base, its lobes like the sepals but smaller; anthers included (Tutin et al., 1972).

Population analysis. A population in an area of 10 m² was reported. The projective cover of the vegetation in the sample area is 90%; only single specimens of the species (5 semi-shrubs) have been registered. The tree species *Quercus polycarpa, Fagus orientalis,*

and *Sorbus aucuparia* predominate. Threats: growing species of the genus *Quercus polycarpa*; near a hiking trail.

Daphne pontica L. (Thymelaeaceae) (Fig. 6) Global distribution: Eastern Europe (Bulgaria, Turkey), Southwest Asia (along the Black Sea coast), Caucasus.

Distribution in Bulgaria: Strandzha Mountain; from 50 to 700 m asl. (Black Sea coast).

Morphology: Evergreen shrub with suberect branches; 50-100 cm or more, erect; leaves obovate, 2-2,5 times as long as wide; flowers in pairs on a common peduncle, arising from the axils of reduced, bract-like leaves at the base of the current year's growth; hypanthium 8-10 mm, slender; sepals pale yellow, almost as long as the hypanthium (Tutin et al., 1968).

Population analysis. A population of 10 m² was reported. The projective vegetation cover in the sample area is 50%, of which 40% are represented by the studied species, and 10% consist of the species *Quercus polycarpa, Fagus orientalis, Sorbus aucuparia, Crataegus monogina, Rubus* sp., *Pteridium aquilinum, Pyracantha coccinea.* Threats: near a hiking trail.



Fig. 5. General view of Calluna vulgaris.

Mespilus germanica L. (Rosaceae) (Fig. 7) *Global distribution:* It is found across Southern Europe where it is generally rare

Distribution in Bulgaria: Strandzha Mountain.

Morphology: Shrub to small tree up to 6 Leaves 5-12 cm, lanceolate m. or oblanceolate to obovate, pubescent, but sometimes glabrous above, entire or serrulate towards the apex. Flowers 3-4 cm in diameter. Sepals 10-16 mm, lineartriangular. Petals white. Fruit 2-3 cm, brown, pyriform to depressed-globose. Cultivated for the fruit, which after incipient decay becomes soft and edible (Tutin et al., 1968).

Population analysis: A population of 10 m² was reported. The projective cover of the vegetation in the sample area is 90%; a single specimen of the species is registered. The area is represented by *Quercus polycarpa*. Threats: near a hiking trail, mass development of *Quercus polycarpa*.

Rhododendron ponticum L. (Ericaceae) (Fig. 8)

Global distribution: Bulgaria, Georgia, Spain, Portugal, Lebanon

Distribution in Bulgaria: Strandzha Mts.



Fig. 6. General view of Daphne pontica.

Morphology: Erect, evergreen shrub 2-5(-8) m, with spreading branches. Leaves 8-25 cm, entire, coriaceous, dark shining green above, paler beneath, glabrous. Racemes with 8-15 flowers; pedicels 2-6 cm. Calyx 1-2 mm; lobes rounded. Corolla 40-60 mm, campanulate, violet-purple; tube somewhat shorter than lobes. Stamens 10. Ovary glabrous (Tutin et al., 1972).

Population analysis. A population in an area of 100 m² was reported, including 5 sites of reporting. The projective vegetation cover in the sample area is 90%, of which 80% are represented by the studied species, while 20% comprise the species *Quercus polycarpa, Fagus orientalis.* Threats: near a hiking trail.

Taxus baccata L. (Taxaceae) (Fig. 9)

Global distribution: In almost all Europe and in the mountains of the Mediterranean region, Southwest and Central Asia (Caucasus, Asia Minor) and North Africa.

Distribution in Bulgaria: Western and Central Stara Planina, Vitosha, Slavyanka, Pirin, Rila, Rhodopes and Strandzha Mts.

Morphology: Shrub or tree up to 20 m, with a wide, pyramidal crown. Leaves 10-30 mm, the margins recurved, dark, glossy green

above, with 2 pale green stomatal bands beneath. Seeds 6-7 mm. (Tutin et al., 1964).

Population analysis: A population of 10 m² was reported. The projective cover of the vegetation in the sample area is 80%; a single specimen of the species, about 500 years old, is registered. Among the tree species, *Fagus orientalis* predominates, and in herbaceous - *Asplenium scolopendrium* Threats: near a hiking trail.

Ilex colchica Pojark. (Aquifoliaceae) (Fig. 10)

Global distribution: Balkan Peninsula, Southwest Asia and the Caucasus.



Fig. 7. General view of Mespilus germanica.



Fig. 9. General view of Taxus baccata.

Distribution in Bulgaria: Strandzha Mts. *Morphology:* Shrub 1-3 m, glabrous except for puberulent young shoots and inflorescences; bark pale grey. Leaves oblong, c. 2,5 times as long as wide, all spinose-serrate and only slightly undulate, turning black on drying; petiole with a narrower and deeper groove (Tutin et al., 1968).

Population analysis A population of 10 m² was reported. The projective cover of the vegetation in the sample area is 60%; two specimens of the species have been registered. Among the tree species, *Fagus orientalis* and *Laurocerasus officinalis* predominate. Threats: near a hiking trail.



Fig. 8. General view of Rhododendron ponticum



Fig. 10. General view of Ilex colchica.

Monitoring of Vascular Plant Species from the Southeastern Part of Strandzha Nature Park, Bulgaria

Conclusions

The study presents data on monitoring of the species Amorpha fruticosa, Pancratium maritimum, Calluna vulgaris, Daphne pontica, Ilex colchica, Rhododendron ponticum, Mespilus germanica, and Taxus baccata in the two protected areas of Strandzha Nature Park -Marina River and Silistar. Relatively stable populations of the species Pancratium maritimum and Rhododendron ponticum have been found, while Calluna vulgaris, Mespilus germanica, Ilex colchica, and Taxus baccata are represented by a limited number of single specimens. For the species, it is necessary to take measures for their protection, since they are located in close proximity to tourist trails, and in some cases, their area is taken over by the young oak vegetation growing. In order to preserve the population of Pancratium maritimum, it is needed to control the population of the invasive species Amorpha fruticosa because it is located in the immediate vicinity. In our view, it is recommended urbanization along the sandy strip in this coastal zone to be limited.

Acknowledgements

The study was funded by project "BSB ECO MONITORING - 884" Joint Monitoring Environmental Protection in BSB for countries (2020-2022). Joint Operational Program for Cross-Border Cooperation under European Neighborhood the Instrument "Black Sea Basin 2014-2020", funded by the European Neighborhood Instrument. Its contents are the sole responsibility of the authors and do not necessarily reflect the views of the European Union.

References

- Biological Diversity Act. (2002). Promulgated, *State Gazette*, 77, 09.08.2002. (In Bulgarian).
- Gusev, Ch. & Bancheva, S. (2016). National biodiversity monitoring system, Environmental Executive Agency,

Ministry of Environment and Water, Bulgaria. Retrieved from eea.government.bg. (In Bulgarian)

- Delipavlov, D. & Cheshmedzhiev, I. (Eds.). (2011). *Key to the plants in Bulgaria.* Plovdiv, Bulgaria: Academic Press Agricultural University. (In Bulgarian).
- IUCN. (2021). *The IUCN Red List of Threatened Species*. Version 2021-3. Retrieved from iucnredlist.org.
- Medicinal Plants Act. 2000. Promulgated. -State Gazette, 29, 07.04.2000. (In Bulgarian).
- Peev, D. (Eds). 2015. *Red Data Book of the Republic of Bulgaria. Vol. 1. Plants and Fungi*. Sofia, Bulgaria: BAS & MoEW.
- Petrova, A. & Vladimirov, V. (Eds). (2009). Red List of Bulgarian vascular plants. *Phytologia Balcanica, 15*(1), 63-94.
- Petrova, A., Vladimirov, V., Georgiev, V. (2013). *Invasive alien species of vascular plants in Bulgaria*. Sofia (Bulgaria): Institute of Biodiversity and Ecosystem Research, Bulgarian Academy of Sciences. IBER – BAS, Sofia. 320 p. ISBN 978-954-9746-30-3. (In Bulgarian).
- Tutin, T.G., Burges, N.A., Chater, A.O., Edmondson, J.R., Heywood, V.H., Moore, D.M., Valentine, D.H., Walters, S.M. & Webb, D.A. (Eds.). (1964). *Flora Europaea. Vol. 1: Psilotaceae to Platanaceae.* Cambridge (UK). Cambridge University Press.
- Tutin, T.G., Heywood, V.H., Burges, N.A., Moore, D.M., Valentine, D.H., Walters, S.M. & Webb, D.A. (Eds.). (1968). *Flora Europaea. Vol. 2: Rosaceae* to Umbelliferae. Cambridge (UK). Cambridge University Press.
- Tutin, T.G., Heywood, V.H., Burges, N.A., Moore, D.M., Valentine, D.H., Walters, S.M. & Webb, D.A. (Eds.). (1972). Flora Europaea. Vol. 3: Diapensiaceae to Myoporaceae Cambridge (UK). Cambridge University Press.
- Tutin, T.G., Heywood, V.H., Burges, N.A., Moore, D.M., Valentine, D.H.,

Walters, S.M. & Webb, D.A. (Eds.). (1980). F*lora Europaea. Vol. 5: Alismataceae to Orchidaceae (Monocotyledones).* Cambridge (UK). Cambridge University Press.

- Zahariev, D. (2016). Biodiversity of relict vascular plants in Bulgaria. *International Journal of Research Studies in Biosciences, 4*(1), 38-51.
- Zahariev, D. (2014). *Invasive plant species along the major rivers in Strandzha Natural Park*, Seminar of Ecology – 2014, Proceedings, Union of scientist in Bulgaria, IBER–BAS, 148–158.

Received: 02.07.2022 Accepted: 25.07.2022

ECOLOGIA BALKANICA

2022, Special Edition 5

pp. 17-23

New Records of Terrestrial Gastropods (Gastropoda, Mollusca) from Strandzha Mts. (Bulgaria) and its Adjacent Coastal Area

Dilian Georgiev^{*1®}, Ivaylo Dedov^{2®}

¹University of Plovdiv, Faculty of Biology, Department of Ecology and Environmental Conservation, 24 Tzar Assen Str., BG-4000 Plovdiv, BULGARIA ²Institute of Biodiversity and Ecosystem Research, Bulgarian Academy of Sciences, 2 Gagarin Street, 1113 Sofia, BULGARIA ^{*}Corresponding author: diliangeorgiev@gmail.com

Abstract. We present a list with 131 terrestrial gastropod species considered to occur in the area with 18 species being new records. The new records are: *Carychium tridentatum* (Ellobiidae), *Vertigo antivertigo, V. pusilla* (Vertiginidae), *Vallonia costata, V. enniensis* (Valloniidae), *Cecilioides acicula* (Ferussaciidae), *Discus rotundatus* (Discidae), *Aegopinella* cf. *pura* (Gastrodontidae), *Oxychilus translucidus* (Oxychilidae), *Vitrea neglecta, V. vereae* (Pristilomatidae), *Deroceras* cf. *panormitanum, D.* cf. *reticulatum* (Agriolimacidae), *Tandonia budapestensis, T.* cf. *serbica* (Milacidae), *Fruticicola fruticum* (Bradybaenidae), and *Euomphalia strigella* (Hygromiidae). One species, *Paralaoma servilis* (Punctidae) is a new record for Bulgaria.

Key words: mollusks, distribution, species, diversity, Balkan Peninsula.

Introduction

Strandzha is a mountain in southeastern Bulgaria and the European part of Turkey. The highest point on Bulgarian territory is Golyamo Gradishte. The climate of the area is considerably influenced by the Black Sea and is predominantly humid continental in the mountains and humid subtropical at the coast. The biggest river in the area is Veleka (147 km), as well as the border river Rezovska (112 km) (Nature Park Strandzha, 2022).

The Strandzha Mountains have a rich and diverse flora and fauna, unique within Europe. One of the reasons for the high species richness (including terrestrial gastropods) is the area's location at a biogeographical crossroad between the

Ecologia Balkanica https://ecologia-balkanica.com European and Asian continents (Damyanov & Liharev 1975). Land-ice never reached Strandzha during the ice-ages of the Pleistocene and the Holocene. This lack of glaciations helped create the circumstances in which flora characteristic for the Tertiary period on the European continent has been preserved in Strandzha (Kamburov, 2006).

The species list was constructed on the basis of a review of all the literature available, with an accent on the recent papers and synopses of Damyanov & Liharev (1975); Dedov & Subai (2012) and Irikov & Mollov (2015).

Material and Methods

The new collecting activities were perform in 17 localities presented in Table 1.

Union of Scientists in Bulgaria – Plovdiv University of Plovdiv Publishing House New Records of Terrestrial Gastropods (Gastropoda, Mollusca) from Strandzha Mts. (Bulgaria)...

The species were hand-collected or by a standard soil-sampling procedure (Damyanov & Liharev 1975).

text:

Abbreviations and symbols used in the

? – species found only as empty shells at the Black Sea coast or rivers' bank;

* and in bold - new record for the study area

** and in bold - new record for Bulgaria

Table 1. The localities in the Strandzha Mts. and adjacent coastal areas where the new materials were collected.

No.	Coordinates	Date	Locality	leg.
1.	N42 25 06.5 E27 41 31.0	18.09.2007	north of Sozopol town, scrubs and grasses along the hills at the coast, at the sea level	D. Georgiev
2.	N42 24 30.8 E27 40 11.3	18.09.2007	deposits of a small river at Dyuni Resort, at the sea level	D. Georgiev
3.	N42 03 34.0 E27 46 35.2	08.09.2008	Strandzha Mts, Kosti village, deposits of Veleka River, 24 m a.s.l.	D. Georgiev
4.	N42 10 32.6 E27 50 22.9	02.06.2016	Tsarevo town, mixed broad leaf forest dominated by <i>Fraxinus</i> sp., 18 m a.s.l.	D. Georgiev
5.	N42 07 22.3 E27 47 05.5	03.06.2016	Izgrev village, <i>Quercus</i> sp. forest west of the village, in leaf detritus, 224 m a.s.l.	D. Georgiev
6.	coordinates not known	23-29.05.1993	Strandzha Mts., Sinemorets village	P. Mitov
7.	coordinates not known	26.04.1998	near the road between the villages of Gramatikovo and Mladezhko	N. Kodzhabashev
8.	UTM: NG45	08.05.2008	floating debris 6 km N of Malko Tarnovo	I. Dedov, P. Subai
9.	N42 10 20.2 E27 51 08.3	01.10.2015	Tsarevo town, park near the sea-shore, deciduous forest	I. Dedov, U. Schneppat, R. Cornu, I. Stoyanov
10.	N42 03 57.0 E27 58 19.0	01.10.2015	mouth of the river Veleka, near the fresh water, meadows, sparse deciduous forest	I. Dedov, U. Schneppat, R. Cornu, I. Stoyanov
11.	N41 59 00.6 E28 01 41.6	02.10.2015	Rezovo village, meadow with single trees	I. Dedov, U. Schneppat, R. Cornu, I. Stoyanov
12.	N41 58 58.3 E28 01 28.8	02.10.2015	Rezovo village, meadow	I. Dedov, U. Schneppat, R. Cornu, I. Stoyanov
13.	N42 01 22.2 E27 59 56.0	02.10.2015	protected area Silistar, near the river, deciduous forest, soil sample	I. Dedov, U. Schneppat, R. Cornu, I. Stoyanov
14.	N42 25 17.8 E27 41 38.6	30.10.2015	Sozopol town, near the sea, meadows with single trees and bushes	I. Dedov, U. Schneppat, R. Cornu, I. Stoyanov
15.	N42 18 18.1 E27 43 33.3	31.10.2015	near Ropotamo river, deciduous forest, <i>Ulmus, Salix,</i> under logs	I. Dedov, U. Schneppat, R. Cornu, I. Stoyanov
16.	N41 58 44.3 E27 31 23.5	03.11.2015	Malko Tarnovo town, in the town, open grassy terrains near the road	I. Dedov, U. Schneppat, R. Cornu, I. Stoyanov
17.	N42 09 24.4 E27 51 23.4	09.07.2022	Deposits of Nestinarska River, near Tsarevo town	D. Georgiev

Species list (localities numbers correspond with those in Table 1.)

Pomatiidae *Pomatias elegans* (O.F. Müller, 1774) Pomatias rivularis (Eichwald, 1829)

Aciculidae *Platyla polita* (Hartmann, 1840) *Platyla similis* (Reinchardt, 1880) *Platyla orthostoma* (Jackiewicz, 1979) Ellobiidae *Carychium minimum* Müller, 1774 **Carychium tridentatum* (Risso, 1826): 3, 17

Pyramidulidae *Pyramidula cephalonica* (Westerlund, 1898)

Vertiginidae Vertigo angustior (Jeffreys, 1830) *Vertigo antivertigo (Draparnaud, 1801): 10

*Vertigo pusilla Müller, 1774: 8, 13

Vertigo pygmaea (Draparnaud, 1801) *Truncatellina claustralis* (Gredler, 1856) *Truncatellina costulata* (Nilsson, 1822) *Truncatellina cylindrica* (Ferussac, 1821)

Lauriidae *Lauria cylindracea* (Da Costa, 1778) *Leiostyla schweigeri* Götting, 1963

Agardhiellidae Agardhiella parreyssii (Pfeiffer, 1848)

Orculidae *Orcula zilchi* Urbański, 1960 *Orculella ignorata* Hausdorf, 1996 *Sphyradium doliolum* (Bruguiere, 1792)

Valloniidae *Acanthinula aculeata* (Müller, 1774) ***Vallonia costata (Müller, 1774): 4, 8, 17 *Vallonia enniensis (Gredler 1856): 10** *Vallonia pulchella* (O. F. Müller, 1774)

microtragus

Enidae *Chondrula*

1839)
Chondrula tricuspidata (Küster, 1841)
Chondrula tridens (Müller, 1774)
? Chondrus tournefortianus (Férussac, 1821)
Ena montana (Draparnaud, 1801)
? Ena nogeli (Roth, 1850)
Eubrephulus bicallosus (L. Pfeiffer, 1847)
Mastus carneolus (Mousson, 1863)

Mastus etuberculatus (Frauenfeld, 1867) ? Mastus ponticus (Retowski, 1887) Mastus rossmaessleri (L. Pfeiffer, 1846) Merdigera obscura (O. F. Müller 1774) Multidentula ovularis (Olivier, 1801) Pseudochondrula seductilis (Rossmässler, 1846) Zebrina detrita (O. F. Müller, 1774) Zebrina kindermanni (L. Pfeiffer, 1850) Zebrina varnensis (Pfeiffer, 1847): This species thrives at the North Black Sea coast, and is rare and with not so numerous populations at the south. We found it in low numbers at Nesebar (not in the study area) and Sozopol towns. Cochlicopidae Cochlicopa lubrica (O. F. Müller, 1774) Cochlicopa lubricella (Rossmassler, 1835)

Clausiliidae

Alinda biplicata orientalis Nordsieck, 2008 Bulgarica denticulata thessalonica (Rossmässler, 1839) *Bulgarica varnensis* (Pfeiffer, 1848) Cochlodina laminata (Montagu, 1803) Dobatia goettingi (Brandt, 1961) ? Elia huebneri (Pfeiffer, 1848) Euxina circumdata (Pfeiffer, 1848) Euxina persica (Boettger, 1879) Euxina promta (Schmidt, 1868) Galeata schwerzenbachi (Pfeiffer 1848) Laciniaria plicata (Draparnaud, 1801) Mentissella rebeli (Sturany, 1897) Serrulina serrulata (Pfeiffer, 1847)

Succineidae Succinea oblonga Draparnaud, 1801 Oxyloma elegans (Rissso, 1826)

Ferussaciidae

**Cecilioides acicula* (Müller, 1774): 17 *Cecilioides janii* (De Betta & Martinati, 1855)

Punctidae

**Paralaoma servilis (Shuttleworth, 1852): 17 (Fig. 1) (widely distributed

(Rossmässler,

New Records of Terrestrial Gastropods (Gastropoda, Mollusca) from Strandzha Mts. (Bulgaria)...

species in the Mediterranean, found in many localities close to Bulgaria (Welter-Schultes, 2012)) *Punctum pygmaeum* (Draparnaud, 1801)

Discidae

*Discus rotundatus (Müller, 1774): 3, 16

Arionidae Arion subfuscus (Draparnaud, 1805)

Euconulidae Euconulus fulvus (Müller, 1774)

Vitrinidae

Oligolimax annularis (S. Studer, 1820) *Vitrina pellucida* (Müller, 1774)

Gastrodontidae Aegopinella minor (Stabile, 1864) *Aegopinella cf. pura (Alder 1830): 8 Zonitoides nitidus (O. F. Müller, 1774)

Oxychilidae

Carpathica bielawskii A. Riedel, 1963 Carpathica stussineri (A. J. Wagner, 1895) Daudebardia brevipes (Draparnaud, 1805) Daudebardia rufa (Draparnaud, 1805) Libania wiktori (Riedel, 1967): According Irikov & Mollov (2015) this species occurs only in Western Rhodopes and its finding in Strandzha Mts is doubtful. The report for the area of Ropotamo River by Körnig (1983) could due to mixed labels of materials from Western Rhodopes (?). Mediterranea depressa (Sterki, 1880)

Mediterranea hydatina (Rossmässler, 1838) Mediterranea inopinata (Uličný, 1887) Morlina glabra (Rossmässler, 1835) Morlina urbanskii (Riedel, 1963) Oxychilus deilus (Bourguignat, 1857) Oxychilus investigatus Riedel, 1993 Oxychilus moussoni (Kobelt, 1878) *Oxychilus translucidus (Mortillet, 1853): 2

Pristilomatidae

Vitrea contracta (Westerlund, 1871) Vitrea diaphana (Studer, 1829) *Vitrea neglecta Damjanov et Pinter, 1969: 5 Vitrea pygmaea (O. Boettger, 1880) Vitrea riedeli Damjanov & Pinter, 1969 *Vitrea vereae Irikov, Georgiev & Riedel, 2004: 3, 4

Limacidae Ambigolimax nyctelius (Bourguignat, 1861) Limax cinereoniger Wolf, 1803 Limax graecus (Simroth, 1889) Limax maximus Linnaeus, 1758 Limacus flavus Linnaeus, 1758 Limacus maculatus (Kaleniczenko, 1851)

Agriolimacidae

Deroceras agreste (Linnaeus, 1758) *Deroceras cf. panormitanum (Lessona & Pollonera 1882): 15 *Deroceras cf. reticulatum (Müller, 1774): 12 Deroceras sturanyi (Simroth, 1894) Deroceras thersites (Simroth, 1886) Deroceras turcicum (Simroth, 1894) Krynickillus urbanskii (Wiktor, 1971)

Milacidae

Milax parvulus Wiktor, 1968 **Tandonia budapestensis* (Hazay, 1880): 1, 9, 11, 14 *Tandonia cristata* (Kaleniczenko, 1851) *Tandonia kusceri* (H. Wagner, 1931) **Tandonia* cf. *serbica* (H. Wagner, 1931): 14

Bradybaenidae **Fruticicola fruticum* (Müller, 1774): 7

Helicodontidae *Lindholmiola girva* (Fivaldsky, 1835)

Hygromiidae *Cernuella cisalpina* (Rossmässler, 1837) *Cernuella virgata* (Da Costa, 1778) **Euomphalia strigella* (Draparnaud, 1801): 6 (according Damyanov & Liharev, 1975 this species is occurring all over the territory of Bulgaria) Helicopsis striata (Müller, 1774) Monacha carascaloides (Boutguignat, 1855) Monacha cartusiana (Muller, 1774) Monacha claustralis (Menke, 1828) Monacha ocellata (Roth, 1839) Monacha ovularis (Bourguignat, 1855)/pilosa Pintér & Pintér, 1970 complex Monacha solidior (Mousson, 1873) Monacha venusta Pintér, 1968 Perforatella incarnata (O. F. Müller, 1774) Trichia erjaveci (Brusina, 1870) Xerolenta obvia (Menke, 1828) ? Xerolenta pappi (Schütt, 1962) Xerolenta spiruloides (Wagner A., 1916) Xeropicta derbentina (Krinicki, 1833) Xeropicta krynickii (Krinicki, 1833)

Geomitridae *Cochlicella acuta* (Müller, 1774)

Helicidae *Caucasotachea vindobonensis* (Férussac, 1821) *Eobania vermiculata* (Müller, 1774) *Helix figulina* Rossmässler, 1839 *Helix lucorum* Linnaeus, 1758 *Helix pomacella* Mousson, 1854

Till now a total of 112 species of snails were known from Strandzha Mts, and additional 5 species were found only as empty shells at the Black Sea coast or rivers' bank in the region. After present study another 18 species were added to the list, and a total of 131 species are now known from the area (one of them a new record for Bulgaria). We were very careful about exclusions of species from the given list, knowing that it is very hard to prove that a species do not occur in a particular area.

The specific position of Strandzha Mountains at the bio-geographical crossroad between the European and Asian continents, lack of glaciation during the ice-age (Damyanov and Liharev 1975, Kamburov 2006), as well as the geographic proximity with the southern Black sea seashores formed rich and unique gastropods' fauna in the region (some in situ photos of species from Strandzha Mountains could be seen on Fig. 2). One of the species-rich family in the region Enidae (17 species in our list) penetrate in Europe from Asia in Pliocene, when the Balkan peninsula been steppingstone connected both has continents (Damyanov and Liharev 1975). Some species from other well present in the region families (Clausiliidae, Oxychilidae) were formed in wet forests around Black sea The during the Neogene. Strandzha Mountains has primary importance for the terrestrial gastropods diversity of Bulgaria. Totally thirty-one species from our check-list could be classified as related with the Pontic region. In this number are included four species with doubtful occurrence in Bulgarian part of Strandzha Mountains (Ch. E. nogeli, tournefortianus, E. huebneri, М. ponticus). Some of the species have much wider distribution around the sea and adjacent areas, both in Bulgarian and other countries in Black sea region (Mult. ovularis, M. solidior, M. urbanskii, O. deilus, O. moussoni, X. krynickii, X. spiruloides, Z. kindermanni, Z. varnensis). Other species with much wider distribution in the Pontic region, in Bulgaria could be find mainly (E. bicallosus, E. circumdata, G. schwerzenbachi, K. urbanskii, L. maculatus, M. rebeli, V. riedeli) or only (D. goettingi, E. persica, E. promta, M. ocellata, L. schweigeri, O. zilchi, S. serrulata) in Strandzha Mountains. Finally four species are endemic for the mountain: C. bielawskii, Mon. ovularis, M. venusta, P. orthostoma.




Fig. 1. Shell of *Paralaoma servilis* collected in the deposits of Nestinarska River near Tsarevo on 09.07.2022, a new record for Bulgaria.

New Records of Terrestrial Gastropods (Gastropoda, Mollusca) from Strandzha Mts. (Bulgaria)...




Fig. 2. Terrestrial gastropods species from Strandzha Mountains, Bulgaria. A. *Krynickillus urbanskii*, Rezovo village; B. *Euxina persica* – terratological form, Beglik Tash; C. *Vitrea riedeli*, Rezovo; D. *Lauria cylindracea*, Malko Turnovo; E. *Limacus maculatus* in a resting possition, Beglik Tash.

Acknowledgments. Part of the trips of D. Georgiev were financed by project "BSB ECO MONITORING - 884" Joint Monitoring for Environmental Protection in BSB countries (2020-2022). The contents of this short note are the sole responsibility of the authors and do not necessarily reflect the views of the European Union. We thank Prof. Plamen Mitov, Dr. Nikolay Kodzhabashev, Ulrich Schneppat, Regula Cornu, and Ivaylo Stoyanov for the collected specimens.

References

- Damyanov, S. & Liharev, I. (1975). *Gastropoda terrestria*. Fauna Bulgarica, 4, Marin Drinov Publishing House, Sofia. (In Bulgarian).
- Dedov, I. & Subai, P. (2012). Five new records of terrestrial gastropods (Mollusca: Gastropoda) for Bulgarian fauna. *Acta zoologica bulgarica*, 20, 103-106.
- Irikov, A. & Mollov, I. (2015). Terrestrial gastropods (Mollusca, Gastropoda) of Strandzha Mountain and the Black Sea coast (Bulgaria and Turkey). *Historia naturalis bulgarica*, 21, 13-48.
- Kamburov, I. (2006). *The Nature of "Strandja" Park.* Directorate of 'Strandja' Nature Park.
- Körnig, G. (1983). Beitrag zur Ökologie und Zoogeographie bulgarischer Landgastropoden. *Malakologische Abhandlungen Staatliches Museum für Tierkunde in Dresden*, 9(5), 31-52.
- Nature Park Strandzha. (2022). Official Website. Retrieved from strandja.bg.
- Welter-Schultes, F. (2012). European Nonmarine Molluscs, a Guide for Species Identification. Planet Poster Editions, Göttingen.

Received: 02.07.2022 Accepted: 03.08.2022

ECOLOGIA BALKANICA

2022, Special Edition 5

pp. 25-32

The Psocoptera of Strandzha Mts and its Adjacent Black Sea Coast: Published Data and New Records

Dilian G. Georgiev^{*©}

University of Plovdiv, Faculty of Biology, Department of Ecology and Environmental Conservation, 24 Tzar Assen Str., BG-4000 Plovdiv, BULGARIA *Corresponding author: diliangeorgiev@gmail.com

Abstract. After this study a total of 33 species of psocids are known to occur in Strandzha Mts and its adjacent Black Sea coastal area. The paper reports of 25 species as already published for the area with eight new species records. All psocids were found in or at the edge of forests or scrubs with scattered trees, dominated mainly by *Quercus* or *Pinus* species.

Key words: Psocoptera, Black Sea Coast, Strandzha Mts, distribution.

Introduction

A total of 25 species were known to occur in Strandzha Mts and its adjacent Black Sea coastal areas. The first record of Psocoptera in this area the description was of Trimerocaecilius popovi Meinander, 1978, a species named after the outstanding Bulgarian entomologist Associate Professor Dr Alexi Popov who collected the material (Meinander, 1978). Later Georgiev (2017) added 12 species for the region, and Georgiev & Todorov (2018) 12 more. Georgiev & Todorov (2017) added a new locality of Ectopsocus briggsi McLachlan, 1899 near Tsarevo town. The aim of this study is to provide a synopsis of all published data and to add some new species records for Strandzha Mts and its adjacent Black Sea coastal areas in Bulgaria.

Material and Methods

A literature synopsis was made including all published data for the Psocoptera of Strandzha Mts and its adjacent Ecologia Balkanica https://ecologia-balkanica.com Black Sea coastal area (all included in the Results chapter). New collections were also carried out during 2021-2022 mainly by two methods: sieving with 1 mm mesh width sieve of detritus or crushed tree bark particles above white plastic container and by beating the vegetation above white plastic container. Specimens were then stored in 96% ethanol and after processing, deposited in the collection of the author. Species identifications followed Lienhard (1998).

Results

In this study eight newly recorded species for the area were found. Now the list of Psocoptera of Strandzha Mts and its adjacent coastal area consists of 33 species as follows:

Trogiidae

Cerobasis guestfalica (Kolbe, 1880)

Published records: Georgiev (2017): "24.8.2017, Sinemorets village, yard of a

Union of Scientists in Bulgaria – Plovdiv University of Plovdiv Publishing House

house, branches of Cupressus sp., N42 03 41.1 E27 58 42.4, N42 03 36.4 E27 58 24.5, 30 m a. s. l., $1 \stackrel{\circ}{\downarrow}$, coll. by beating the vegetation; 25.8.2017, at the estuary of Veleka River, scattered trees and shrubs, branches of Ulmus minor, N42 03 53.5 E27 58 18.0, at the sea level, $1 \stackrel{\circ}{\downarrow}$, coll. by beating the vegetation; 26.8.2017, Rezovo village, yard of a house, branches of Cupressus sp., N41 59 05.6 E28 01 48.9, 41 m a. s. l., 2 ♀, coll. by beating the vegetation; 27.8.2017, at the vicinities of Sinemorets village, near Butamyata Beach, Quercus sp. forest, on the bark of living Quercus sp., N42 03 30.1 E27 58 49.7, 27 m a. s. l., 1 3, coll. by hand."; Georgiev & Todorov (2018): "24.06.2018, 2 ♀, South Black Sea Coast, Tsarevo town, near Popski Beach, ruderal vegetation, from branches of Cupressus sp., N42 10 28.0 E27 50 38.4, 23 m a. s. l., collected by beating the vegetation, D. Georgiev leg."

New records: 11.6.2021, Strandzha Mts, the entrance of Izvora Cave, near at Mladezhko village, Fagus orientalis and Carpinus spp. forest, N42 09 03.7 E27 21 26.6, 219 m a. s. l., $1 \stackrel{\circ}{\downarrow}$, from dry branches with leaves of *Hedera helix*, collected by beating the vegetation; 03.06.2022, Strandzha Mts, S of Sredets town, Quercus sp. and Pinus nigra forest, N42 18 19.0 E27 09 17.3, 144 m a. s. l., 3 \bigcirc , from dry branches with leaves of *P*. *nigra*, collected by beating the vegetation; 06.07.2022, Strandzha Mts, S of Nestinarka, Tsarevo town, P. nigra forest, N42 09 11.4 E27 51 59.6, 33 m a. s. l., 1 ♀, from *P. nigra*, collected by beating the vegetation; 07.07.2022, Strandzha Mts, near Ahtopol town, P. nigra forest, N42 05 40.5 E27 56 39.5, 30 m a. s. l., $1 \stackrel{\circ}{\downarrow}$, from dry branches with leaves of *P. nigra*, collected by beating the vegetation.

Lepinotus reticulatus Enderlein, 1905

Published records: Georgiev & Todorov (2018): "18.6.2017, 2 \bigcirc nymphs, South Black Sea Coast, near Sozopol town, *Pinus sylvestris* plantation, in detritus of *P. sylvestris*, N42 24 31.3 E27 41 47.9, 35 m a. s.

l., collected by sieving, D. Georgiev leg.; 25.6.2017, 1 \bigcirc , South Black Sea Coast, near Tsarevo town, mixed forest plantation dominated by *Quercus rubra* and *Pinus* spp., under bark of live *Pinus pinaster*, collected by sieving, D. Georgiev leg."

New records: 06.07.2022, Strandzha Mts, S of Nestinarka, Tsarevo town, *P. nigra* forest, N42 09 11.4 E27 51 59.6, 33 m a. s. l., 1 \bigcirc , from bark of *P. nigra*, collected by sieving; 07.07.2022, Strandzha Mts, near Ahtopol town, *P. nigra* forest, N42 05 40.5 E27 56 39.5, 30 m a. s. l., 1 \bigcirc , from dry branches *P. nigra* on the ground, collected by beating.

Liposcelididae

Liposcelis decolor (Pearman, 1925)

Published records: Georgiev & Todorov (2018): "27.8.2017, 1 \bigcirc , South Black Sea Coast, near Sinemorets vill., *Quercus* sp. forest, in dead trunk of *Quercus* sp., N42 03 30.1 E27 58 49.7, 27 m a. s. l., collected by sieving, D. Georgiev leg.; 23.6.2018, 1 \bigcirc , South Black Sea Coast, Tsarevo town, found living among dead insects in a lamp, N42 10 11.0 E27 50 21.6, 51 m a. s. l., collected by brush, D. Georgiev leg."

New records: 06.07.2022, Strandzha Mts, S of Nestinarka, Tsarevo town, *P. nigra* forest, N42 09 11.4 E27 51 59.6, 33 m a. s. l., 1 \bigcirc , from bark of *P. nigra*, collected by sieving; 07.07.2022, Strandzha Mts, near Ahtopol town, *P. nigra* forest, N42 05 40.5 E27 56 39.5, 30 m a. s. l., 2 \bigcirc , from a dry trunk of *P. nigra*, collected by sieving; 09.07.2022, Strandzha Mts, banks of Nestinarska River, *Fraxinus* sp. and *Salix* sp. forest, N42 09 24.4 E27 51 23.4, 10 m a. s. l., \bigcirc , from bark of a dry trunk, collected by sieving.

Liposcelis pearmani Lienhard, 1990

Published records: Georgiev & Todorov (2018): 18.6.2017, 1 \bigcirc nymph, South Black Sea Coast, near Sozopol town, *Pinus* sylvestris plantation, in detritus of *P.* sylvestris, N42 24 31.3 E27 41 47.9, 35 m a. s. 1., collected by sieving, D. Georgiev leg. *New records:* 03.06.2022, Strandzha Mts, S of Sredets town, *Quercus* sp. and *Pinus nigra* forest, N42 18 19.0 E27 09 17.3, 144 m a. s. 1., 3 \bigcirc , from dry branches with leaves of *P. nigra*, collected by beating the vegetation.

Caeciliusidae

Valenzuela flavidus (Stephens, 1836)

Published records: Georgiev & Todorov (2018): "25.6.2017, 1 \bigcirc , South Black Sea Coast, near Tsarevo town, mixed forest plantation dominated by *Quercus rubra* and *Pinus* spp., N42 10 21.8 E27 50 27.4, 52 m a. s. l., collected by beating the vegetation, D. Georgiev leg.; 25.8.2017, 1 \bigcirc , South Black Sea Coast, at the estuary of Veleka River, grass and shrubs, from branches of *Ulmus minor*, N42 03 53.5 E27 58 18.0, 4 m a. s. l., collected by beating the vegetation, and 26.8.2017, 2 \bigcirc , same area, *Fraxinus* sp. forest, found dead in a paddle, D. Georgiev leg."

Valenzuela burmeisteri (Brauer, 1876)

Published records: Georgiev & Todorov (2018): "26.6.2017, 2 \bigcirc , South Black Sea Coast, Tsarevo town, yard of the base of Plovdiv University, park vegetation – various grass, shrubs and trees, from branches of *Cupressus* sp., N42 10 11.0 E27 50 21.6, 51 m a. s. l., collected by sweep netting, D. Georgiev leg.; 26.6.2017, 2 \triangleleft , South Black Sea Coast, Tsarevo town, near Popski Beach, ruderal vegetation, from branches of *Cupressus* sp., N42 10 28.0 E27 50 38.4, 23 m a. s. l., collected by sweep netting, D. Georgiev leg.; 24.06.2018, 1 \bigcirc , same locality and habitat, D. Georgiev leg."

Valenzuela piceus (Kolbe, 1882)

Published records: Georgiev & Todorov (2018): "26.6.2017, 1 ♂, South Black Sea Coast, yard of the base of Plovdiv University, park vegetation – various grass, shrubs and trees, from branches of *Cupressus* sp., N42 10 11.0 E27 50 21.6, 51 m a. s. l., collected by sweep netting, D. Georgiev leg."

Stenopsocidae

Graphopsocus cruciatus (Linnaeus, 1768)

Published records: Georgiev & Todorov (2018): 27.6.2017, 1 \bigcirc , South Black Sea Coast, near Lisovo Dere River, *Fraxinus* sp. forest, from branches of *Fraxinus* sp., N42 09 16.0 E27 50 56.1, 13 m a. s. l., collected by sweep netting, D. Georgiev leg.; 24.8.2017, 1 \bigcirc , South Black Sea Coast, near Sinemorets vill., broadleaf forest, from branches of *Quercus* sp., N42 03 11.1 E27 59 04.1, at the sea level, collected by beating the vegetation, D. Georgiev leg.

Stenopsocus immaculatus (Stephens, 1836)

Published records: Georgiev (2017): "27.8.2017, near the estuary of Veleka River, *Fraxinus* sp. forest, found in a paddle on a dirt road, N42 03 48.5 E27 58 11.0, 4 m a. s. l., $1 \bigcirc$."

Ectopsocidae

Ectopsocus briggsi McLachlan, 1899

Published records: Georgiev (2017): "26.6.2017, north of Popski Beach near Tsarevo town, mixed broadleaf forest, branches of Quercus sp., N42 10 53.7 E27 50 32.0, 9 m a. s. l., 1 $\stackrel{\circ}{\downarrow}$, coll. by beating the vegetation; 25.8.2017, south of Sinemorets village, near Lipite Beach, Quercus sp. forest, branches of Quercus sp., N42 02 46.3 E27 59 27.7, 18 m a. s. l., 2 3, coll. by sweep netting; 25.8.2017, north of Sinemorets village, south part of Veleka Beach, from Phragmites australis, N42 03 54.6 E27 58 32.1, at the sea level, 1° , coll. by sweep netting."; Georgiev & Todorov (2017): "28.6.2017, South Black Sea Coast, Arapya Beach, North of Tsarevo town, caught from the leg of O. Todorov at the beach, 1 3, coll. by hand, O. Todorov leg., D. Georgiev det., coll."

New records: 11.6.2021, Strandzha Mts, at the entrance of Izvora Cave, near Mladezhko village, *Fagus orientalis* and

Carpinus spp. forest, N42 09 03.7 E27 21 26.6, 219 m a. s. l., 3 \Diamond , from dry branches with leaves of *Hedera helix*, collected by beating the vegetation; 06.07.2022, Strandzha Mts, S of Nestinarka, Tsarevo town, *P. nigra* forest, N42 09 11.4 E27 51 59.6, 33 m a. s. l., 1 \heartsuit , from dry branches with leaves of *Quercus rubra*, collected by beating the vegetation.

Ectopsocus meridionalis Ribaga, 1904

Published records: Georgiev (2017): "24.8.2017, near Butamyata Beach, south of Sinemorets village, flood forest, branches of *Acer campestre* and *Ulmus minor*, N42 03 11.1 E27 59 04.1, at the sea level, $2 \ \varphi$, coll. by beating the vegetation."

New records: 10.6.2021, Strandzha Mts, E of Malko Tarnovo town, river bank forest, near Veleka River, N42 01 40.8 E27 37 18.5, 67 m a. s. l., 1 \bigcirc , from *Salix* sp., collected by beating the vegetation; 03.06.2022, Strandzha Mts, near Fakiyska River at Fakia vill., tall grass, bushes and trees, N42 11 21.1 E27 05 19.2, 176 m a. s. l., 1 \bigcirc , from a pile of dry branches with leaves of *Prunus cerasifera*, collected by beating the vegetation.

Ectopsocus petersi Smithers, 1978

New record for the area: 03.06.2022, Strandzha Mts, S of Sredets town, Quercus sp. and Pinus nigra forest, N42 18 19.0 E27 09 17.3, 144 m a. s. l., 1 3, from dry branches with leaves of *P. nigra*, collected by beating the vegetation; 05.07.2022, Strandzha Mts, near Nestinarska River, Fraxinus sp. and Salix sp. forest, N42 09 25.5 E27 51 28.7, 5 m a. s. l., $1 \,^{\circ}_{\downarrow}$, from dry branches with leaves, beating vegetation; collected by the 06.07.2022, Strandzha Mts, S of Nestinarka, Tsarevo town, P. nigra forest, N42 09 11.4 E27 51 59.6, 33 m a. s. l., 1 \bigcirc , from dry branches with leaves of Quercus rubra, collected by beating the vegetation; 07.07.2022, Strandzha Mts, near Ahtopol town, P. nigra forest, N42 05 40.5 E27 56 39.5, 30 m a. s. l., 3 ♀, from *Crataegus* sp., collected by beating the vegetation.

Lachesillidae

Lachesilla bernardi Badonnel, 1938

New record for the area: 10.6.2021, Strandzha Mts, E of Malko Tarnovo town, river bank forest, near Veleka River, N42 01 40.8 E27 37 18.5, 67 m a. s. l., 1 \bigcirc , from *Salix* sp., collected by beating the vegetation; 03.06.2022, Strandzha Mts, near Fakiyska River at Fakia vill., tall grass, bushes and trees, N42 11 21.1 E27 05 19.2, 176 m a. s. l., 4 \Im , 5 \bigcirc , from a pile of dry branches with leaves of *Prunus cerasifera*, collected by beating the vegetation.

Lachesilla quercus (Kolbe, 1880)

New record for the area: 03.06.2022, Strandzha Mts, S of Sredets town, *Quercus* sp. and *Pinus nigra* forest, N42 18 19.0 E27 09 17.3, 144 m a. s. l., $1 \Leftrightarrow$, from dry branches with leaves of *Quercus* sp., collected by beating the vegetation.

Lachesilla pedicularia (Linnaeus, 1758)

New record for the area: 03.06.2022, Strandzha Mts, near Fakiyska River at Fakia vill., tall grass, bushes and trees, N42 11 21.1 E27 05 19.2, 176 m a. s. l., 1 \bigcirc , from a pile of dry branches with leaves of *Prunus cerasifera*, collected by beating the vegetation; 05.07.2022, Strandzha Mts, near Nestinarska River, *Fraxinus* sp. and *Salix* sp. forest, N42 09 25.5 E27 51 28.7, 5 m a. s. l., 1 \bigcirc , 2 \bigcirc , from dry branches with leaves, collected by beating the vegetation.

Peripsocidae

Peripsocus alboguttatus (Dalman, 1823)

New record for the area: 03.06.2022, Strandzha Mts, near Fakiyska River at Fakia vill., tall grass, bushes and trees, N42 11 21.1 E27 05 19.2, 176 m a. s. l., 2 ♂, from a pile of dry branches with leaves of *Prunus cerasifera*, collected by beating the vegetation; 07.07.2022, Strandzha Mts, near Ahtopol town, *P. nigra* forest, N42 05 40.5 E27 56 39.5, 30 m a. s. l., 1 \Im , from *Paliurus spina-christi*, collected by beating the vegetation.

Peripsocus didymus Roesler, 1939

Published records: Georgiev (2017): "27.8.2017, at the vicinities of Sinemorets village, near Butamyata Beach, Quercus sp. and Carpinus betulus forest, N42 03 27.3 E27 59 02.4, 25 m a. s. l., 1 3, found dead in a small stream."; Georgiev & Todorov (2018): "23 and 26.6.2018, 1 ♀, 8 ♂, South Black Sea Coast, Tsarevo town, yard of the base of Plovdiv University, park vegetation various grass, shrubs and trees, found dead inside lamps in the park, and from white plastic collector situated below lamp, N42 10 11.0 E27 50 21.6, 51 m a. s. l., D. Georgiev leg.; 26.6.2018, 1 J, South Black Sea Coast, near Tsarevo town, foothills of Strandzha Mts., shrub and grass vegetation, from branches of Crataegus sp., N42 10 07.4 E27 50 13.4, 41 m a. s. l., collected by beating the vegetation, D. Georgiev leg."

Peripsocus phaeopterus (Stephens, 1836)

Published records: Georgiev & Todorov (2018): "26.6.2017, 1 \bigcirc , South Black Sea Coast, Tsarevo town, near Popski Beach, ruderal vegetation, from branches of *Cupressus* sp., N42 10 28.0 E27 50 38.4, 23 m a. s. l., collected by sweep netting, D. Georgiev leg.; 23.6.2018, 1 \triangleleft , South Black Sea Coast, Tsarevo town, yard of the base of Plovdiv University, park vegetation – various grass, shrubs and trees, N42 10 11.0 E27 50 21.6, 51 m a. s. l., found dead inside a lamp in the park, D. Georgiev leg."

Pseudocaeciliidae

Trimerocaecilius becheti Meinander, 1978

Published records: Georgiev & Todorov (2018): "22.6.2018, 2 \bigcirc , South Black Sea Coast, vicinities of Tsarevo town, *Quercus rubra* plantation, on a bark of live *Q. rubra*, N42 10 13.2 E27 50 23.6, 47 m a. s. l.,

collected during night by head torch, and using a dry grass straw and saliva, O. Todorov leg."

Trimerocaecilius popovi Meinander, 1978

Published records: Meinander (1978): "Bulgaria, Sinemoretz, 1968-06-15, A. Popov, *Quercus, Acer*; Holotype ♀; Paratypes: 1 ♂, 2 ♀♀″; Georgiev (2017): "24.8.2017, Sinemorets village, found beneath window of a hotel room, N42 03 35.5 E27 58 46.5, 13 m a. s. l., 1 Ŷ, found dead; 25.8.2017, south of Sinemorets village, near Lipite Beach, Quercus sp. forest, branches of Quercus sp., N42 02 46.3 E27 59 27.7, 18 m a. s. l., 1 3, coll. by sweep netting; 26 and 27.8.2017, at the estuary of Veleka River, Fraxinus sp. forest, N42 03 48.5 E27 58 11.0, at the sea level, 3 , 2 3, found drowned in paddles, and 4 adults observed among lichens Xanthoria sp. on trunk of living Fraxinus sp.; 27.8.2017, near Sinemorets village, Quercus sp. forest, among lichens Xanthoria sp. on trunk of living Quercus sp., N42 03 30.1 E27 58 49.7, 27 m a. s. l., 3 adults observed and photographed."; Georgiev & Todorov (2018): "26.6.2018, 1 9, South Black Sea Coast, Tsarevo town, yard of the base of Plovdiv University, park vegetation various grass, shrubs and trees, under stones, N42 10 11.0 E27 50 21.6, 51 m a. s. l., collected by brush, D. Georgiev leg.; 26.6.2018, 1 º, South Black Sea Coast, near Tsarevo town, foothills of Strandzha Mts., shrub and grass vegetation, from branches of Corylus avellana, N42 10 07.4 E27 50 13.4, 41 m a. s. l., collected by beating the vegetation, D. Georgiev leg."

Trichopsocidae

Trichopsocus dalii (McLachlan, 1867)

Published records: Georgiev (2017): "26.8.2017, Rezovo village, yard of a house, branches of Cupressus sp., N41 59 05.6 E28 01 48.9, 41 m a. s. l., $1 \$, $1 \$, $5 \$ nymphs, coll. by beating the vegetation."; Georgiev & Todorov (2018): "22.6.2018, 1 3, Tsarevo town, yard of the base of Plovdiv University, park vegetation – various grass, shrubs and trees, N42 10 11.0 E27 50 21.6, 51 m a. s. l., O. Todorov leg."

Philotarsidae

Aaroniella badonneli (Danks, 1950)

Published records: Georgiev & Todorov (2018): "22.6.2018, 1 ♀, South Black Sea Coast, vicinities of Tsarevo town, Quercus rubra and Pinus spp. plantation, on a bark of live Q. rubra, N42 10 13.2 E27 50 23.6, 47 m a. s. l., collected during night by head torch, and using a dry grass straw and saliva, O. Todorov leg.; 24.6.2018, 1 ♀, same locality and habitat, collected by brush, D. Georgiev leg.; 23.6.2018, 1 ♀, South Black Sea Coast, Tsarevo town, yard of the base of Plovdiv University, park vegetation - various grass, shrubs and trees, N42 10 11.0 E27 50 21.6, 51 m a. s. l., in white plastic collector situated below lamp, and 26.6.2018, 1 \bigcirc , same locality, under stones, collected by brush, D. Georgiev leg.; 26.6.2018, 1 ♀, South Black Sea Coast, near Tsarevo town, foothills of Strandzha Mts., shrub and grass vegetation, from branches of Crataegus sp., N42 10 07.4 E27 50 13.4, 41 m a. s. l., collected by beating the vegetation, D. Georgiev leg."

New records: 07.07.2022, Strandzha Mts, near Ahtopol town, *P. nigra* forest, N42 05 40.5 E27 56 39.5, 30 m a. s. l., $3 \ Q$, from *Paliurus spina-christi*, collected by beating the vegetation.

Elipsocidae

Elipsocus hyalinus (Stephens, 1836)

Published records: Georgiev & Todorov (2018): "23.6.2018, 1 \bigcirc , South Black Sea Coast, Tsarevo town, yard of the base of Plovdiv University, park vegetation – various grass, shrubs and trees, N42 10 11.0 E27 50 21.6, 51 m a. s. l., in white plastic collector situated below lamp, D. Georgiev leg."

Elipsocus moebiusi Tetens, 1891

New record for the area: 03.06.2022, Strandzha Mts, S of Sredets town, *Quercus* sp. and *Pinus nigra* forest, N42 18 19.0 E27 09 17.3, 144 m a. s. l., 1 \bigcirc , from dry branches with leaves of *P. nigra*, collected by beating the vegetation; 07.07.2022, Strandzha Mts, near Ahtopol town, *P. nigra* forest, N42 05 40.5 E27 56 39.5, 30 m a. s. l., 1 \bigcirc , from the arm of the author.

Cuneopalpus cyanops (Rostock, 1876)

Published records: Georgiev & Todorov (2018): "26.6.2018, 1 \bigcirc , South Black Sea Coast, near Tsarevo town, mixed forest plantation dominated by *Quercus rubra* and *Pinus* spp., N42 10 13.2 E27 50 23.6, 47 m a. s. l., collected still living from a plastic remain full of rainwater, D. Georgiev leg."

New records: 03.06.2022, Strandzha Mts, S of Sredets town, *Quercus* sp. and *Pinus nigra* forest, N42 18 19.0 E27 09 17.3, 144 m a. s. l., 1 \bigcirc , from dry branches with leaves of *P. nigra*, collected by beating the vegetation; 07.07.2022, Strandzha Mts, near Ahtopol town, *P. nigra* forest, N42 05 40.5 E27 56 39.5, 30 m a. s. l., 1 \bigcirc , from *P. nigra*, collected by beating the vegetation.

Mesopsocidae

Mesopsocus sp.

New record for the area: 03.06.2022, Strandzha Mts, S of Sredets town, *Quercus* sp. and *Pinus nigra* forest, N42 18 19.0 E27 09 17.3, 144 m a. s. l., 1 nymph, from dry branches with leaves of *Quercus* sp., collected by beating the vegetation.

Psocidae

Amphigerontia contaminata (Stephens, 1836)

Published records: Georgiev (2017): "18.6.2017, between Sozopol town and Ravadinovo village, mixed broadleaf forest, branches of Ulmus sp., N42 24 28.7 E27 41 48.6, 33 m a. s. l., 1 \bigcirc , coll. by beating the vegetation."

Blaste conspurcata (Rambur, 1842)

Published records: Georgiev (2017): "18.6.2017, between Sozopol town and Ravadinovo village, shrub land, branches of Crataegus sp., N42 24 28.7 E27 41 48.6, 53 m a. s. l., $1 \stackrel{\circ}{\downarrow}$, coll. by beating the vegetation."; Georgiev & Todorov (2018): "26.6.2018, 1 ♀, South Black Sea Coast, near Tsarevo town, foothills of Strandzha Mts., shrub and grass vegetation, from branches of Crataegus sp., N42 10 07.4 E27 50 13.4, 41 m a. s. l., collected by beating the vegetation, D. Georgiev leg.; 26.6.2018, 1 ♀, South Black Sea Coast, Tsarevo town, yard of the base of Plovdiv University, park vegetation various grass, shrubs and trees, N42 10 11.0 E27 50 21.6, 51 m a. s. l., found dead inside a lamp in the park, D. Georgiev leg."

New records: 03.06.2022, Strandzha Mts, S of Sredets town, *Quercus* sp. and *Pinus nigra* forest, N42 18 19.0 E27 09 17.3, 144 m a. s. l., 1 \Im , 1 \Im from dry branches with leaves of *P. nigra*, collected by beating the vegetation.

Loensia pearmani Kimmins, 1941

New record for the area: 03.06.2022, Strandzha Mts, S of Sredets town, *Quercus* sp. and *Pinus nigra* forest, N42 18 19.0 E27 09 17.3, 144 m a. s. l., 1 \Im , from dry branches with leaves of *P. nigra*, collected by beating the vegetation.

Loensia variegata (Latreille, 1799)

Published records: Georgiev & Todorov (2018): "22.6.2018, 1 \bigcirc , South Black Sea Coast, vicinities of Tsarevo town, Quercus rubra plantation, on a green leaf of live Q. rubra, N42 10 13.2 E27 50 23.6, 47 m a. s. l., collected during night by head torch, and using a dry grass straw and saliva, O. Todorov leg."

Psococerastis gibbosa (Sulzer, 1776)

Trichadenotecnum majus (Kolbe, 1880) *Published records:* Georgiev (2017): "27.8.2017, near the estuary of Veleka River, *Fraxinus* sp. forest, found in a paddle on a dirt road, N42 03 48.5 E27 58 11.0, 4 m a. s. l., 1 Q."

Trichadenotecnum innuptum **Betz, 1983** *Published records:* Georgiev (2017): "27.8.2017, near the estuary of Veleka River, *Fraxinus* sp. forest, on a trunk of living *Fraxinus* sp., N42 03 48.5 E27 58 11.0, 4 m a. s. l., 1 ♀, coll. by hand."

Discussion

All species were found in or at the edge of forests or scrubs with scattered trees. In this area the native forests are represented mainly by different Quercus spp. and Fagus orientalis, and tree plantations mainly of Pinus nigra and Quercus rubra. At the river bank formations the tree species Fraxinus sp., Salix sp. and Alnus glutinosa dominate. Very few species were found in yards and guestfalica, parks such Cerobasis as Trichopsocus dalii and Valenzuela burmeisteri. No species were found in the open grasslands. The only species which was found in a patch of *Phragmites australis* near a small creek in a relatively open habitat was Ectopsocus briggsi.

Most of the specimens were associated with trees from the genera *Pinus*, *Cupressus*, *Crataegus* and *Quercus*, even with the introduced *P. pinaster* and *Q. rubra*. A few of them were found in other trees as: *Acer* sp., *Fraxinus* sp., *Salix* sp., *Ulmus* sp., *Prunus cerasifera* and *Corylus avellana*. Psocid species were collected and from bushes of *Paliurus spina-christi*.

Acknowledgements. Part of the trips were financed by project "BSB ECO MONITORING - 884" Joint Monitoring for Environmental Protection in BSB countries (2020-2022). The contents of this short note are the sole responsibility of the authors and The Psocoptera of Strandzha Mts and its Adjacent Black Sea Coast: Published Data and New Records

do not necessarily reflect the views of the European Union.

References

- Georgiev, D. (2017). Little known and newly recorded species of Psocoptera in Bulgaria. *Ecologica Montenegrina*, 11, 74-79. doi: 10.37828/em.2017.11.12.
- Georgiev, D. & Todorov, O. (2017). Reports of *Caecilius fuscopterus* (Latreille, 1799) and *Lachesilla quercus* (Kolbe, 1880) in Bulgaria with some Additional Barkfly Records (Insecta: Psocoptera). Bulletin of the Natural History Museum – Plovdiv, 2, 31-32.
- Georgiev, D. & Todorov, O. (2018). New information on the Psocoptera fauna of the Bulgarian Black Sea Coast. *Bulletin of the Natural History Museum* – *Plovdiv*, *3*, 27-31.
- Lienhard, C. (1998). *Psocoptères euroméditerranées*. Faune de France 83, Fédération Francaise des Sociétés de Sciences Naturelles, Paris.
- Meinander, M. (1978). Two new species of Pseudocaeciliidae (Psocoptera) from SE Europe. *Entomologica Scandinavica*, 9, 1-6.

Received: 14.07.2022 Accepted: 23.08.2022

ECOLOGIA BALKANICA

2022, Special Edition 5

pp. 33-42

Comparing Two Models of UAVs (drones) as a Monitoring Tool for Freshwater Turtles

Emil S. Yordanov^{*}, Ivelin A. Mollov[©]

University of Plovdiv, Faculty of Biology, Department of Ecology and Environmental Conservation, 24 Tzar Assen Str., 4000 Plovdiv, BULGARIA *Corresponding author: gorataem@gmail.com

Abstract. Nowadays, drone models are becoming more and more diverse with many different shapes and features. Some of them are more compact in shape, others are more stable in flight and with different camera qualities. In our study, we compare two drone models – "Phantom 4 Pro + v2.0" and "Mavic Pro Platinum" as a monitoring tool for freshwater turtles. Total flight covered area is approximately 114 decares (11.4 ha) above two rivers in Strandzha Mts. - Veleka River and Silistar River. The current study has shown that "Phantom 4 Pro + v2.0" is very suitable for wide rivers, where there are no overhanging trees over the riverbed and "Mavic Pro Platinum" is more suitable for narrow riverbeds with overhanging crowns of trees above them.

Key words: drones, freshwater turtles, Phantom 4 Pro + v2.0, Mavic Pro Platinum.

Introduction

The slow but effective entry of unmanned aerial vehicles (UAVs) and especially so-called drones into environmental research is starting to become an increasingly important and effective method that opens new horizons in scientific research. In a relatively short time, it has become an affordable and cost-effective tool with many emerging applications. Remote sensing technology is increasingly used to assess changes in forest cover, species distribution and carbon stocks (Koh & Wich, 2012). Both in the field of agriculture, for monitoring and evaluation of crops, orchards and forests, and in the field of environmental monitoring and biodiversity maintenance. Many institutions, such as non-governmental organizations and universities working in the

Ecologia Balkanica https://ecologia-balkanica.com field of environmental protection, are starting to use more and more different types of UAVs (drones), as their possibilities are growing. UAVs can cover a large distance, to reach remote areas that can be inaccessible to researchers for monitoring of target species (Bevan et al., 2016). Nowadays, using drones as a remote monitoring method in the area of biodiversity is becoming more common. They are used mainly in studies of birds and mammals (Hodgson et al., 2013; Vermeulen et al., 2013; Wilson et al., 2017), also of plant species (Cruzan et al., 2016). Herpetofauna studies including common methods can be quite difficult due to reptile-specific and environmental variables, also a differing capture probability for capture techniques (Vogt and Hine, 1982; MacKenzie et al., 2002; Williams

> Union of Scientists in Bulgaria – Plovdiv University of Plovdiv Publishing House

& Berkson, 2004). The use of UAVs for monitoring herpetofauna along roads and small paths can be a passive and suitable method of determining the presence of herpetofauna species in an area, causing much less disturbance (Chabot & Bird, 2015) in comparison to the traditional methods. However, the success rate of the study, depends on the studied species (size, peculiarities of its biology, etc.) and the technical characteristics of the drones used for monitoring.

Our goal is to establish what are the advantages and disadvantages of two types of drones: "Phantom 4 Pro + v2.0" and

"Mavic Pro Platinum", and to determine which of the two models of drones is more suitable as a tool for monitoring of freshwater turtles. What flight characteristics are suitable to be performed without disturbing the individuals and to determine whether capturing video or photos is more effective for subsequent analysis.

Materials and Methods

In the present study, we used two different models of drones "Phantom 4 Pro + v2.0" and "Mavic Pro Platinum". Drone specifications are given in Table 1.

Camera	Phantom 4 Pro+ v2.0	Mavic Pro Platinum
Sensor	1-inch 20-megapixel Sony Exmor R	1/2.3" (CMOS), effective pixels: 12.35 M
	CMOS	(Total pixels:12.71M)
Lens	FOV (Field of View) 84 °, 8.8 mm / 24	FOV 78.8° 26 mm (35 mm format
	mm (35 mm equivalent), f / 2.8 - f / 11	equivalent) $f/2.2$ distortion < 1.5%,
		focus from 0.5 m to ∞ ISO
Mechanical Shutter Speed	8 - 1/2000 s	
Electronic Shutter Speed	8-1/8000 s	8s -1/8000 s
Maximum Image	16: 9 - 5472 × 3078	4000×3000
Resolution		
Video Recording	4K, 30 / fps with H.265 compression	4K: 4096×2160 24p
Max Video Bitrate	100 Mbps	60 Mbps
Remote Controller		
Operating Frequency	2.400 - 2.483 GHz and 5.725 - 5.825 GHz	2.4 GHz to 2.483 GHz
Max Transmission	FCC: 10000 m	FCC – 4.3 mi (7 km)
Distance	CE: 6000 m	CE – 2.5 mi (4 km)
	SRRC: 6000 m	SRRC – 2.5mi (4 km)
	MIC: 6000 m	MIC – 2.5 mi (4 km)
	(Unobstructed, free of interference)	(Unobstructed, free of interference)
Remote Controller Screen	LCD 5.5-inch 1080p (1920×1080)	
Battery	LiPo 4S, 5870 mAh / 15.2 V / 89.2	liPo 3S 3830 mAh /11.4 V / 43.6 Wh
Max Flight Time	30 minutes (no wind at a consistent)	30 minutes (no wind at a consistent)
Maximum Lifting Speed	S-mode – 6 m / s	S-mode – 5 m / s
	P-mode: 5 m / s	
Maximum Lowering	S-mode – 4 m / s	S-mode – 3 m / s
Speed	P-mode: 3 m / s	
Maximum Speed	72 km / h (S-mode)	65 km / h (s-mode)
_	58 km / h (A-mode)	
	50 km / h (P-mode)	
Maximum Take-off	6000 m	5000 m
Height Altitude (a.s.l.)		
Satellite Positioning Systems	GPS / GLONASS	GPS / GLONASS
Hover Accuracy Range	Vertical:	Vertical:
	±0.1 m (with Vision Positioning)	+/-0.1 m (when Vision Positioning is
	±0.5 m (with GPS Positioning)	active) or $+/-0.5$ m
	Horizontal:	Horizontal:
	±0.3 m (with Vision Positioning)	+/-0.3 m (when Vision Positioning is
	±1.5 m (with GPS Positioning)	active) or $+/-1.5$ m

Table 1. Drone specifications of "Phantom 4 Pro + v2.0" and "Mavic Pro Platinum".

The flights with both models of drones were performed in the period June-August 2021 in a territory of "Strandzha" Nature Park. The territory of the park overlaps with NATURA 2000 protected area "1007 Strandzha" (EEA, 2022). The flights were executed above the mouths of the rivers Silistar (Fig. 1) and Veleka (Fig. 2). The total of the territory area covered is approximately 114 decares (11.4 ha) respectively: Veleka River - 98.8 dca (9.8 ha) and Silistar River - 15.1 dca (1.5 ha). The flights were performed in two periods: the beginning of July (13.07.2021) and in the end of July and the beginning of August (30.07 - 01.08.2021), in good meteorological conditions for the purpose (e.g. gentle breeze/no rain and good visibility). In total of 11 flights, 6 were made between 13:00 and 16:00, three in the morning between 8:00 and 10:10 and two in the evening at 18:35 and 19:25. The flights are performed over the water surface near the shore, so that turtles can be photographed coming out on fallen trees and branches in the water, basking in the sun, also sinking and floating turtles on the surface of the water. The riverbed of the Silistar River is narrow, the width in the surveyed areas varies between

10m to 20m and in the most part the banks are covered with dense trees and shrubs. A significant part of the crowns of the riparian trees overhangs the riverbed, occupying a significant part of it, which is why drone flights in these places were made with avoid obstacles sensors turned off (Enable Obstacle Avoidance / off). The Veleka River has a wide riverbed - in the places of overflights it is between 76m-40m, where it is not necessary to turn off the sensors for obstacles (Enable Obstacle Avoidance / on). The average flight altitude is 4.18m (SD=3.2), with a maximum of 12m and a minimum of 0.5m. In this case, there is no adherence to a certain height, as the purpose is to check what is the lowest height the drone can descend without disturbing the turtles and other river dwellers. After finishing the field work, all recordings (photos and videos) were reviewed on a computer to account for individuals who were not seen during the flight, and to establish whether capturing video or photos is more effective for subsequent analysis. The screen of the "Phantom 4 Pro + v2.0" remote is 5.5 inches (DJI, 2022a), due to the small size of the screen on the remote control, the probability of missing objects at the time of flight is very high.



Fig. 1. Flights above Silistar River with "Phantom 4 Pro + v2.0".

Comparing Two Models of UAVs (drones) as a Monitoring Tool for Freshwater Turtles



Fig. 2. Flights above Veleka river with "Mavic Pro Platinum".

Results and Discussion

During the flights we found out both types of drones are resistant to air currents, the drones are very stable in the air when they hang, the cameras of the drones are suitable for the purposes of the methodology.

During the flights, 9 aquatic turtles (Emys orbicularis) were recorded: 8 in Silistar River and 1 in Veleka River. The reason we observed only one aquatic turtle in the Veleka River is the all-day flow of tourists in July and August. There was not much opportunity to get very close to the water surface, as well as to operate calmly with the drone, in a way which avoids collision with tourists on kayaks. After reviewing the photos and videos, 5 more aquatic turtles from the Silistar River and two aquatic snakes (Natrix sp.) were found. At a height of 6 meters above the water surface and with the drone positioned above the turtles, they are not disturbed, but between 6 and 4 the probability of meters disturbing increases progressively, while below 4 meters it is certain that they will jump back in the water. The results show that photos are much more effective than videos. There is much more detail in the photos than in the videos. When reviewing the photos, there is an option to zoom in, you can aqurately identify species of the herpetofauna hidden among the aquatic

vegetation or swimming underwater up to a depth of 10 to 20 cm.

Both types of drones are suitable for monitoring of freshwater turtles and even representatives other of freshwater herpetofauna that emerge on the water surface to breathe, such as aquatic snakes and frogs. "Phantom 4 Pro + v2.0" has more powerful rotors than "Mavic Pro Platinum", which makes it very stable in sudden and strong changes in air currents. Therefore, longer distance can be covered in a shorter time and it is very stable when it is necessary to hang on one place in windy conditions. Due to its larger size and bulky shape "Phantom 4 Pro + v2.0" is very suitable for wide riverbeds such as the Veleka River, where there are no overhanging trees over the entire riverbed. Due to the greater stability when hanging in the air, there is better visibility (no shaking or other camera interference) even when there is a strong wind. On the Veleka River the remote control of "Phantom 4 Pro + v2.0" started to lose signal with the drone at a distance of more than 500 m. Between the drone and the remote control there were tall trees and a small river bend. On the Silistar River, the loss of signal appeared at a distance of about 300m, but there was very dense bush vegetation between the remote control and the drone, trees with overhanging crowns, covering part of the

riverbed. The quality of the "Phantom 4 Pro + v2.0" camera is very good, the pictures are with more detail, wherefore in the subsequent review of the photos many more details could be found in them. That allows taking photos from a greater height -7-8 m (Fig. 3a,b, 4) and the pictures will be detailed enough to detect not only freshwater turtles, but other freshwater inhabitants.



Fig. 3a. Three freshwater turtle and one water snake captured with "Phantom 4 Pro + v2.0" in Silistar River from a distance of 7 m.




Fig. 3b. Zoomed and cropped parts of Fig. 3a with clearly visible freshwater inhabitants (*Emys orbicularis -* 3 ind. and *Natrix natrix -* 1 ind.).



Fig. 4. Juvenile freshwater turtle captured in the water with "Phantom 4 Pro + v2.0" in Silistar River from a distance of 5 m.

"Mavic Pro Platinum" is a smaller, more compact, drone than the "Phantom 4 Pro + v2.0". Due to its compactness and aerodynamic shape, it is much more maneuverable, it can effectively avoid obstacles and it can pass through quite narrow spaces which makes it very suitable for narrow riverbeds with overhanging crowns of trees above them, such as Silistar River. However, this also depends to a large extent on the pilot's skills. "Mavic Pro Platinum" is much more susceptible to stronger air currents, especially if they are sudden. It is relatively stable in the air, but in narrow riverbeds it should be borne in mind that strong and sudden gusts of wind can displace the drone and it can crash in overhanging branches from the treetops or in tall riparian vegetation.

With the "avoid obstacles" sensors on, the drone detects everything in distance of 10 m around it as an obstacle, and when the drone is 3 m away from the obstacle, it stops in one place and does not allow you to continue your flight. This type of flying requires a lot of experience, as in a significant part of the flights there is no visual contact with the drone and the orientation is only based on the camera.

The camera has visibility only forward and downward (in case the drone turns laterally, it is possible to check for obstacles, sideways and behind it), but there is no way to see obstacles upwards, such as hanging branches of trees which is a typical characteristic of this habitat type. The signal loss between the remote control and the "Mavic Pro Platinum" is almost the same like with "Phantom 4 Pro + v2.0", the difference is insignificant. The camera quality of the "Mavic Pro Platinum" is not so good, it is suitable for the purpose of the study, but the pictures are not so detailed and they have to be taken from lower distance (5 m or lower - Fig. 6), in order not to miss some objects on the water surface (Fig. 7).

According to Biserkov & Lukanov (2017), the optimal height for drone observation is 10 m, and above this height the turtles are not well visible, but they used "Phantom 3 Professional" drone with 12MP camera, which is a quite old model. Also, in their study they mention, that when piloting the UAV below 10 m, the noise from the drone rotors causes disturbance to the turtles and they jump back in the water from their basking sites. In our study, the anxiety of turtles was observed between 7 to 4 m in flight height. The reason for this difference most likely is because "Phantom 4 Pro + v2.0" features new ESCs, low-noise propellers, "OcuSync", and a redesigned controller, which makes it less noisy than the "Phantom 3 Professional", according to DJI's official website (DIJ, 2022a). Also, "Mavic Pro Platinum" is a less noisy than "Phantom 4 Pro + v2.0" (Table 2). That allows us to descend below 10 m without causing disturbance (Fig. 3, 4 and 8). We managed to approach to 4.5 m before causing noticeable disturbance. Due to the good resolution of the "Phantom 4 Pro + v2.0" camera, it is not necessary to go less than 7 m. After analyzing video and photo materials from all flights, we concluded that, photos are much more effective than videos. There is much more detail in the photos than in the videos. When reviewing the photos, there is an option to zoom in, you can see species of the herpetofauna hidden among the aquatic vegetation or swimming underwater up to a depth of 10 cm (it also depends on the transparency of the water surface) (Fig. 4, 6 and 8). In most cases we were able to identify the species of freshwater turtles or at least the genus of aquatic snakes. However, it also

depends on the size of the photo and the height from which it was taken (lower height + higher resolution = more detailed photo). Also, viewing photos is somewhat faster than viewing videos. Even if you capture a photo from a video, the photo will be with much lower quality and zooming is involved, the objects in it, would not be clearly visible (Fig. 4 and 8). When we compare the pictures and the videos from both types of drones it is obvious that "Phantom 4 Pro + v2.0" takes better pictures and videos with much higher quality than the "Mavic Pro Platinum".

Table 2. The range of acoustic footprints of the DJI drones according to Airborne Drones (drone noise level, January 13, 2020).

DJI models						
Mavic Platinum	70dB					
Spark	74dB					
Phantom 4 Pro 2.0	76,5dB					
Mavic Air	76dB					
Mavic Pro	79dB					
Phantom 4 Pro	81dB					



Fig. 5. *Emys orbicularis* captured with "Mavic Pro Platinum" in Silistar River from a distance of 4,5 m.

Comparing Two Models of UAVs (drones) as a Monitoring Tool for Freshwater Turtles



Fig. 6. Picture taken from a video record from "Mavic Pro Platinum", on the picture is visible two freshwater turtles and two frogs.



Fig. 7. Picture taken from a video record from "Mavic Pro Platinum", freshwater turtle Veleka River captured from a distance of 5 m.



Fig. 8. A water snake (*Natrix* sp.) above the water surface captured with "Phantom 4 Pro + v2.0" in Silistar River from a distance of 6 m.

Using "Phantom 4 Pro", Huerta et al. (2020) conducted an experiment for using UAVs, for detecting herpetofauna species and their results showed that the use of UAVs for monitoring reptiles along roads can be a passive, convenient method with lower disturbance to determine the presence of herpetofauna in an area. The image quality of "Pahntom 4 Pro" may not sufficient positively identify be to herpetofauna to the species level, but with the future development of UAVs and camera quality this method could be an essential tool for future detection and monitoring of herpetofauna in open environments.

Acknowledgments

This publication was produced with the financial assistance of the European Union under the project "BSB ECO MONITORING - 884" funded by Joint Operational Program for Cross-Border Cooperation - the European Neighborhood Instrument "Black Sea Basin 2014-2020. Its contents are the sole responsibility of the authors and do not necessarily reflect the views of the European Union. The authors would like to thank Tsvetelina Petrova for the help with the field work and Gana Gecheva for the support and guidance.

References

- Bevan, E., Wibbels, T., Navarro, E., Rosas, M., Najera, B.M., Sarti, L., Illescas, F., Montano, J., Pena, J. & Burchfield, P. (2016). Using unmanned aerial vehicle (UAV) technology for locating, identifying, and monitoring courtship and mating behavior in the green turtle (Chelonia mydas). Herpetological Reviews, 47, 27-32.
- Biserkov, V.Y. & Lukanov, S. P. (2017). Unmanned aerial vehicles (UAVs) for surveying freshwater turtle populations: Methodology adjustment. Acta zoologica bulgarica, 10, 161-163.

- Chabot, D. & Bird, D.M. (2015). Wildlife research and management methods in the 21st century: Where do unmanned aircraft fit in? *Journal of Unmanned Vehicle Systems*, *3*, 137–155. doi: 10.1139/juvs-2015-0021.
- Cruzan, M., Weunstein, B., Grasty, M., Hendrickson, Kohrn, В., E., Arredondo, T. & Thompson, P. (2016). Small Unmanned Aerial Vehicles (Micro-Uavs, Drones) Plant in Ecology. Applications Plant in 1600041. Sciences 4(9), doi: 10.3732/apps.1600041.
- DJI. (2022a). Phantom 4+ Pro v2.0. Retrieved from www.dji.com.
- DJI. (2022b). Mavic Pro Platinum. Retrieved from www.dji.com.
- EEA. (2022). Strandzha (BG0001007). Register of protected areas in Bulgaria, Executive Environemnt Agency. Retrieved from eea.government.bg
- Hodgson, A., Kelly, N. & Peel, D. (2013). Unmanned Aerial Vehicles (UAVs) for surveying marine fauna: a Dugong case study. PLoS ONE 8(11): e79556. doi: 10.1371/journal. pone.0079556.
- Huerta, J.O., Henke, S.E., Perotto-Baldivieso, H.L., Wester, D.B. & Page, M.T. (2020). Ability of Observers to Detect Herpetofaunal Models Using Video from Unmanned Aerial Vehicles. *Herpetological Reviews*, 51(1), 11–17.
- Koh, L.P., & Wich, S.A. (2012). Dawn of drone ecology: Low-cost autonomous aerial vehicles for conservation. Tropical Conservation Science, 5, 121–132. doi: 10.1177/194008291200500202.
- MacKenzie, D.I., Nichols, J.D., Lachman, G.B., Droege, S., Royle, J.A. & Langtimm, C.A. (2002). Estimating site occupancy rates when detection probabilities are less than one. Ecology, 83, 2248–2255. doi: 10.1890/0012-9658(2002)083[2248:ESORWD]2.0.CO;2.
- Vermeulen, C., Lejeune, P., Lisein, J., Sawadogo, P. & Bouche, P. (2013). Unmanned aerial survey of elephants.

Comparing Two Models of UAVs (drones) as a Monitoring Tool for Freshwater Turtles

PLoS ONE, 8, e54700. doi: 10.1371/journal.pone.0054700.

- Vogt, R.C. & Hine, R.L. (1982). Evaluation of techniques for assessment of amphibian and reptile populations in Wisconsin. In Scott, N.J. Jr. (Ed.), *Herpetological Communities*, (pp. 201– 217). U.S. Department of the Interior, Fish and Wildlife Service, Wildlife Research Report 13. Washington, D.C.
- Williams, A.K. & Berkson, J. (2004). Reducing false absences in survey data: Detection probabilities of redbacked salamanders. *Journal of Wildlife Management, 68,* 418–428. doi: 10.2193/0022-

541X(2004)068[0418:RFAISD]2.0.CO;2.

Wilson, A.M., Barr, J. & Zagorski, M. (2017). The feasibility of counting songbirds using unmanned aerial vehicles. *The Auk: Ornithological Advances* 134(2), 350–362. doi: 10.1642/AUK-16-216.1.

Received: 23.07.2022 Accepted: 24.08.2022

ECOLOGIA BALKANICA

2022, Special Edition 5

pp. 43-74

Distribution of the Amphibians and Reptiles along the Southern Black Sea Coast and Strandzha Nature Park (SE Bulgaria)

Ivelin A. Mollov^{1*®}, Nikolay D. Natchev^{2®}, Teodora V. Koynova^{2®}, Ivan Z. Kambourov³, Milen H. Rashkov³, Dimityr A. Dimitrov¹, Ognyan B. Todorov⁴, Tsvetelina D. Petrova⁴, Kristian B. Vladov⁴, Spas G. Uzunov⁵

 ¹University of Plovdiv "Paisii Hilendarski", Faculty of Biology, Department of Ecology and Environmental Conservation, 2 Todor Samodumov Str., BG-4000 Plovdiv, BULGARIA
 ²University of Shumen, Faculty of Natural Sciences, Department of Biology, 115 Universitetska Str., BG-9700 Shumen, BULGARIA
 ³Strandzha Nature Park Directorate, 1 Yanko Maslinkov Str., Malko Tarnovo, BULGARIA
 ⁴Regional Natural History Museum – Plovdiv, 34 Hristo G. Danov Str., BG-4000 Plovdiv, BULGARIA
 ⁵Bulgarian Biodiversity Foundation, 53 Gourko Str., bl.1 fl.1, BG-8000 Bourgas, BULGARIA
 *Corresponding author: mollov_i@uni-plovdiv.bg

Abstract. The present study is a review of the herpetofauna of the sourtheastern part of the Black Sea Coast and Strandzha Nature Park. A total of thirty nine species were recorded for both regions (12 amphinian species, 27 - reptiles), of which two newt species (*Lissotriton vulgaris, Triturus ivanbureshi*), ten species of anurans (*Bombina bombina, B. variegata, Bufo bufo, Bufotes viridis, Pelobates syriacus, Hyla orientalis, Rana dalmatina, Pelophylax ridibundus, P. cf. esculentus, P. bedriage*), eleven species of lizards (*Mediodactylus daniliewskii, Angius colchicus, Pseudopus apodus, Ablepharus kitaibelii, Lacerta agilis, L. trilineata, L. viridis, Podarcis muralis, P. tauricus, P. erhardii, Darevskia praticola*), four species of native turtles and tortoises (*Testudo graeca, T. hermanni, Emys orbicularis, Mauremys rivulata*) and twelve species of snakes (*Xerotyphlops vermicularis, Platyceps najadum, P. collaris, Natrix natrix, N. tessellata, Dolichophis caspius, Elaphe sauromates, Zamenis longissimus, Zamenis situla, Coronella austriaca, Malpolon insignitus, Vipera ammodytes*). A comparison between the species compositon of the herpetofauna between South Black Sea Coast and Strandzha NP is made and analyzed.

Key words: amphibians, reptiles, conservation, Bulgaria.

Introduction

The current paper aims to review all published data about the distribution of the amphibians and reptiles in the Southern Black Sea Coast and Strandzha Nature Park and supplement it with new data records.

According to Beshkov (1993) the tight stretch of the Black Sea Coast (5-10 km) south-east of Burgas City is one of the richest herpetofaunal

Ecologia Balkanica https://ecologia-balkanica.com regions in Bulgaria. Strandzha Nature Park is the biggest protected territory in Bulgaria, occupying an area of 1161 km², conserving great biodiversity (Kamburov, 2009). Although, there are numerous studies, conducted in both study regions, some of which are quite extensive (see Appendix 1 & 2), but so far there is no complete study on the distribution of the amhibians and reptiles in the study regions.

> Union of Scientists in Bulgaria – Plovdiv University of Plovdiv Publishing House

Material and Methods

The study area in SE Bulgaria (Fig. 1) includes the territory of Strandzha Nature Park and the area of the Southern Black Sea Coast (from Burgas City to the village of Rezovo) covering 14 whole and 20 partial squares of the 10×10 km Universal Transverse Mercator coordinate system grid (UTM). Both study regions, of course, overlap in the area from Varvara Village to Rezovo Village in the quadrats along the coast.

Unpublished locality data

The field data is collected by the authors and colleagues (see Acknowledgements) for the period 2002–2022, as the precise presence records (collected with a GPS, presented in decimal degrees) were given where available. Generally, the search effort has been uneven and sampling was biased, with favoured herpetological regions and habitats in proximity to roads being visited more often. The field work was carried out by multiple researchers (often independently) through an extended period and was performed to serve different goals. The amphibians and reptiles were searched for, usually through visual surveys, focusing on suitable habitats. Each recorded individual was identified to the species level. Precise geographic coordinates (error ±10 m) were obtained with a hand-held GPS units (Garmin Inc.) or with smartphones with integrated GPS, where possible. Sex and age group (adult, subadult or juvenile) are also determined, where possible.

Published locality data

We reviewed all available herpetological publications related to Bulgaria (over 850 publications from 1892–2022) for the amphibian and reptile distributional records in the study region. In most sources the names of settlements or geographic objects were given as reference points for the locations; we assigned these as best as possible to a UTM 10×10 km grid (UTM zone 35N, datum WGS 1984). Publications, which only repeat already published localities, whithout giving new data were excluded.

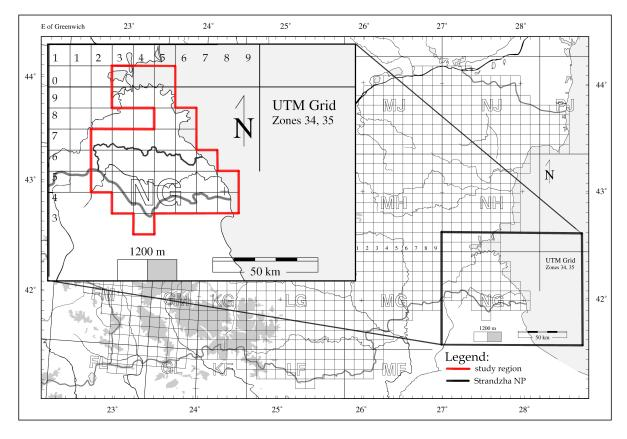


Fig. 1. UTM map of the location of the studied sites.

Results and Discussion

For the Southern Black Sea Coast we recorded a total of 11 amphibian species, which represents 47.83% of the Bulgarian batrachofauna and 25 reptiles (71.43% of the Bulgarian herpetofauna¹, respectively). For Strandzha Nature Park, the recorded amphibian species are 7, representing 30.43% of the Bulgarian batrachofauna and 23 reptiles (65.71% of the Bulgarian herpetofauna, respectively).

All previously published localities, registered by us, from the available herpetological literature are presented in Appendix 1 and 2. Table 1 presents the species richness of the southern Black Sea Coast (from Burgas to Rezovo Village) and Strandzha NP. Our original distributional records are given in Table 2.

Table 1. Current species richness of the Southern Black Sea Coast and Strandzha NP.

Species	S Black Sea Coast	Strandzha NP
Lissotriton vulgaris	+	+2
Triturus ivanbureshi	+	-
Bombina bombina	+	-
Bombina variegata	-	+
Bufo bufo	+	+
Bufotes viridis	+	+
Pelobates syriacus	+	-
Hyla orientalis	+	+
Rana dalmatina	+	+
Pelophylax ridibundus	+	+
P. cf. esculentus	+	-
Pelophylax bedriage	+	-
Testudo graeca	+	+
Testudo hermanni	+	+
Emys orbicularis	+	+
Mauremys rivulata	+	+
Mediodactylus daniliewskii	+	+
Angius colchicus	+	+
Pseudopus apodus	+	+

¹ The invasive turtle (*Trachemys scripta*) and the considered extinct for Bulgaria marine turtles (Caretta caretta, Chelonia mydas) and the vipers (Vipera ursinii, Vipera aspis) are excluded from the analysys.

Ablepharus kitaibelii	+	+
Lacerta agilis	-	+
Lacerta trilineata	-	+
Lacerta viridis	+	+
Podarcis muralis	+	+
Podarcis tauricus	+	+
Podarcis erhardii	+	+3
Darevskia praticola	+	+
Xerotyphlops vermicularis	+	-
Platyceps najadum	+	-
Platyceps collaris	+	-
Natrix natrix	+	+
Natrix tessellata	+	+
Dolichophis caspius	+	+
Elaphe sauromates	+	+
Zamenis longissimus	+	+
Zamenis situla	+	-
Coronella austriaca	+	+
Malpolon insignitus	+	+
Vipera ammodytes	+	+
Total Amphibia	11	7
Total Reptilia	25	23

Combined analysis of amphibian and reptile species richness in both study regions clearly indicate that the protected areas in the study region are of primary importance for the herpetofauna protection. Not only the nature park, but all reserves, protected areas and nature monuments in its territoty and along the Southern Black Sea Coast. Both areas are herpetologically important areas, containing high species richnes with many conservationally significant species. Habitat destruction in the last decade impacts directly amphibians and reptiles. For example the abandoned untill recently "Zname na mira" Assembly at Arkutino Beach is privatized and its construction is in progress. Many important herpetofauna species are reported from that same locality and finishing these buildings and their exploitations as hotels will inevitable impact negatively the aphibians and reptiles in the area. There are similar processes currently in progress in Silistar Vi-

² Only at Varvara Village (see Table 2).

³ Only at Varvara Village (see Table 2).

Table 2. Original distributional records, collected in the period (2002-2022) from the study region. The order of the registered species is alphabetical. New localities are given in bold. *Observers:* A.A. - A. Angelov; E.Y. - E. Yordanov; D.D. - D. Dimitrov; I.K. - I. Kamburov; I.M. - I. Mollov; I.T. - I. Telenchev; K.V. - K. Vladov; M.R. - M. Rashkov; N.N. - N. Natchev; O.T. - O. Todorov; P.M. - P. Marinova; T.K. - T. Koynova; T.P. - Ts. Petrova; S.U. - S. Uzunov.

İnframskilanlefii Marina Reka 4210966 27.57822 1 adult NG65 07.07/2019 DD. Kepfansskilanlefii Skilovo Village 421004096 27.510946 1 adult NG45 17.01/2019 IT. Kepfansskilanlefii Malko Tarnovo 41.990488 27.561781 3 adult NG44 22.067/2021 NN.TK Kepfansskilanlefii Malko Tarnovo 41.98715 27.56482 5 adult NG44 22.067/2021 NN.TK Kepfansskilanlefii Malko Tarnovo 41.98715 27.573251 1 adult NG44 22.067/2021 NN.TK Kepfansskilanlefii Malko Tarnovo 41.98716 27.573251 1 adult NG45 29.0572021 NN.TK Kepfansskilanlefii Malko Tarnovo 41.98716 27.573251 1 adult NG45 29.0572021 NN.TK Kepfansskilanlefii Stoilovo Village 42.007819 27.58498 1 adult NG45 29.0572021 NN.TK	Species	Locality	Latitude N	LongitudeE	Count	Age group	UTM	Date	Observer(s)
Approxiskindedii Stokovo Village 420240986 275059465 1 adult NC45 13/10/2019 IT. Mapharuskindedii Malko Tarovo 41987419 2756721 3 adult NC44 22(05/2021 NN,TK Mapharuskindedii Malko Tarovo 41987419 27564014 1 adult NC44 22(05/2021 NN,TK Mapharuskindedii Malko Tarovo 41987175 2757051 2 adult NC44 22(05/2021 NN,TK Mapharuskindedii Malko Tarovo 41987175 2757251 1 adult NC44 22(05/2021 NN,TK Mapharuskindedii Malko Tarovo 41991302 2757121 1 adult NC44 22(05/2021 NN,TK Mapharuskindedii Stokovo Village 4209619 2753698 1 adult NC45 29(05/2021 NN,TK Mapharuskindedii Stokovo Village 4209828 2968295 1 adult NC68 30052021 NN,TK Mapharuskindedii	Ablepharus kitaibelii	Brashlyan Village	42,0551459	27.4348349	1	adult	NG35	25/03/2017	LT.
hybranskindelii Malko Tarovo 4199048 27561781 3 adult NC44 22/15/2021 NN,TK. Kaptarasskindelii Malko Tarovo 41987175 2756452 5 adult NC44 22/16/2021 NN,TK. Kaptarasskindelii Malko Tarovo 41987175 2756452 5 adult NC44 22/16/2021 NN,TK. Kaptarasskindelii Malko Tarovo 4198715 27572131 2 adult NC44 22/16/2021 NN,TK. Kaptarasskindelii Malko Tarovo 4198705 27572131 2 adult NC44 22/16/2021 NN,TK. Kaptarasskindelii Malko Tarovo 4198702 275712 1 adult NC44 22/16/2021 NN,TK. Kaptaraskindeliii Stoilovo Village 4206076 2752211 1 adult NC45 29/15/202 NN,TK. Kaptaraskindeliii Stonovo Village 4206070 2798726 2 adult NC65 30/15/2021 NN,TK.K. Kaptaraskinde	Ablepharus kitaibelii	Marina Reka	42,109666	27.757622	1	adult	NG65	07/07/2019	D.D.
kiphanskialetii Malko Tarnovo 41987419 27554014 1 adut NG44 22/05/2021 NN,TK kiphanskialetii Malko Tarnovo 41987175 2755452 5 adut NG44 22/05/2021 NN,TK kiphanskialetii Malko Tarnovo 41987175 27550613 2 adut NG44 22/05/2021 NN,TK kiphanskialetii Malko Tarnovo 41987175 2757321 1 adut NG44 22/05/2021 NN,TK kiphanskialetii Malko Tarnovo 41987176 2757321 1 adut NG44 22/05/2021 NN,TK kiphanskialetii Stoilovo Village 4206756 2753208 1 adut NG35 29/05/2021 NN,TK kiphanskialetii Stoinovo Village 4206792 2796048 1 adut NG35 29/05/2021 NN,TK kiphanskialetii Sinemorets Village 4204825 2798265 1 adut NG35 39/05/2021 NN,TK kiphanskialubetii	Ablepharus kitaibelii	Stoilovo Village	42.04240986	27.51059465	1	adult	NG45	13/10/2019	I.T.
İnfrans kluidelii Malko Tarrovo 41987175 2756452 5 adult NG44 22/05/2021 NN,TK İnfrans kluidelii Malko Tarrovo 41987176 27569613 2 adult NG44 22/05/2021 NN,TK İnfrans kluidelii Malko Tarrovo 41987176 2757251 1 adult NG44 22/05/2021 NN,TK İnfrans kluidelii Malko Tarrovo 41987176 2757251 1 adult NG44 22/05/2021 NN,TK İnfrans kluidelii Stoilovo Village 42060512 2757265 2 adult NG45 2905202 NN,TK İnfrans kluidelii Simemorets Village 42048252 27980265 1 adut NG85 3005/2021 NN,TK İnfrans kluidelii Simemorets Village 42048272 27980265 1 adut NG85 3005/2021 NN,TK İnfrans kluidelii Simemorets Village 42048934 2798269 5 adut NG85 3005/2021 NN,TK İng	Ablepharus kitaibelii	Malko Tarnovo	41.990438	27.561781	3	adult	NG44	22/05/2021	N.N., T.K.
üphanskluidvii Malko Tarrovo 41987815 2756613 2 adult NG44 22/05/2021 NN,TK. Wayhenskluidvii Malko Tarrovo 4198776 27572031 2 adult NG44 22/05/2021 NN,TK. Wayhenskluidvii Malko Tarrovo 4198776 2757213 1 adult NG44 22/05/2021 NN,TK. Wayhenskluidvii Malko Tarrovo 4199102 2757212 1 adult NG44 22/05/2021 NN,TK. Wayhenskluidvii Malko Tarrovo 4199102 27520468 1 adult NG45 23/05/2021 NN,TK. Wayhennskluidvii Alnopol 4206950 27980865 1 adult NG45 39/05/2021 NN,TK. Wayhennskluidviii Sinemorets Village 4204825 2798626 1 adult NG85 39/05/2021 NN,TK. Wayhennskluidviii Sinemorets Village 4204847 2798626 5 adult NG85 39/05/2021 NN,TK. Wayhennskluidviii </td <td>Ablepharus kitaibelii</td> <td>Malko Tarnovo</td> <td>41.987419</td> <td>27.564014</td> <td>1</td> <td>adult</td> <td>NG44</td> <td>22/05/2021</td> <td>N.N., T.K.</td>	Ablepharus kitaibelii	Malko Tarnovo	41.987419	27.564014	1	adult	NG44	22/05/2021	N.N., T.K.
kiphanskiabelii Malko Tarnovo 419871/6 27572031 2 adult NC44 22/05/2021 NN,TK. kiphanskiabilii Malko Tarnovo 41986751 27573251 1 adult NC44 22/05/2021 NN,TK. kiphanskiabilii Malko Tarnovo 41991302 2757125 1 adult NC44 22/05/2021 NN,TK. kiphanskiabilii Stollovo Village 42007519 27524698 1 adult NC45 29/05/2021 NN,TK. kiphanskiabilii Sinemorets Village 42007809 27960468 1 adult NC45 29/05/2021 NN,TK. kiphanskiabilii Sinemorets Village 4208425 2796825 1 adult NC65 39/05/2021 NN,TK. kiphanskiabilii Sinemorets Village 4208426 2796829 5 adult NC65 39/05/2021 NN,TK. kiphanskiabelii Sinemorets Village 4208497 2796829 1 adult NC65 30/05/2021 NN,TK. <td< td=""><td>Ablepharus kitaibelii</td><td>Malko Tarnovo</td><td>41.987175</td><td>27.56452</td><td>5</td><td>adult</td><td>NG44</td><td>22/05/2021</td><td>N.N., T.K.</td></td<>	Ablepharus kitaibelii	Malko Tarnovo	41.987175	27.56452	5	adult	NG44	22/05/2021	N.N., T.K.
hyperneskinibelii Malko Tarnovo 41986751 27.573251 1 achult NC44 22/05/2021 NN,TK. kiephaneskinibelii Malko Tarnovo 41.991302 27.57712 1 achult NC44 22/05/2021 NN,TK. kiephaneskinibelii Stoilovo Village 42.060756 27.52211 1 achult NC45 22/05/2021 NN,TK. kiephaneskinibelii Sinemorets Village 42.07339 27.960468 1 achult NC45 29/05/2021 NN,TK. kiephaneskinibelii Sinemorets Village 42.07839 27.968265 1 achult NC85 30/05/2021 NN,TK. kiephaneskinibelii Sinemorets Village 42.04828 27.968265 1 achult NC85 30/05/2021 NN,TK. kiephaneskinibelii Sinemorets Village 42.049849 27.968269 5 achult NC85 30/05/2021 NN,TK. kiephaneskinibelii Sinemorets Village 42.04639 27.96741 achult NC85 30/05/2021 NN,TK. <td>Ablepharus kitaibelii</td> <td>Malko Tarnovo</td> <td>41.987815</td> <td>27.569613</td> <td>2</td> <td>adult</td> <td>NG44</td> <td>22/05/2021</td> <td>N.N., T.K.</td>	Ablepharus kitaibelii	Malko Tarnovo	41.987815	27.569613	2	adult	NG44	22/05/2021	N.N., T.K.
hybranskinkelii Malko Tarcovo 41991302 27.57712 1 achut NC44 22/05/2021 NN,TK. highanas kitaibelii Stoilovo Village 42.066756 27.52211 1 achut NC45 23/05/2021 NN,TK. highanas kitaibelii Stoilovo Village 42.06759 27.524696 1 achut NC45 29/05/2021 NN,TK. highanas kitaibelii Simemorets Village 42.067602 27.957265 2 achut NC85 29/05/2021 NN,TK. highanas kitaibelii Simemorets Village 42.018025 27.968395 1 achut NC85 30/05/2021 NN,TK. highanas kitaibelii Simemorets Village 42.049769 27.968395 1 achut NC85 30/05/2021 NN,TK. highanas kitaibelii Simemorets Village 42.049769 27.968492 11 achut NC85 30/05/2021 NN,TK. highpanas kitaibelii Simemorets Village 42.049394 27.96842 11 achut NC85 30/05/2021 <td>Ablepharus kitaibelii</td> <td>Malko Tarnovo</td> <td>41.987176</td> <td>27.572031</td> <td>2</td> <td>adult</td> <td>NG44</td> <td>22/05/2021</td> <td>N.N., T.K.</td>	Ablepharus kitaibelii	Malko Tarnovo	41.987176	27.572031	2	adult	NG44	22/05/2021	N.N., T.K.
Applanus kitaibelii Stoilovo Village 4206756 27529211 1 adult NG45 23052021 NN,TIK Maphamas kitaibelii Stoilovo Village 42069519 27524698 1 adult NG45 23052021 NN,TIK Maphamas kitaibelii Sinemorets Village 4207809 27987265 2 adult NG35 30052021 NN,TIK Maphamas kitaibelii Sinemorets Village 4208482 27968265 1 adult NG35 30052021 NN,TIK Maphamas kitaibelii Sinemorets Village 42047869 27968265 1 adult NG35 30052021 NN,TIK Maphamas kitaibelii Sinemorets Village 420493647 27968269 5 adult NG35 30052021 NN,TIK Maphamas kitaibelii Sinemorets Village 42049342 27962137 2 adult NG35 30052021 NN,TIK Maphamas kitaibelii Sinemorets Village 42046399 27962137 2 adult NG35 30052021 NN,TIK Maphamas kitaibelii Sinemorets Village 42046399 27962137	Ablepharus kitaibelii	Malko Tarnovo	41.986751	27.573251	1	adult	NG44	22/05/2021	NN,TK
Appendix kitabelii Stoilovo Village 42069519 Z7524698 1 adult NG45 2305201 NN,TK, Kaptaniskitabelii kitabelii Ahtopol 42078039 Z7960468 1 adult NG76 29/05/2021 NN,TK, Kaptaniskitabelii biephanes kitabelii Sinemorets Village 4208428 Z796817 4 adult NG85 30052021 NN,TK, biephanes kitabelii Sinemorets Village 42048428 Z7968055 1 adult NG85 30052021 NN,TK, biephanes kitabelii Sinemorets Village 42047869 Z7968055 1 juv. NG85 30052021 NN,TK, biephanes kitabelii Sinemorets Village 42047869 Z7968955 1 juv. NG85 30052021 NN,TK, biephanes kitabelii Sinemorets Village 42046994 Z7962137 2 adult NG85 30052021 NN,TK, biephanes kitabelii Sinemorets Village 42046939 Z7962137 2 adult NG85 30052021 NN,TK, biephanes kitabelii Sinemorets Village 42046399 Z7962757 3 adult NG85 30052021 NN,TK, biephanes kitabelii Sinemorets Village 42043775	Ablepharus kitaibelii	Malko Tarnovo	41.991302	27.57712	1	adult	NG44	22/05/2021	N.N., T.K.
hyphaniskilaibelii Ahtopol 42078039 27960468 1 adult NG76 29/t5/2021 NN,TK, blephaniskilaibelii Simemorets Village 42080502 27987265 2 adult NG85 29052021 NN,TK, blephaniskilaibelii Simemorets Village 42048225 27968265 1 adult NG85 30052021 NN,TK, blephaniskilaibelii Simemorets Village 42048225 27968265 1 adult NG85 30052021 NN,TK, blephaniskilaibelii Simemorets Village 42048467 27968422 11 adult NG85 30052021 NN,TK, blephaniskilaibelii Simemorets Village 42049344 27968422 11 adult NG85 30052021 NN,TK, blephaniskilaibelii Simemorets Village 42046399 27962137 2 adult NG85 30052021 NN,TK, blephaniskilaibelii Simemorets Village 4204638 27962165 3 adult NG85 30052021 NN,TK, blephaniskilaibelii Simemorets Village 4204519 27962787 <td>Ablepharus kitaibelii</td> <td>Stoilovo Village</td> <td>42.060756</td> <td>27.529211</td> <td>1</td> <td>adult</td> <td>NG45</td> <td>23/05/2021</td> <td>NN, TK.</td>	Ablepharus kitaibelii	Stoilovo Village	42.060756	27.529211	1	adult	NG45	23/05/2021	NN, TK.
hephanes kituibeliiSinemorets Village4205050279872652adultNG852905/2021NN,TK, N,TK, blephanes kituibeliiSinemorets Village42048428279681174adultNG853005/2021NN,TK, N,TK, 	Ablepharus kitaibelii	Stoilovo Village	42.069519	27.524698	1	adult	NG45	23/05/2021	NN, TK.
Applanus kitaibelii Sinemorets Village 42048428 Z7968117 4 adult NG85 3005/2021 NN, TK, Kolephanus kitaibelii Sinemorets Village 42048225 Z7968265 1 adult NG85 3005/2021 NN, TK, Kolephanus kitaibelii Sinemorets Village 42047869 Z796829 5 adult NG85 3005/2021 NN, TK, Kolephanus kitaibelii Sinemorets Village 42048947 Z7968422 11 adult NG85 3005/2021 NN, TK, Kolephanus kitaibelii Sinemorets Village 42046942 Z796794 1 adult NG85 3005/2021 NN, TK, Kolephanus kitaibelii Sinemorets Village 42046999 Z796794 1 adult NG85 3005/2021 NN, TK, Kolephanus kitaibelii Sinemorets Village 42046999 Z7962137 2 adult NG85 3005/2021 NN, TK, Kolephanus kitaibelii Sinemorets Village 42046138 Z7962165 3 adult NG85 3005/2021 NN, TK, Kolephanus kitaibelii Sinemorets Village 42043775 Z7963723 1 adult NG85 3005/2021	Ablepharus kitaibelii	Ahtopol	42.078039	27.960468	1	adult	NG76	29/05/2021	N.N., T.K., P.N
Applanns kitaibelii Sinemorets Village 42048225 Z7968265 1 adult NGS5 3005/2021 NN, TK, blephanns kitaibelii Sinemorets Village 42047869 Z7968395 1 juv. NGS5 3005/2021 NN, TK, blephanns kitaibelii Sinemorets Village 42049394 Z7968269 5 adult NGS5 3005/2021 NN, TK, blephanns kitaibelii Sinemorets Village 42049394 Z7968127 2 adult NGS5 3005/2021 NN, TK, blephanns kitaibelii Sinemorets Village 42046399 Z7962137 2 adult NGS5 3005/2021 NN, TK, blephanns kitaibelii Sinemorets Village 42046399 Z7962165 3 adult NGS5 3005/2021 NN, TK, blephanns kitaibelii Sinemorets Village 42045712 Z7962167 3 adult NGS5 3005/2021 NN, TK, blephanns kitaibelii Sinemorets Village 42045712 Z7963723 1 adult NGS5 3005/2021 NN, TK, blephanns kitaibelii Sinemorets Village 420	Ablepharus kitaibelii	Sinemorets Village	42.050502	27.987265	2	adult	NG85	29/05/2021	NN,TK,PN
Opphanes kitaibelii Sinemorets Village 42.047869 27.968395 1 juv. NG85 30/5/2021 NN, TK, K blephanes kitaibelii Sinemorets Village 42.048467 27.968269 5 adut NG85 30/5/2021 NN, TK, K blephanes kitaibelii Sinemorets Village 42.049394 27.968422 11 adut NG85 30/5/2021 NN, TK, K blephanes kitaibelii Sinemorets Village 42.046942 27.96744 1 adut NG85 30/5/2021 NN, TK, K blephanes kitaibelii Sinemorets Village 42.046942 27.962112 2 adut NG85 30/5/2021 NN, TK, K blephanes kitaibelii Sinemorets Village 42.04519 27.962165 3 adut NG85 30/05/2021 NN, TK, K blephanes kitaibelii Sinemorets Village 42.045712 27.963723 1 adut NG85 30/5/2021 NN, TK, K blephanes kitaibelii Sinemorets Village 42.04507 27.963723 1 adut NG85 <td>Ablepharus kitaibelii</td> <td>Sinemorets Village</td> <td>42.048428</td> <td>27.968117</td> <td>4</td> <td>adult</td> <td>NG85</td> <td>30/05/2021</td> <td>NN,TK,PN</td>	Ablepharus kitaibelii	Sinemorets Village	42.048428	27.968117	4	adult	NG85	30/05/2021	NN,TK,PN
Opphanes kitaibelii Sinemorets Village 42.048467 27.968269 5 adult NG85 30/5/2121 NN, TK, blephanes kitaibelii Sinemorets Village 42.049394 27.968422 11 adult NG85 30/5/2021 NN, TK, blephanes kitaibelii Sinemorets Village 42.046942 27.96734 1 adult NG85 30/5/2021 NN, TK, blephanes kitaibelii Sinemorets Village 42.046992 27.962137 2 adult NG85 30/5/2021 NN, TK, blephanes kitaibelii Sinemorets Village 42.046992 27.962165 3 adult NG85 30/05/2021 NN, TK, blephanes kitaibelii Sinemorets Village 42.045712 27.962787 3 adult NG85 30/05/2021 NN, TK, blephanes kitaibelii Sinemorets Village 42.045087 27.963723 1 adult NG85 30/05/2021 NN, TK, blephanes kitaibelii Sinemorets Village 42.043767 27.964225 1 adult NG85	Ablepharus kitaibelii	Sinemorets Village	42,048225	27.968265	1	adult	NG85	30/05/2021	NN,TK,PN
Obsphanns kitaibelii Sinemorets Village 42049394 Z7968422 11 adult NG85 3005/2021 NN, TK, K, K, K, K, K, K, K, K, K, K, K, K, K	Ablepharus kitaibelii	Sinemorets Village	42.047869	27.968395	1	juv.	NG85	30/05/2021	NN,TK,PN
blephanes kitaibeliiSinemorets Village4205060227967941adultNG853005/2021NV, TK, K, TK, blephanes kitaibeliiSinemorets Village42046942279621132adultNG853005/2021NV, TK, K, TK, blephanes kitaibeliiSinemorets Village42046399279621122adultNG853005/2021NV, TK, K, TK, blephanes kitaibeliiSinemorets Village42046138279621653adultNG853005/2021NV, TK, K, TK, blephanes kitaibeliiSinemorets Village42045712279627873adultNG853005/2021NV, TK, K, TK, blephanes kitaibeliiSinemorets Village42045087279632791adultNG853005/2021NV, TK, K, TK, blephanes kitaibeliiSinemorets Village42043775279640282adultNG853005/2021NV, TK, K, TK, blephanes kitaibeliiSinemorets Village4204095279431621adultNG853005/2021NV, TK, K, TK, Silephanes kitaibeliiSinemorets Village4204026727942782adultNG853005/2021NV, TK, K, TK, Silephanes kitaibeliiSinemorets Village4204027279427862adultNG853005/2021NV, TK, K, TK, Silephanes kitaibeliiSinemorets Village4204027279427862adultNG853005/2021NV, TK, K, TK, Silephanes kitaibeliiSinemorets Village42040277279427861<	Ablepharus kitaibelii	Sinemorets Village	42.048467	27.968269	5	adult	NG85	30/05/2021	NN, TK, PN
biolophams kitaibelii Sinemorets Village 42046942 27962137 2 adult NG85 3005/2021 NN, TK, biolophams kitaibelii Sinemorets Village 42046399 27962112 2 adult NG85 3005/2021 NN, TK, biolophams kitaibelii Sinemorets Village 4204518 27962165 3 adult NG85 3005/2021 NN, TK, biolophams kitaibelii Sinemorets Village 4204512 27962787 3 adult NG85 3005/2021 NN, TK, biophams kitaibelii Sinemorets Village 4204507 27963723 1 adult NG85 3005/2021 NN, TK, biophams kitaibelii Sinemorets Village 42043087 27964225 1 adult NG85 3005/2021 NN, TK, biophams kitaibelii Sinemorets Village 4204005 27943162 1 adult NG85 3005/2021 NN, TK, biophams kitaibelii Sinemorets Village 4203937 27942678 2 adult NG85 3005/2021 NN, TK, biophams kitaibelii Sinemorets Village 4204025	Ablepharus kitaibelii	Sinemorets Village	42.049394	27.968422	11	adult	NG85	30/05/2021	NN,TK,PN
blephanus kitaibelii Sinemorets Village 42046399 27962112 2 adult NG85 30(15/2021 NN, TK, TK, Sinemorets Village 42046138 27962165 3 adult NG85 30(15/2021 NN, TK, Sinemorets Village 42045712 27962787 3 adult NG85 30(15/2021 NN, TK, Sinemorets Village 42045712 27962787 3 adult NG85 30(05/2021 NN, TK, Sinemorets Village 42045712 27962787 1 adult NG85 30(05/2021 NN, TK, Sinemorets Village 42045712 27963723 1 adult NG85 30(05/2021 NN, TK, Sinemorets Village 42045981 27964225 1 adult NG85 30(05/2021 NN, TK, Sinemorets Village 42043981 27964225 1 adult NG85 30(05/2021 NN, TK, Sinemorets Village 42043981 27964225 1 adult NG85 30(05/2021 NN, TK, Sinemorets Village 420439775 27964028 2 adult NG85 30(05/2021 NN, TK, Sinemorets Village 4204095 27943162 1 adult NG85 30(05/2021 NN, TK, Sinemorets Village 42039246 279427878 2 adult NG85 30(05/2021 NN, TK, Sinemorets Village 4203937 27942678 2 adult NG85 30(05/2021 NN, TK, Sinemorets Village 4203937 27942678 2 adult NG85 30(05/2021 NN, TK, Sinemorets Village 42040257 2794268 2 adult NG85 30(05/2021 NN, TK, Sinemorets Village 42040257 2794268 2 adult NG85 30(05/2021 NN, TK, Sinemorets Village 42040257 27942786 1 adult NG85 30(05/2021 NN, TK, Sinemorets Village 42040257 27942788 1 adult NG85 30(05/2021 NN, TK, Sinemorets Village 42040257 27942788 1 adult NG85 30(05/2021 NN, TK, Sinemorets Village 4214318157 27.42887878 1 adult NG66 0408/2008 IM. Matezhko Village 4214318157 27.42887878 1 adult NG66 0408/2008 IM. Sinemorets Village 4214318157 27.42887878 1 adult NG66 05/05/2015 IT. Sinemorets Village 4214318157 27.42887878 1 adult NG84 1608/2015 IT. Sinemorets Village 421473499 27.42445421 1.3 adult NG86 11/05/2016 IT. Sinemorets Village 421473499 27.42445421 1.3 adult NG86 05/05/2015 IT. Sinemorets Village 42147378 27.838529 1 adult NG86 05/05/2015 IT. Sinemorets Village 421476378 27.838529 1 adult NG86 02/06/2017 IM, OT. socildina Mladezhko Village 421476378 27.838529 1 adult NG86 02/06/2017 IM, OT. socildina Miadezhko Village 42.06114 27.96669 1 adult NG86 02/06/2012 I	Ablepharus kitaibelii	Sinemorets Village	42.050602	27.96794	1	adult	NG85	30/05/2021	NN,TK,PN
John Solution Sinemorets Village 42046138 27962165 3 adult NG85 3005/2021 NN, T.K. John John Solution Sinemorets Village 42045712 27962787 3 adult NG85 3005/2021 NN, T.K. John Solution Sinemorets Village 42045712 27963723 1 adult NG85 3005/2021 NN, T.K. John Solution Sinemorets Village 42045087 27963723 1 adult NG85 3005/2021 NN, T.K. John Solution Sinemorets Village 42043081 27963723 1 adult NG85 3005/2021 NN, T.K. John Solution Sinemorets Village 42043095 27943162 1 adult NG85 3005/2021 NN, T.K. John Solution Sinemorets Village 42040095 27943162 1 adult NG85 3005/2021 NN, T.K. John John Sitaibelii Sinemorets Village 42039246 27942786 2 adult NG85 3005/2021 NN, T.K.	Ablepharus kitaibelii	Sinemorets Village	42.046942	27.962137	2	adult	NG85	30/05/2021	NN,TK,PN
Johephanes kitaibelii Sinemorets Vilage 42045712 27962787 3 adult NG85 3005/2021 NN, TK, Johephanes kitaibelii Sinemorets Village 4204579 1 adult NG85 3005/2021 NN, TK, Johephanes kitaibelii Sinemorets Village 42045087 27963723 1 adult NG85 3005/2021 NN, TK, Johephanes kitaibelii Sinemorets Village 42043081 27964225 1 adult NG85 3005/2021 NN, TK, Johephanes kitaibelii Sinemorets Village 42043075 27964028 2 adult NG85 3005/2021 NN, TK, Johephanes kitaibelii Sinemorets Village 42040095 27943162 1 adult NG85 3005/2021 NN, TK, Johephanes kitaibelii Sinemorets Village 42039493 27942878 2 adult NG85 3005/2021 NN, TK, Johephanes kitaibelii Sinemorets Village 42039246 27942786 2 adult NG85 3005/2021 <td< td=""><td>Ablepharus kitaibelii</td><td>Sinemorets Village</td><td>42.046399</td><td>27.962112</td><td>2</td><td>adult</td><td>NG85</td><td>30/05/2021</td><td>NN,TK,PN</td></td<>	Ablepharus kitaibelii	Sinemorets Village	42.046399	27.962112	2	adult	NG85	30/05/2021	NN,TK,PN
Delphans kitaibeliiSinemorets Village42.0454927.9632791adultNG8530.05/2021NN,TK, K, blephans kitaibeliiSinemorets Village42.04508727.9637231adultNG8530.05/2021NN,TK, K, blephans kitaibeliiSinemorets Village42.04398127.9637231adultNG8530.05/2021NN,TK, K, blephans kitaibeliiSinemorets Village42.04398127.9642251adultNG8530.05/2021NN,TK, K, blephans kitaibeliiSinemorets Village42.04377527.9640282adultNG8530.05/2021NN,TK, K, blephans kitaibeliiSinemorets Village42.04009527.9431621adultNG8530.05/2021NN,TK, K, blephans kitaibeliiSinemorets Village42.03924627.9425782adultNG8530.05/2021NN,TK, K, blephans kitaibeliiSinemorets Village42.03924627.9427362adultNG8530.05/2021NN,TK, K, blephans kitaibeliiSinemorets Village42.0383727.9426082adultNG8530.05/2021NN,TK, K, blephans kitaibeliiSinemorets Village42.04025727.9427881adultNG8530.05/2021NN,TK, K, blephans kitaibeliiSillage42.04025727.9427881adultNG8630.05/2021NN,TK, K, blephans kitaibeliiSillage42.1431815727.42878781adultNG8620.05/2015IT. <td>Ablepharus kitaibelii</td> <td>Sinemorets Village</td> <td>42.046138</td> <td>27.962165</td> <td>3</td> <td>adult</td> <td>NG85</td> <td>30/05/2021</td> <td>NN,TK,PN</td>	Ablepharus kitaibelii	Sinemorets Village	42.046138	27.962165	3	adult	NG85	30/05/2021	NN,TK,PN
John ShirabeliiSinemorets Village4204508727.9637231adultNG853005/2021NN,TK,blephanes kitaibeliiSinemorets Village4204398127.9642251adultNG853005/2021NN,TK,blephanes kitaibeliiSinemorets Village4204397527.9642251adultNG853005/2021NN,TK,blephanes kitaibeliiSinemorets Village4204099527.9431621adultNG853005/2021NN,TK,blephanes kitaibeliiSinemorets Village4203949327.9428782adultNG853005/2021NN,TK,blephanes kitaibeliiSinemorets Village4203924627.9427362adultNG853005/2021NN,TK,blephanes kitaibeliiSinemorets Village4203924627.9427362adultNG853005/2021NN,TK,blephanes kitaibeliiSinemorets Village420392727.9427881adultNG853005/2021NN,TK,blephanes kitaibeliiSinemorets Village4204025727.9427881adultNG853005/2021NN,TK,blephanes kitaibeliiSilkosia Reserve n/a n/a 1adultNG6609/05/2008OT.blephanes litaibeliiSilkosia Reserve n/a n/a 1adultNG6609/05/2008IT.blephanes litaibeliiVillage42.1485144627.9703562subadNG3625/05/2015IT.ugus coldricaMlade	Ablepharus kitaibelii	Sinemorets Village	42.045712	27.962787	3	adult	NG85	30/05/2021	NN,TK,PN
blephanus kitaibelii Sinemorets Village 42.043981 27.964225 1 adult NG85 30/05/2021 NN,TK, blephanus kitaibelii Sinemorets Village 42.043775 27.964028 2 adult NG85 30/05/2021 NN,TK, blephanus kitaibelii Sinemorets Village 42.043775 27.964028 2 adult NG85 30/05/2021 NN,TK, blephanus kitaibelii Sinemorets Village 42.039949 27.942878 2 adult NG85 30/05/2021 NN,TK, blephanus kitaibelii Sinemorets Village 42.039940 27.942736 2 adult NG85 30/05/2021 NN,TK, blephanus kitaibelii Sinemorets Village 42.039246 27.942736 2 adult NG85 30/05/2021 NN,TK, blephanus kitaibelii Sinemorets Village 42.040257 27.942788 1 adult NG85 30/05/2021 NN,TK, blephanus litaibelii Silkosia Reserve n/a n/a 1 adult NG66 09/05/2008 OT. uguis coldrica Mladezhko Village 42.143514	Ablepharus kitaibelii	Sinemorets Village	42.04549	27.963279	1	adult	NG85	30/05/2021	NN,TK,PN
Dephans kitaibeliiSinemorets Village 42043775 27964028 2adultNG85 $3005/2021$ NN,TK,blephans kitaibeliiSinemorets Village 42040095 27943162 1adultNG85 $3005/2021$ NN,TK,blephans kitaibeliiSinemorets Village 4203993 27942878 2adultNG85 $3005/2021$ NN,TK,blephans kitaibeliiSinemorets Village 42039246 27942736 2adultNG85 $3005/2021$ NN,TK,blephans kitaibeliiSinemorets Village 42039246 27942736 2adultNG85 $3005/2021$ NN,TK,blephans kitaibeliiSinemorets Village 42039246 27942736 2adultNG85 $3005/2021$ NN,TK,blephans kitaibeliiSinemorets Village 42040257 27942788 1adultNG85 $3005/2021$ NN,TK,blephans kitaibeliiSilkosia Reserven/an/an/a1adultNG66 $0905/2008$ OT.blephans litaibeliiSilkosia Reserven/an/an/a1adultNG66 $0905/2008$ IM.nguis coldricaMadezhko Village 4214851446 27.3970356 2subad.NG36 $25/05/2015$ IT.nguis coldricaMladezhko Village 4214318157 27.42887878 1subad.NG36 $11/05/2016$ IT.nguis coldricaMladezhko Village 4214473439 27.4245421 1.adultNG66 $0606/20$	Ablepharus kitaibelii	Sinemorets Village	42.045087	27.963723	1	adult	NG85	30/05/2021	NN, T.K, P.N
blephanus kitaibeliiSinemorets Village 42.040095 $Z7.943162$ 1adultNG85 $30/05/2021$ NN,T.K.,blephanus kitaibeliiSinemorets Village 42.039493 $Z7.942878$ 2adultNG85 $30/05/2021$ NN,T.K.,blephanus kitaibeliiSinemorets Village 42.039246 $Z7.942878$ 2adultNG85 $30/05/2021$ NN,T.K.,blephanus kitaibeliiSinemorets Village 42.039246 $Z7.942736$ 2adultNG85 $30/05/2021$ NN,T.K.,blephanus kitaibeliiSinemorets Village 42.03837 $Z7.942608$ 2adultNG85 $30/05/2021$ NN,T.K.,blephanus kitaibeliiSinemorets Village 42.040257 $Z7.942788$ 1adultNG85 $30/05/2021$ NN,T.K.,blephanus litaibeliiSilkosia Reserven/an/an/a1adultNG65 $09/05/2008$ O.T.blephanus litaibeliiMarina Reka, near Bulgari Village 42.111310 27.763451 1adultNG66 $04/08/2008$ I.M.nguis coldricaMladezhko Village 42.14318157 27.42887878 1subad.NG36 $25/05/2015$ I.T.nguis coldricaMladezhko Village 42.14318157 27.42887878 1subad.NG36 $11/05/2016$ I.T.nguis coldricaMladezhko Village 42.143739 27.42445421 1_{c3} adultNG66 $06/06/2017$ I.M.,OT.nguis coldricaMladezhko Village 42.14	Ablepharus kitaibelii	Sinemorets Village	42.043981	27.964225	1	adult	NG85	30/05/2021	NN,TK,PN
blephanus kitaibelii Sinemorets Village 42039493 27.942878 2 adult NG85 30/05/2021 NN,T.K., blephanus kitaibelii Sinemorets Village 42039246 27.942878 2 adult NG85 30/05/2021 NN,T.K., blephanus kitaibelii Sinemorets Village 4203837 27.942736 2 adult NG85 30/05/2021 NN,T.K., blephanus kitaibelii Sinemorets Village 42040257 27.942788 1 adult NG85 30/05/2021 NN,T.K., blephanus kitaibelii Sinemorets Village 42040257 27.942788 1 adult NG65 09/05/2008 O.T. blephanus litaibelii Silkosia Reserve n/a n/a 1 adult NG66 04/08/2008 I.M. nguis coldrica Mladezhko Village 42.14851446 27.397/0356 2 subad NG36 25/05/2015 IT. nguis coldrica Mladezhko Village 42.14318157 27.42887878 1 subad NG36 11/05/2016 IT. nguis coldrica Mladezhko Village 42.1437439	Ablepharus kitaibelii	Sinemorets Village	42.043775	27.964028	2	adult	NG85	30/05/2021	NN, TK, PN
Dephanes kitaibeliiSinemorets Village 42.039246 27.942736 2 $adult$ NG85 $3005/2021$ NN, TK,blephanes kitaibeliiSinemorets Village 42.03837 27.942608 2 $adult$ NG85 $3005/2021$ NN, TK,blephanes kitaibeliiSinemorets Village 42.040257 27.942788 1 $adult$ NG85 $3005/2021$ NN, TK,blephanes litaibeliiSilkosia Reserve n/a n/a n/a 1 $adult$ NG65 $0905/2008$ OT.blephanes litaibeliiSilkosia Reserve n/a n/a n/a 1 $adult$ NG66 $0408/2008$ IM.blephanes litaibeliiMarina Reka, near Bulgari village 42.14851446 27.3970856 2 subad.NG36 $25/05/2015$ IT.nguis coldricaMladezhko Village 42.14851446 27.3970856 2 subad.NG36 $25/05/2015$ IT.nguis coldricaMladezhko Village 42.14851446 27.3970856 2 subad.NG36 $25/05/2015$ IT.nguis coldricaMladezhko Village 42.14873439 27.42487878 1 subad.NG36 $11/05/2016$ IT.nguis coldricaMladezhko Village 42.14473439 27.42445421 1_3 adultNG36 $11/05/2016$ IT.nguis coldricaMladezhko Village 42.14473439 27.42445421 1_3 adultNG46 $0606/2017$ IM,OT.nguis coldricaMladezhko Village 42	Ablepharus kitaibelii	Sinemorets Village	42.040095	27.943162	1	adult	NG85	30/05/2021	NN, TK, PN
Dephanes kitaibeliiSinemorets Village 42.039246 27.942736 2 $adult$ NG85 $3005/2021$ NN, TK,blephanes kitaibeliiSinemorets Village 42.03837 27.942608 2 $adult$ NG85 $3005/2021$ NN, TK,blephanes kitaibeliiSinemorets Village 42.040257 27.942788 1 $adult$ NG85 $3005/2021$ NN, TK,blephanes litaibeliiSilkosia Reserve n/a n/a n/a 1 $adult$ NG65 $0905/2008$ OT.blephanes litaibeliiSilkosia Reserve n/a n/a n/a 1 $adult$ NG66 $0408/2008$ IM.blephanes litaibeliiMarina Reka, near Bulgari village 42.14851446 27.3970856 2 subad.NG36 $25/05/2015$ IT.nguis coldricaMladezhko Village 42.14851446 27.3970856 2 subad.NG36 $25/05/2015$ IT.nguis coldricaMladezhko Village 42.14851446 27.3970856 2 subad.NG36 $25/05/2015$ IT.nguis coldricaMladezhko Village 42.14873439 27.42487878 1 subad.NG36 $11/05/2016$ IT.nguis coldricaMladezhko Village 42.14473439 27.42445421 1_3 adultNG36 $11/05/2016$ IT.nguis coldricaMladezhko Village 42.14473439 27.42445421 1_3 adultNG46 $0606/2017$ IM,OT.nguis coldricaMladezhko Village 42	Ablepharus kitaibelii	Sinemorets Village	42,039493	27.942878	2	adult	NG85	30/05/2021	NN, TK, PN
Dephanus kitaibeliiSinemorets Village 42040257 27.942788 1adultNG85 $3005/2021$ NN,T.K.,blephanus litaibeliiSilkosia Reserven/an/a1adultNG65 $0905/2008$ O.T.blephanus litaibeliiSilkosia Reserven/an/a1adultNG65 $0905/2008$ O.T.blephanus litaibeliiMarina Reka, near Bulgari Village 42.111310 27.763451 1adultNG66 $0408/2008$ I.M.nguis coldricaMladezhko Village 42.14851446 27.3970356 2subad.NG36 $25/05/2015$ IT.nguis coldricaMladezhko Village 42.14318157 27.42887878 1subad.NG36 $25/05/2015$ IT.nguis coldricaRezovo Village 41.98804389 28.0243324 1adultNG86 $10/08/2015$ IT.nguis coldricaMladezhko Village 42.14473439 27.42445421 1 3 adultNG66 $0606/2017$ IT.nguis coldricaMladezhko Village 42.147378 27.838529 1adultNG66 $0606/2017$ IM,OT.no bufoTsarevo, cemetary 42.061144 27.969669 1adultNG85 $02/06/2021$ IM.	Ablepharus kitaibelii	Sinemorets Village	42.039246	27.942736	2	adult	NG85	30/05/2021	NN,TK,PN
Mephanus litaibeliiSilkosia Reserven/an/a1adultNG6509/05/2008O.T.blephanus litaibeliiMarina Reka, near Bulgari Village 42.111310 27.763451 1adultNG6604/08/2008IM.nguis coldricaMladezhko Village 42.14851446 27.3970856 2subad.NG36 $25/05/2015$ IT.nguis coldricaMladezhko Village 42.14851446 27.3970856 1subad.NG36 $25/05/2015$ IT.nguis coldricaMladezhko Village 42.14318157 27.42887878 1subad.NG36 $16/08/2015$ IT.nguis coldricaRezovo Village 42.14473439 27.42445421 1_{\circ} adultNG36 $11/05/2016$ IT.nguis coldricaMladezhko Village 42.14473439 27.42445421 1_{\circ} adultNG36 $11/05/2016$ IT.nguis coldricaSarevo, cemetary 42.176378 27.838529 1adultNG46 $06/06/2017$ IM.OT.noadkill near the bridge of Veleka River 42.061144 27.969669 1adultNG85 $02/06/2021$ IM.	Ablepharus kitaibelii	Sinemorets Village	42.03837	27.942608	2	adult	NG85	30/05/2021	N.N., T.K., P.N
Mephanus litaibeliiSilkosia Reserven/an/a1adultNG6509/05/2008O.T.blephanus litaibeliiMarina Reka, near Bulgari Village 42.111310 27.763451 1adultNG6604/08/2008IM.nguis coldricaMladezhko Village 42.14851446 27.3970856 2subad.NG36 $25/05/2015$ IT.nguis coldricaMladezhko Village 42.14851446 27.3970856 1subad.NG36 $25/05/2015$ IT.nguis coldricaMladezhko Village 42.14318157 27.42887878 1subad.NG36 $16/08/2015$ IT.nguis coldricaRezovo Village 42.14473439 27.42445421 1_{\circ} adultNG36 $11/05/2016$ IT.nguis coldricaMladezhko Village 42.14473439 27.42445421 1_{\circ} adultNG36 $11/05/2016$ IT.nguis coldricaSarevo, cemetary 42.176378 27.838529 1adultNG46 $06/06/2017$ IM.OT.noadkill near the bridge of Veleka River 42.061144 27.969669 1adultNG85 $02/06/2021$ IM.	Ablepharus kitaibelii	Sinemorets Village	42,040257	27.942788	1	adult	NG85	30/05/2021	N.N., T.K., P.N
blephans litabeliiMarina Reka, near Bulgari village4211131027.7634511adultNG6604/08/2008IM.nguis coldricaMladezhko Village42.1485144627.39703562subad.NG3625/05/2015IT.nguis coldricaMladezhko Village42.1431815727.428878781subad.NG3625/05/2015IT.nguis coldricaRezovo Village41.9880438928.02433241adultNG3616/08/2016IT.nguis coldricaMladezhko Village42.1447343927.424454211 JadultNG3611/05/2016IT.nguis coldricaMladezhko Village42.1447343927.424454211 JadultNG3611/05/2016IT.nguis coldricaSarevo, cemetary42.16737827.8385291adultNG6606/06/2017IM,OT.ngo buforoadkill near the bridge of Veleka River42.06114427.9696691adultNG8502/06/2021IM.	Ablepharus litaibelii	-	n/a	n/a	1	adult	NG65		O.T.
nguis coldrica Mladezhko Village 42.14318157 27.42887878 1 subad. NG36 25/05/2015 IT. nguis coldrica Rezovo Village 41.98804389 28.0243324 1 adult NG36 16/08/2015 IT. nguis coldrica Mladezhko Village 42.14473439 27.42485421 1 adult NG36 11/05/2016 IT. nguis coldrica Mladezhko Village 42.14473439 27.42445421 1 adult NG36 11/05/2016 IT. nguis coldrica Mladezhko Village 42.146778 27.838529 1 adult NG66 06/06/2017 IM,OT. no codkill near the bridge of Veleka River 42.061144 27.969669 1 adult NG85 02/06/2021 IM. <td>Ablepharus litaibelii</td> <td></td> <td>42.111310</td> <td></td> <td>1</td> <td>adult</td> <td></td> <td>04/08/2008</td> <td>I.M.</td>	Ablepharus litaibelii		42.111310		1	adult		04/08/2008	I.M.
Image: soldrica Rezovo Village 41.98804389 28.0243324 1 adult NG84 16/08/2015 IT. nguis coldrica Mladezhko Village 42.14473439 27.42445421 1 dege 11/05/2016 IT. nguis coldrica Mladezhko Village 42.147378 27.838529 1 adult NG86 06/06/2017 IM.OT. ngo bufo roadkill near the bridge of Veleka River 42.061144 27.969669 1 adult NG85 02/06/2021 IM.	Anguis colchica	•	42.14851446	27.3970356	2	subad.	NG36	25/05/2015	I.T.
nguis coldrica Mladezhko Village 42.14473439 27.42445421 1 3 adult NG36 11/05/2016 IT. ifo bufo Tsarevo, cemetary 42.176378 27.838529 1 adult NG66 06/06/2017 IM,OT. ifo bufo roadkill near the bridge of Veleka River 42.061144 27.969669 1 adult NG85 02/06/2021 IM.	Anguis colchica	Mladezhko Village	42.14318157	27.42887878	1	subad.	NG36	25/05/2015	I.T.
fo bufo Tsarevo, cemetary 42.176378 27.838529 1 adult NG66 06/06/2017 LM, O.T. yo bufo roadkill near the bridge of Veleka River 42.061144 27.969669 1 adult NG85 02/06/2021 LM.	Anguis colchica	Rezovo Village	41,98804389	28.0243324	1	adult	NG84	16/08/2015	I.T.
fo bufo Tsarevo, cemetary 42.176378 27.838529 1 adult NG66 06/06/2017 LM, O.T. yo bufo roadkill near the bridge of Veleka River 42.061144 27.969669 1 adult NG85 02/06/2021 LM.	Anguis colchica	Mladezhko Village	42.14473439	27.42445421	13	adult	NG36	11/05/2016	I.T.
<i>gu buju</i> Veleka River 42.061144 27.969669 1 adult NG85 02/06/2021 LIVI.	Bufo bufo	Tsarevo, cemetary	42,176378	27.838529		adult	NG66	06/06/2017	IM, O.T.
	Bufobufo		42.061144	27.969669	1	adult		02/06/2021	
	Bufo bufo	roadkill on dirt road near the	42,023777	28.007898	1	adult	NG85	01/07/2021	I.M.

	beach of Silistar							
Bufo bufo	Marina Reka, near Bulgari Village	42.110704	27.76188	1	adult	NG65	02/06/2022	KV.
Bufo bufo	Rosenska River, near Veselie Village	42.31371	27.61886	20	adult	NG58	03/06/2022	KV.
Bufo bufo	Diavolska River, near Primorsko	42.25889	27.73414	2	adult	NG67	05/06/2022	KV.
Bufotes viridis	Silistar	42,02332	28.00232	1	adult	NG85	02/07/2021	T.P.,I.M.,E.Y.
Bufotes viridis	Silistar	42.02340	28.00877	1	adult	NG85	31/07/2021	TP,EY.
Coronela austriaca	Bulgari Village	n/a	n/a	1	adult	NG65	11/06/2002	S.U.
Coronela austriaca	Kosti Village	n/a	n/a	1	adult	NG65	02/08/2002	S.U.
Coronela austriaca	Brodilovo Village	n/a	n/a	1	adult	NG75	17/08/2003	S.U.
Coronela austriaca	Varvara Village	n/a	n/a	1	adult	NG76	29/05/2004	S.U.
Coronela austriaca	roadkill on the road from Tsarevo to Arapya Beach	42,179169	27.835660	1	juv.	NG67	22/06/2004	IM.
Coronela austriaca	Ahtopol	n/a	n/a	1	adult	NG76	21/07/2005	S.U.
Coronela austriaca	Tsarevo	n/a	n/a	1	adult	NG76	11/06/2006	S.U.
Coronella austriaca	Malko Tarnovo	41.987346	27.567508	1	adult	NG44	22/05/2021	N.N., T.K.
Darevskia praticola	Marina Reka, near Bulgari Village	n/a	n/a	1	adult	NG66	13/07/2010	O.T.
Darevskia praticola	Brashlyan Village	42,0550825	27.4348859	2	adult	NG35	25/03/2017	I.T.
Darevskia praticola	Malko Tarnovo	41.987699	27.563758	2	adult	NG44	22/05/2021	NN, TK.
Darevskia praticola	Malko Tarnovo	41.987536	27.564022	1	adult	NG44	22/05/2021	N.N., T.K.
Darevskia praticola	Malko Tarnovo	41.987419	27.564014	1	adult	NG44	22/05/2021	NN, TK.
Darevskia praticola	Malko Tarnovo	41.987288	27.564347	3	adult	NG44	22/05/2021	N.N., T.K.
Darevskia praticola	Malko Tarnovo	41.987175	27.56452	3	adult	NG44	22/05/2021	N.N., T.K.
Darevskia praticola	Malko Tarnovo	41.988661	27.562469	1	juv.	NG44	22/05/2021	NN, TK.
Darevskia praticola	Malko Tarnovo	41.987114	27.567332	1 ♀	adult	NG44	22/05/2021	NN, TK.
Darevskia praticola	Malko Tarnovo	41.987517	27.568038	13	adult	NG44	22/05/2021	N.N., T.K.
Darevskia praticola	Malko Tarnovo	41.987517	27.568038	1	adult	NG44	22/05/2021	N.N., T.K.
Darevskia praticola	Malko Tarnovo	41.987256	27.571315	1	adult	NG44	22/05/2021	N.N., T.K.
Darevskia praticola	Malko Tarnovo	41.987577	27.574433	1	adult	NG44	22/05/2021	N.N., T.K.
Darevskia praticola	Malko Tarnovo	41.988676	27.576691	1	adult	NG44	22/05/2021	N.N., T.K.
Darevskia praticola	Malko Tarnovo	41.991511	27.576743	3	adult	NG44	22/05/2021	N.N., T.K.
Darevskia praticola	Malko Tarnovo	41.990814	27.577048	1	adult	NG44	22/05/2021	N.N., T.K.
Darevskia praticola	Malko Tarnovo	41.988418	27.570392	1	adult	NG44	22/05/2021	N.N., T.K.
Darevskia praticola	Malko Tarnovo	41.988024	27.568298	1	adult	NG44	22/05/2021	N.N., T.K.
Darevskia praticola	Stoilovo Village	42.06135	27.535735	1	subad.	NG45	23/05/2021	N.N., T.K.
Darevskia praticola	Stoilovo Village	42.060517	27.538194	1	juv.	NG45	23/05/2021	N.N., T.K.
Darevskia praticola	Sinemorets Village	42.049185	27.968507	1	adult	NG85	30/05/2021	NN,TK,PM
Darevskia praticola	Sinemorets Village	42.049394	27.968422	1	adult	NG85	30/05/2021	NN,TK,PM
Darevskia praticola	Sinemorets Village	42.046138	27.962165	1	adult	NG85	30/05/2021	NN,TK,PM
Darevskia praticola	Sinemorets Village	42,045712	27.962787	1	adult	NG85	30/05/2021	NN,TK,PM
Darevskia praticola	Sinemorets Village	42.04549	27.963279	4	adult	NG85	30/05/2021	NN,TK,PM
Darevskia praticola	Sinemorets Village	42.044626	27.964111	1	adult	NG85	30/05/2021	NN,TK,PM
Darevskia praticola	Sinemorets Village	42,043981	27.964225	1	adult	NG85	30/05/2021	NN,TK,PM
Darevskia praticola	Sinemorets Village	42.043189	27.96431	2	adult	NG85	30/05/2021	NN,TK,PM
Darevskia praticola	Sinemorets Village	42.04365	27.964648	2	adult	NG85	30/05/2021	NN,TK,PM
Darevskia praticola	Sinemorets Village	42.045459	27.96542	1	adult	NG85	30/05/2021	NN,TK,PM
Darevskia praticola	Sinemorets Village	42.046392	27.965128	5	adult	NG85	30/05/2021	NN,TK,PM
Darevskia praticola	Sinemorets Village	42.039246	27.942736	2	adult	NG85	30/05/2021	NN, TK, PM
Darevskia praticola	Sinemorets Village	42.038819	27.94238	4	adult	NG85	30/05/2021	NN,TK,PM
Darevskia praticola	Sinemorets Village	42,03837	27.942608	3	adult	NG85	30/05/2021	NN,TK,PM

Darevskia praticola	Sinemorets Village	42,038422	27.942986	1	juv.	NG85	30/05/2021	NN, TK, PM
Darevskia praticola	Sinemorets Village	42,038422	27.942986	5	adult	NG85	30/05/2021	NN, T.K, PM.
Darevskia praticola	Sinemorets Village	42.037276	27.941989	4	adult	NG85	30/05/2021	NN,TK,PM
Darevskia praticola	Sinemorets Village	42.037503	27.941486	6	adult	NG85	30/05/2021	NN,TK,PM
Darevskia praticola	Sinemorets Village	42,037785	27.941675	2	adult	NG85	30/05/2021	NN, T.K, P.M.
Darevskia praticola	Sinemorets Village near the mouth of Silistar	42.038367	27.941978	2	adult	NG85	30/05/2021	NN, TK, PM.
Darevskia praticola	River Tsarevo, base of University	42.021956	28.006137	1	subad	NG85	01/07/2021	IM
Dolichophis caspius	of Plovdiv	n/a	n/a	1	adult	NG66	10/06/2007	IM.
Dolichophis caspius	south of Arapya Beach	n/a	n/a	1	adult	NG67	07/06/2016	I.M.
Dolichophis caspius	forest near Popski Beach, Tsarevo	n/a	n/a	1	adult	NG67	30/06/2019	IM.
Dolichophis caspius	Sinemorets Village	42.047797	27.967377	1	adult	NG85	30/05/2021	N.N., T.K., P.M.
Dolichophis caspius	Sinemorets Village	42.047561	27.967256	1	adult	NG85	30/05/2021	N.N., T.K., P.M.
Dolichophis caspius	roadkill on the road from Tsarevo to Malko Tarnovo	n/a	n/a	2	adult	NG66	10/06/2021	I.M.
Dolichophis caspius	roadkill at 2-3 km north from Sinemorets Village	n/a	n/a	1	adult	NG75	12/06/2021	I.M.
Dolichophis caspius	roadkill, Burgas, Southern Industrial Zone	42,497881	27.456086	1	adult	NH30	13/06/2021	IM.
Dolichophis caspius	Varvara Village	42.110685	27.9136483	1	adult	NG76	16/04/2022	N.N., I.T.
Dolichophis caspius	Pevtich Area, near Brodilovo Village	42,088795	27.839652	1	adult	NG75	15/05/2022	M.R.
Dolichophis caspius	Ropotamo River, near Veselie Village	42.30989	27.62524	1	skin shed	NG58	04/06/2022	KV.
Elaphe sauromates	Atanasovsko ezero Lake, Burgas	n/a	n/a	1	adult	NH30	2002	S.U.
Elaphe sauromates	Vaya Lake, Burgas	n/a	n/a	1	adult	NH30	2002	S.U.
Elaphe sauromates	Poda	n/a	n/a	1	adult	NG39	2003	S.U.
Elaphe sauromates	Kraymorie Village	n/a	n/a	1	adult	NG39	2003	S.U.
Elaphe sauromates	Chernomorets Village	n/a	n/a	1	adult	NG59	2004	S.U.
Elaphe sauromates	Gradina Camp, Sozopol	n/a	n/a	1	adult	NG59	2004	S.U.
Elaphe sauromates	near the mouth of Ropotamo River	n/a	n/a	1	adult	NG68	2005	S.U.
Elaphe sauromates	AlepuSwamp	n/a	n/a	1	adult	NG59	2005	S.U.
Elaphe sauromates	ArkutinoSwamp	n/a	n/a	1	adult	NG58	2006	S.U.
Elaphe sauromates	Primorsko	n/a	n/a	1	adult	NG68	2006	S.U.
Elaphe sauromates	Lozenets Village	n/a	n/a	1	adult	NG67	2006	S.U.
Elaphe sauromates	near Arapya Beach	n/a	n/a	1	adult	NG67	2010	S.U.
Elaphe sauromates	Varvara Village	n/a	n/a	1	adult	NG76	2010	S.U.
Elaphe sauromates	Brodilovo Village	n/a	n/a	1	adult	NG75	2011	S.U.
Elaphe sauromates	Kondolovo Village	n/a	n/a	1	adult	NG56	2012	S.U.
Elaphe sauromates	Bulgari Village	n/a	n/a	1	adult	NG65	2013	S.U.
Elaphe sauromates	Kosti Village	n/a	n/a	1	adult	NG65	2014	S.U.
Elaphe sauromates	Ahtopol	n/a	n/a	1	adult	NG76	2015	S.U.
Elaphe sauromates	Malko Tarnovo	n/a	n/a	1	adult	NG44	2015 2018	S.U. S.U.
Elaphe sauromates Elaphe sauromates	Rezovo Village Mladozbko Villago	n/a 42146072	n/a 27.421222	1	adult	NG84		
Elaphe sauromates Elaphe sauromates	Mladezhko Village	42.146073	27.421322	1	adult	NG36	14/05/2016	N.N. OT
	Tsarevo roadkill between Lozenets	n/a	n/a	1	juv.	NG76	07/07/2019	O.T.
Elaphe sauromates	and Kiten Villages	n/a	n/a	1	adult	NG67	12/06/2021	IM.
Emysorbicularis	ArkutinoSwamp	n/a	n/a	1	adult	NG59	04/06/2005	IM.
Emysorbicularis	Gramatikovo Village	42.032507	27.636425	1	juv.	NG55	27/04/2014	N.N.
Emysorbicularis	small river flowing into the sea at Arapya Beach	n/a	n/a	>10	adult	NG67	24/06/2017	I.M.

Emys orbicularis	Sinemorets, Veleka river	42.062952	27.956376	4	adult	NG85	06/07/2019	D.D.
Emys orbicularis	Ahtopol	42.079009	27.960071	3	adult	NG76	29/05/2021	NN,TK,PM
Emys orbicularis	Ahtopol	42,078509	27.961306	3	adult	NG76	29/05/2021	NN,TK,PM
Emys orbicularis	Ahtopol	42,078509	27.961306	2	juv.	NG76	29/05/2021	N.N., T.K., P.M.
Emysorbicularis	roadkill near the bridge of Karaagach reka River (south of Lozenets)	n/a	n/a	1	juv.	NG67	10/06/2021	IM
Emysorbicularis	roadkill 2-3 km north of Primorsko Town	n/a	n/a	1	adult	NG68	03/07/2021	IM.
Emys orbicularis	roadkill 2-3 km north of Atia Village	n/a	n/a	1	subad.	NG49	03/07/2021	IM.
Emys orbicularis	Brodilovo Village	42.08204	27.86255	1	adult	NG75	01/08/2021	T.P.
Emys orbicularis	Brodilovo Village	42.08204	27.86285	2	subad.	NG75	01/08/2021	T.P.
Emys orbicularis	the mouth of Veleka River	42.060656	27.966117	1	adult	NG85	29/05/2022	M.R.
Emys orbicularis	Tsarevo	n/a	n/a	2	adult	NG76	03/06/2022	A.A.
Emysorbicularis	Ropotamo River, near Veselie Village	42.31024	27.6245	1	adult	NG58	03/06/2022	KV.
Emys orbicularis	Kiten Village	42.061713	27.960535	2	adult	NG67	26/06/2022	N.N.
Emys orbicularis	Kiten Village	42.061806	27.960264	2	juv.	NG67	26/06/2022	N.N.
Emys orbicularis	Kiten Village	42.062011	27.95965	1	adult	NG67	26/06/2022	N.N.
Emys orbicularis	Kiten Village	42.063637	27.954247	3	adult	NG67	26/06/2022	N.N.
Emys orbicularis	Kiten Village	42.064028	27.953023	1	adult	NG67	26/06/2022	N.N.
Emys orbicularis	Kiten Village	42,064099	27.948537	1	adult	NG67	26/06/2022	N.N.
Emys orbicularis	Kiten Village	42,062993	27.95576	1	adult	NG67	26/06/2022	N.N.
Emys orbicularis	Kiten Village	42,066047	27.970498	2	adult	NG67	26/06/2022	N.N.
Emys orbicularis	Silistar	42,024086	28.008963	1♂,1♀	adult	NG85	20/07/2022	IK.
Hyla orientalis	Arkutino Swamp	42.331577	27.725758	1	adult	NG59	04/06/2005	I.M.
Hyla orientalis	Ahtopol	n/a	n/a	1 3	adult	NG76	07/07/2022	IM.
Lacerta agilis	Brashlyan Village	42,0551801	27.4347189	1 3	adult	NG35	25/03/2017	LT.
Lacerta agilis Lacerta viridis	Brashlyan Village Tsarevo, mixed forest near the base of University of Plovdiv	42.0551801 42.170342	27.4347189 27.839567	1 ♂ 1	adult adult	NG35 NG66	25/03/2017 10/06/2007	IT. IM
-	Tsarevo, mixed forest near the base of University of			-				
Lacerta viridis	Tsarevo, mixed forest near the base of University of Plovdiv	42.170342	27.839567	1	adult	NG66	10/06/2007	IM.
Lacerta viridis Lacerta viridis	Tsarevo, mixed forest near the base of University of Plovdiv Brashlyan Village	42.170342 42.0551282	27.839567 27.4348506	1 13	adult adult	NG66 NG35	10/06/2007 25/03/2017	IM. IT.
Lacerta viridis Lacerta viridis Lacerta viridis	Tsarevo, mixed forest near the base of University of Plovdiv Brashlyan Village Brashlyan Village Tsarevo, cemetary Ropotamo Reserve, forest near the mouth of	42.170342 42.0551282 42.0546995	27.839567 27.4348506 27.4339949	1 13 1	adult adult juv.	NG66 NG35 NG35	10/06/2007 25/03/2017 25/03/2017	IM IT. IT.
Lacerta viridis Lacerta viridis Lacerta viridis Lacerta viridis	Tsarevo, mixed forest near the base of University of Plovdiv Brashlyan Village Brashlyan Village Tsarevo, cemetary Ropotamo Reserve, forest	42.170342 42.0551282 42.0546995 42.176378	27.839567 27.4348506 27.4339949 27.838529	1 13 1 1	adult adult juv. adult	NG66 NG35 NG35 NG66	10/06/2007 25/03/2017 25/03/2017 06/06/2017	IM. IT. IT. IM,OT.
Lacerta viridis Lacerta viridis Lacerta viridis Lacerta viridis Lacerta viridis	Tsarevo, mixed forest near the base of University of Plovdiv Brashlyan Village Brashlyan Village Tsarevo, cemetary Ropotamo Reserve, forest near the mouth of Ropotamo River Cape Korakya (north of	42170342 42.0551282 42.0546995 42.176378 n/a	27.839567 27.4348506 27.4339949 27.838529 n/a	1 13 1 1 1	adult adult juv. adult adult	NG66 NG35 NG35 NG66 NG68	10/06/2007 25/03/2017 25/03/2017 06/06/2017 27/06/2017	IM IT. IT. IM,OT. IM
Lacerta viridis Lacerta viridis Lacerta viridis Lacerta viridis Lacerta viridis Lacerta viridis	Tsarevo, mixed forest near the base of University of Plovdiv Brashlyan Village Brashlyan Village Tsarevo, cemetary Ropotamo Reserve, forest near the mouth of Ropotamo River Cape Korakya (north of Primorsko) Cape Korakya (north of	42170342 42.0551282 42.0546995 42.176378 n/a n/a	27.839567 27.4348506 27.4339949 27.838529 n/a n/a	1 13 1 1 1 1 1	adult adult juv. adult adult juv.	NG66 NG35 NG66 NG68 NG68	10/06/2007 25/03/2017 25/03/2017 06/06/2017 27/06/2017 27/06/2020	IM IT. IT. IM,OT. IM
Lacerta viridis Lacerta viridis Lacerta viridis Lacerta viridis Lacerta viridis Lacerta viridis Lacerta viridis	Tsarevo, mixed forest near the base of University of Plovdiv Brashlyan Village Brashlyan Village Tsarevo, cemetary Ropotamo Reserve, forest near the mouth of Ropotamo River Cape Korakya (north of Primorsko) Cape Korakya (north of Primorsko)	42.170342 42.0551282 42.0546995 42.176378 n/a n/a n/a	27,839567 27,4348506 27,4339949 27,838529 n/a n/a n/a	1 1♂ 1 1 1 1 1 1	adult adult juv. adult adult juv. adult	NG66 NG35 NG66 NG68 NG68 NG68	10/06/2007 25/03/2017 25/03/2017 06/06/2017 27/06/2017 27/06/2020 27/06/2020	IM. IT. IT. IM,OT. IM. IM. IM.
Lacerta viridis Lacerta viridis Lacerta viridis Lacerta viridis Lacerta viridis Lacerta viridis Lacerta viridis Lacerta viridis	Tsarevo, mixed forest near the base of University of Plovdiv Brashlyan Village Brashlyan Village Tsarevo, cemetary Ropotamo Reserve, forest near the mouth of Ropotamo River Cape Korakya (north of Primorsko) Cape Korakya (north of Primorsko) Malko Tarnovo	42.170342 42.0551282 42.0546995 42.176378 n/a n/a n/a 1/a 41.990438	27,839567 27,4348506 27,4339949 27,838529 n/a n/a n/a n/a n/a	1 1♂ 1 1 1 1 1 1 2 1	adult adult juv. adult adult juv. adult adult	NG66 NG35 NG66 NG68 NG68 NG68 NG68	10/06/2007 25/03/2017 25/03/2017 06/06/2017 27/06/2017 27/06/2020 27/06/2020 22/05/2021	IM. IT. IT. IM,OT. IM. IM. IM. IM.
Lacerta viridis Lacerta viridis Lacerta viridis Lacerta viridis Lacerta viridis Lacerta viridis Lacerta viridis Lacerta viridis Lacerta viridis	Tsarevo, mixed forest near the base of University of Plovdiv Brashlyan Village Brashlyan Village Tsarevo, cemetary Ropotamo Reserve, forest near the mouth of Ropotamo River Cape Korakya (north of Primorsko) Cape Korakya (north of Primorsko) Malko Tarnovo Malko Tarnovo	42.170342 42.0551282 42.0546995 42.176378 n/a n/a n/a 41.990438 41.989738	27.839567 27.4348506 27.4339949 27.838529 n/a n/a n/a 1/a 27.561781 27.560873	1 13 1 1 1 1 1 1 1 1 1 1 1	adult adult juv. adult adult juv. adult adult adult juv.	NG66 NG35 NG66 NG68 NG68 NG68 NG64 NG44	10/06/2007 25/03/2017 25/03/2017 06/06/2017 27/06/2017 27/06/2020 27/06/2020 22/05/2021 22/05/2021	IM. IT. IT. IM,OT. IM. IM. IM. NN,TK. NN,TK.
Lacerta viridis Lacerta viridis Lacerta viridis Lacerta viridis Lacerta viridis Lacerta viridis Lacerta viridis Lacerta viridis Lacerta viridis Lacerta viridis Lacerta viridis	Tsarevo, mixed forest near the base of University of Plovdiv Brashlyan Village Brashlyan Village Tsarevo, cemetary Ropotamo Reserve, forest near the mouth of Ropotamo River Cape Korakya (north of Primorsko) Cape Korakya (north of Primorsko) Malko Tarnovo Malko Tarnovo	42.170342 42.0551282 42.0546995 42.176378 n/a n/a n/a 41.990438 41.989738 41.989738	27,839567 27,4348506 27,4339949 27,838529 n/a n/a n/a 1/a 27,561781 27,560873 27,561698	1 1♂ 1 1 1 1 1♀ 1 1	adult adult juv. adult adult juv. adult adult juv. juv.	NG66 NG35 NG66 NG68 NG68 NG68 NG68 NG44 NG44	10/06/2007 25/03/2017 25/03/2017 06/06/2017 27/06/2017 27/06/2020 27/06/2020 22/05/2021 22/05/2021 22/05/2021	IM. IT. IT. IM,OT. IM. IM. IM. IM. NN,TK. NN,TK. NN,TK.
Lacerta viridis Lacerta viridis Lacerta viridis Lacerta viridis Lacerta viridis Lacerta viridis Lacerta viridis Lacerta viridis Lacerta viridis Lacerta viridis Lacerta viridis Lacerta viridis	Tsarevo, mixed forest near the base of University of Plovdiv Brashlyan Village Brashlyan Village Tsarevo, cemetary Ropotamo Reserve, forest near the mouth of Ropotamo River Cape Korakya (north of Primorsko) Cape Korakya (north of Primorsko) Malko Tarnovo Malko Tarnovo Malko Tarnovo	42.170342 42.0551282 42.0546995 42.176378 n/a n/a n/a 41.990438 41.989738 41.989734	27,839567 27,4348506 27,4339949 27,838529 n/a n/a n/a 1/a 1/a 1/a 1/a 1/561781 27,561698 27,561698 27,561698	1 13 1 1 1 1 1 1 1 1 1 1 1 1 1 1	adult adult juv. adult adult adult adult juv. juv. adult	NG66 NG35 NG66 NG68 NG68 NG68 NG68 NG44 NG44 NG44 NG44	10/06/2007 25/03/2017 25/03/2017 06/06/2017 27/06/2017 27/06/2020 27/06/2020 22/05/2021 22/05/2021 22/05/2021 22/05/2021	IM. IT. IT. IM,OT. IM. IM. IM. IM. NN,TK. NN,TK. NN,TK. NN,TK.
Lacerta viridis Lacerta viridis Lacerta viridis Lacerta viridis Lacerta viridis Lacerta viridis Lacerta viridis Lacerta viridis Lacerta viridis Lacerta viridis Lacerta viridis Lacerta viridis Lacerta viridis	Tsarevo, mixed forest near the base of University of Plovdiv Brashlyan Village Brashlyan Village Tsarevo, cemetary Ropotamo Reserve, forest near the mouth of Ropotamo River Cape Korakya (north of Primorsko) Cape Korakya (north of Primorsko) Malko Tarnovo Malko Tarnovo Malko Tarnovo Malko Tarnovo	42.170342 42.0551282 42.0546995 42.176378 n/a n/a n/a 41.990438 41.989738 41.989738 41.98951 41.989134 41.989134	27,839567 27,4348506 27,4339949 27,838529 n/a n/a 1/a 27,561781 27,560873 27,561698 27,562268 27,562268	1 1♂ 1 1 1 1 1 1 1 1 1 1 1 2	adult adult juv. adult adult juv. adult adult juv. adult adult	NG66 NG35 NG66 NG68 NG68 NG68 NG64 NG44 NG44 NG44 NG44	10/06/2007 25/03/2017 25/03/2017 06/06/2017 27/06/2017 27/06/2020 27/06/2020 22/05/2021 22/05/2021 22/05/2021 22/05/2021	IM. IT. IT. IM,OT. IM. IM. IM. IM. NN,TK. NN,TK. NN,TK. NN,TK.
Lacerta viridis Lacerta viridis Lacerta viridis Lacerta viridis Lacerta viridis Lacerta viridis Lacerta viridis Lacerta viridis Lacerta viridis Lacerta viridis Lacerta viridis Lacerta viridis Lacerta viridis Lacerta viridis	Tsarevo, mixed forest near the base of University of Plovdiv Brashlyan Village Brashlyan Village Tsarevo, cemetary Ropotamo Reserve, forest near the mouth of Ropotamo River Cape Korakya (north of Primorsko) Cape Korakya (north of Primorsko) Malko Tarnovo Malko Tarnovo Malko Tarnovo Malko Tarnovo Malko Tarnovo	42.170342 42.0551282 42.0546995 42.176378 n/a n/a n/a 41.990438 41.989738 41.989738 41.989134 41.988461 41.988461 41.988461	27,839567 27,4348506 27,4339949 27,838529 n/a n/a n/a 27,561781 27,560873 27,561698 27,562268 27,562268 27,562745 27,56293	1 1 ♂ 1 1 1 1 1 1 1 1 1 2 1 ♂	adult adult juv. adult adult juv. adult adult juv. adult adult adult	NG66 NG35 NG66 NG68 NG68 NG68 NG64 NG44 NG44 NG44 NG44 NG44	10/06/2007 25/03/2017 25/03/2017 06/06/2017 27/06/2017 27/06/2020 27/06/2020 22/05/2021 22/05/2021 22/05/2021 22/05/2021 22/05/2021 22/05/2021	IM. IT. IT. IM.OT. IM. IM. IM. NN,TK. NN,TK. NN,TK. NN,TK. NN,TK. NN,TK.
Lacerta viridis Lacerta viridis Lacerta viridis Lacerta viridis Lacerta viridis Lacerta viridis Lacerta viridis Lacerta viridis Lacerta viridis Lacerta viridis Lacerta viridis Lacerta viridis Lacerta viridis Lacerta viridis Lacerta viridis	Tsarevo, mixed forest near the base of University of Plovdiv Brashlyan Village Brashlyan Village Tsarevo, cemetary Ropotamo Reserve, forest near the mouth of Ropotamo River Cape Korakya (north of Primorsko) Cape Korakya (north of Primorsko) Malko Tarnovo Malko Tarnovo Malko Tarnovo Malko Tarnovo Malko Tarnovo Malko Tarnovo	42.170342 42.0551282 42.0546995 42.176378 n/a n/a n/a 41.990438 41.989738 41.989738 41.989734 41.989134 41.988171 41.988171	27,839567 27,4348506 27,4339949 27,838529 n/a n/a n/a 27,561781 27,560873 27,561698 27,56268 27,562268 27,562993 27,562993	1 1♂ 1 1 1 1 1 1 1 1 1 2 1♂ 1 2	adult adult juv. adult adult adult juv. adult adult adult adult	NG66 NG35 NG66 NG68 NG68 NG68 NG68 NG44 NG44 NG44 NG44 NG44 NG44 NG44	10/06/2007 25/03/2017 25/03/2017 06/06/2017 27/06/2017 27/06/2020 27/06/2020 22/05/2021 22/05/2021 22/05/2021 22/05/2021 22/05/2021 22/05/2021	IM IT. IT. IM,OT. IM IM IM IM IM NN,TK NN,TK NN,TK NN,TK NN,TK NN,TK
Lacerta viridis Lacerta viridis Lacerta viridis Lacerta viridis Lacerta viridis Lacerta viridis Lacerta viridis Lacerta viridis Lacerta viridis Lacerta viridis Lacerta viridis Lacerta viridis Lacerta viridis Lacerta viridis Lacerta viridis Lacerta viridis Lacerta viridis	Tsarevo, mixed forest near the base of University of Plovdiv Brashlyan Village Brashlyan Village Tsarevo, cemetary Ropotamo Reserve, forest near the mouth of Ropotamo River Cape Korakya (north of Primorsko) Cape Korakya (north of Primorsko) Malko Tarnovo Malko Tarnovo Malko Tarnovo Malko Tarnovo Malko Tarnovo Malko Tarnovo Malko Tarnovo Malko Tarnovo	42.170342 42.0551282 42.0546995 42.176378 n/a n/a 1/a 1/a 41.989738 41.989738 41.989738 41.989134 41.988171 41.988171 41.988171 41.987419	27,839567 27,4348506 27,4339949 27,838529 n/a n/a n/a 1/a 1/a 1/a 1/a 1/a 1/561781 27,561698 27,56268 27,56293 27,562993 27,564014	1 13 1 1 1 1 1 1 1 1 1 1 2 13 1♀ 4	adult adult juv. adult adult adult juv. adult adult adult adult adult adult	NG66 NG35 NG66 NG68 NG68 NG68 NG68 NG44 NG44 NG44 NG44 NG44 NG44 NG44	10/06/2007 25/03/2017 25/03/2017 06/06/2017 27/06/2020 27/06/2020 22/05/2021 22/05/2021 22/05/2021 22/05/2021 22/05/2021 22/05/2021 22/05/2021 22/05/2021	IM. IT. IT. IM,OT. IM. IM. IM. IM. IM. IM. NN,TK. NN,TK. NN,TK. NN,TK. NN,TK. NN,TK. NN,TK. NN,TK.
Lacerta viridis Lacerta viridis Lacerta viridis Lacerta viridis Lacerta viridis Lacerta viridis Lacerta viridis Lacerta viridis Lacerta viridis Lacerta viridis Lacerta viridis Lacerta viridis Lacerta viridis Lacerta viridis Lacerta viridis Lacerta viridis Lacerta viridis Lacerta viridis	Tsarevo, mixed forest near the base of University of Plovdiv Brashlyan Village Brashlyan Village Tsarevo, cemetary Ropotamo Reserve, forest near the mouth of Ropotamo River Cape Korakya (north of Primorsko) Cape Korakya (north of Primorsko) Malko Tarnovo Malko Tarnovo Malko Tarnovo Malko Tarnovo Malko Tarnovo Malko Tarnovo Malko Tarnovo Malko Tarnovo Malko Tarnovo	42.170342 42.0551282 42.0546995 42.176378 n/a n/a 1/a 41.990438 41.989738 41.989738 41.98951 41.989134 41.988461 41.988171 41.988171 41.988171 41.987419 41.987419	27,839567 27,4348506 27,4339949 27,838529 n/a n/a n/a 27,561781 27,560873 27,56268 27,562268 27,562268 27,56293 27,56293 27,564014 27,564014	1 13 1 1 1 1 1 1 1 1 1 1 2 13 1 2 12 4 1	adult adult juv. adult adult adult adult adult adult adult adult adult adult adult	NG66 NG35 NG66 NG68 NG68 NG68 NG64 NG44 NG44 NG44 NG44 NG44 NG44 NG44	10/06/2007 25/03/2017 25/03/2017 06/06/2017 27/06/2020 27/06/2020 22/05/2021 22/05/2021 22/05/2021 22/05/2021 22/05/2021 22/05/2021 22/05/2021 22/05/2021	IM. IT. IT. IM,O.T. IM. IM. IM. IM. IM. NN,TK. NN,TK. NN,TK. NN,TK. NN,TK. NN,TK. NN,TK. NN,TK. NN,TK.
Lacerta viridis Lacerta viridis Lacerta viridis Lacerta viridis Lacerta viridis Lacerta viridis Lacerta viridis Lacerta viridis Lacerta viridis Lacerta viridis Lacerta viridis Lacerta viridis Lacerta viridis Lacerta viridis Lacerta viridis Lacerta viridis Lacerta viridis Lacerta viridis Lacerta viridis	Tsarevo, mixed forest near the base of University of Plovdiv Brashlyan Village Brashlyan Village Tsarevo, cemetary Ropotamo Reserve, forest near the mouth of Ropotamo River Cape Korakya (north of Primorsko) Cape Korakya (north of Primorsko) Malko Tarnovo Malko	42.170342 42.0551282 42.0546995 42.176378 n/a n/a n/a 41.990438 41.989738 41.989738 41.989134 41.988151 41.988171 41.988171 41.988171 41.988171 41.987419 41.987419	27,839567 27,4348506 27,4339949 27,838529 n/a n/a n/a 27,561781 27,560873 27,56268 27,56268 27,562268 27,562268 27,56293 27,56293 27,564014 27,564014 27,564014	1 1 3 1 1 1 1 1 1 1 1 1 1 2 1 3 1 ♀ 4 1 2	adult adult juv. adult adult juv. adult adult adult adult adult adult adult adult adult	NG66 NG35 NG66 NG68 NG68 NG68 NG64 NG44 NG44 NG44 NG44 NG44 NG44 NG44	10/06/2007 25/03/2017 25/03/2017 06/06/2017 27/06/2017 27/06/2020 27/06/2020 22/05/2021 22/05/2021 22/05/2021 22/05/2021 22/05/2021 22/05/2021 22/05/2021 22/05/2021 22/05/2021	IM IT. IT. IM,OT. IM IM IM IM NN,TK NN,TK NN,TK NN,TK NN,TK NN,TK NN,TK NN,TK NN,TK NN,TK NN,TK
Lacerta viridis Lacerta viridis Lacerta viridis Lacerta viridis Lacerta viridis Lacerta viridis Lacerta viridis Lacerta viridis Lacerta viridis Lacerta viridis Lacerta viridis Lacerta viridis Lacerta viridis Lacerta viridis Lacerta viridis Lacerta viridis Lacerta viridis Lacerta viridis Lacerta viridis Lacerta viridis	Tsarevo, mixed forest near the base of University of Plovdiv Brashlyan Village Brashlyan Village Tsarevo, cemetary Ropotamo Reserve, forest near the mouth of Ropotamo River Cape Korakya (north of Primorsko) Cape Korakya (north of Primorsko) Malko Tamovo Malko 42 42.0551282 42.0546995 42.176378 n/a n/a n/a 41.990438 41.989738 41.989738 41.989738 41.989734 41.988171 41.988171 41.988171 41.988171 41.988171 41.987149 41.987288	27,839567 27,4348506 27,4339949 27,838529 n/a n/a n/a 27,561781 27,560873 27,561698 27,562983 27,562993 27,562993 27,564014 27,564014 27,564347 27,564347	1 1 3 1 1 1 1 1 1 1 1 1 2 1 3 1 2 4 1 2 3	adult adult juv. adult adult adult adult adult adult adult adult adult adult adult adult	NG66 NG35 NG66 NG68 NG68 NG68 NG64 NG44 NG44 NG44 NG44 NG44 NG44 NG44	10/06/2007 25/03/2017 25/03/2017 06/06/2017 27/06/2010 27/06/2020 27/06/2020 22/05/2021 22/05/2021 22/05/2021 22/05/2021 22/05/2021 22/05/2021 22/05/2021 22/05/2021 22/05/2021	IM. IT. IT. IM,OT. IM. IM. IM. IM. IM. NN,TK. NN,TK. NN,TK. NN,TK. NN,TK. NN,TK. NN,TK. NN,TK. NN,TK. NN,TK. NN,TK. NN,TK.	

Lacerta viridis	Malko Tarnovo	41,987255	27.562675	1 3	adult	NG44	22/05/2021	N.N., T.K.
Lacerta viridis	Malko Tarnovo	41.988661	27.562469	2	adult	NG44	22/05/2021	N.N., T.K.
Lacerta viridis	Malko Tarnovo	41.989011	27.562311	3	juv.	NG44	22/05/2021	N.N., T.K.
Lacerta viridis	Malko Tarnovo	41.989253	27.562062	13	adult	NG44	22/05/2021	N.N., T.K.
Lacerta viridis	Malko Tarnovo	41.989253	27.562062	1 ♀	adult	NG44	22/05/2021	N.N., T.K.
Lacerta viridis	Malko Tarnovo	41,98686	27.566713	1	juv.	NG44	22/05/2021	N.N., T.K.
Lacerta viridis	Malko Tarnovo	41,987114	27.567332	1 ♀	adult	NG44	22/05/2021	N.N., T.K.
Lacerta viridis	Malko Tarnovo	41,987769	27.568467	1	juv.	NG44	22/05/2021	N.N., T.K.
Lacerta viridis	Malko Tarnovo	41,987769	27.568467	1	adult	NG44	22/05/2021	N.N., T.K.
Lacerta viridis	Malko Tarnovo	41.987707	27.570202	3	juv.	NG44	22/05/2021	N.N., T.K.
Lacerta viridis	Malko Tarnovo	41.987707	27.570202	1 ♀	adult	NG44	22/05/2021	N.N., T.K.
Lacerta viridis	Malko Tarnovo	41.987256	27.571315	2	juv.	NG44	22/05/2021	NN, T.K.
Lacerta viridis	Malko Tarnovo	41.98725	27.571579	1 ♀	adult	NG44	22/05/2021	N.N., T.K.
Lacerta viridis	Malko Tarnovo	41.98725	27.571579	13	adult	NG44	22/05/2021	N.N., T.K.
Lacerta viridis	Malko Tarnovo	41.987176	27.572031	1	juv.	NG44	22/05/2021	N.N., T.K.
Lacerta viridis	Malko Tarnovo	41,986693	27.573015	1 3	adult	NG44	22/05/2021	N.N., T.K.
Lacerta viridis	Malko Tarnovo	41,987577	27.574433	1 ♀	adult	NG44	22/05/2021	N.N., T.K.
Lacerta viridis	Malko Tarnovo	41.988458	27.575422	2 <i></i> ⊰s	adult	NG44	22/05/2021	N.N., T.K.
Lacerta viridis	Malko Tarnovo	41.988439	27.576453	1 3	adult	NG44	22/05/2021	N.N., T.K.
Lacerta viridis	Malko Tarnovo	41.991302	27.57712	6	juv.	NG44	22/05/2021	N.N., T.K.
Lacerta viridis	Malko Tarnovo	41.991835	27.576581	2	juv.	NG44	22/05/2021	N.N., T.K.
Lacerta viridis	Malko Tarnovo	41.992506	27.576629	1 ♀	adult	NG44	22/05/2021	N.N., T.K.
Lacerta viridis	Malko Tarnovo	41.992506	27.576629	1 3	adult	NG44	22/05/2021	N.N., T.K.
Lacerta viridis	Malko Tarnovo	41.990814	27.577048	2 ⊊s	adult	NG44	22/05/2021	N.N., T.K.
Lacerta viridis	Malko Tarnovo	41,990814	27.577048	1 3	adult	NG44	22/05/2021	NN, T.K.
Lacerta viridis	Malko Tarnovo	41,991103	27.575185	2 <i>3</i> s	adult	NG44	22/05/2021	NN, T.K.
Lacerta viridis	Malko Tarnovo	41,986994	27,573769	13	adult	NG44	22/05/2021	N.N., T.K.
Lacerta viridis	Malko Tarnovo	41.988418	27.570392	3	adult	NG44	22/05/2021	NN, TK.
Lacerta viridis	Malko Tarnovo	41.988418	27.570392	1 3	adult	NG44	22/05/2021	NN, TK.
Lacerta viridis	Malko Tarnovo	41.988583	27.569504	1 3	adult	NG44	22/05/2021	NN, TK.
Lacerta viridis	Stoilovo Village	42.062077	27.531951	1 3	adult	NG45	23/05/2021	N.N., T.K.
Lacerta viridis	Stoilovo Village	42.058359	27.529437	1	juv.	NG45	23/05/2021	NN, TK.
Lacerta viridis	Varvara Village	42.110586	27.91371	1	juv.	NG76	29/05/2021	NN,TK,PM
Lacerta viridis	Ahtopol	42.101526	27.926892	13	adult	NG76	29/05/2021	N.N., T.K., P.M.
Lacerta viridis	Ahtopol	42.10174	27.924671	10	adult	NG76	29/05/2021	N.N., T.K., P.M.
Lacerta viridis	Ahtopol	42,10144	27.924997	1	adult	NG76	29/05/2021	N.N., T.K., P.M.
Lacerta viridis	Ahtopol	42.101254	27.925189	2⊰s	adult	NG76	29/05/2021	N.N., T.K., P.M.
Lacerta viridis	Ahtopol	42,099772	27.933127	10	adult	NG76	29/05/2021	N.N., T.K., P.M.
Lacerta viridis	Ahtopol	42.099372	27.933277	1	juv.	NG76	29/05/2021	N.N., T.K., P.M.
Lacerta viridis	Ahtopol	42.101777	27.934776	1	juv.	NG76	29/05/2021	N.N., T.K., P.M.
Lacerta viridis	Ahtopol	42.078396	27.960861	13	adult	NG76	29/05/2021	N.N., T.K., P.M.
Lacerta viridis	Ahtopol	42.078039	27.960468	1	juv.	NG76	29/05/2021	N.N., T.K., P.M.
Lacerta viridis	Sinemorets Village	42.049707	27.98134	1	adult	NG85	29/05/2021	N.N.,T.K.,P.M.
Lacerta viridis	Sinemorets Village	42,051699	27.968225	1	juv.	NG85	30/05/2021	NN,TK,PM
Lacerta viridis	Sinemorets Village	42,050996	27.967909	1	adult	NG85	30/05/2021	NN,TK,PM
Lacerta viridis	Sinemorets Village	42.049918	27.968034	1	juv.	NG85	30/05/2021	NN,TK,PM
Lacerta viridis	Sinemorets Village	42.048433	27.96808	12	adult	NG85	30/05/2021	NN, T.K., PM
Lacerta viridis	Sinemorets Village	42.047869	27.968395	2	juv.	NG85	30/05/2021	NN, TK, PM
Lacerta viridis	Sinemorets Village	42.049185	27.968507	_ 2⊰s	adult	NG85	30/05/2021	NN, T.K., PM
Lacerta viridis	Sinemorets Village	42.049546	27.968124	-05 1	adult	NG85	30/05/2021	NN, TK, PM
Lacerta viridis	Sinemorets Village	42.045712	27.962787	2⊰s	adult	NG85	30/05/2021	NN,TK,PM
				02			,,	, , ,

Lacerta viridis	Sinemorets Village	42.045712	27.962787	19	adult	NG85	30/05/2021	NN,TK,PM
Lacerta viridis	Sinemorets Village	42.044626	27.964111	19	adult	NG85	30/05/2021	N.N., T.K., P.M.
Lacerta viridis	Sinemorets Village	42.043775	27.964028	13	adult	NG85	30/05/2021	N.N., T.K., P.M.
Lacerta viridis	Sinemorets Village	42.043189	27.96431	2	adult	NG85	30/05/2021	N.N., T.K., P.M.
Lacerta viridis	Sinemorets Village	42.043189	27.96431	1	juv.	NG85	30/05/2021	N.N., T.K., P.M.
Lacerta viridis	Sinemorets Village	42.043189	27.96431	1	subad.	NG85	30/05/2021	N.N., T.K., P.M.
Lacerta viridis	Sinemorets Village	42.04365	27.964648	19	adult	NG85	30/05/2021	N.N., T.K., P.M.
Lacerta viridis	Sinemorets Village	42.04365	27.964648	1_{\circ}	adult	NG85	30/05/2021	N.N.,T.K.,P.M.
Lacerta viridis	Sinemorets Village	42.045459	27.96542	1	adult	NG85	30/05/2021	N.N.,T.K.,P.M.
Lacerta viridis	Sinemorets Village	42.045459	27.96542	2	juv.	NG85	30/05/2021	N.N.,T.K.,P.M.
Lacerta viridis	Sinemorets Village	42.046392	27.965128	13	adult	NG85	30/05/2021	NN,TK,PM
Lacerta viridis	Sinemorets Village	42.048275	27.964587	1	adult	NG85	30/05/2021	N.N.,T.K.,P.M.
Lacerta viridis	Sinemorets Village	42.048122	27.963898	1	juv.	NG85	30/05/2021	N.N.,T.K.,P.M.
Lacerta viridis	Sinemorets Village	42.04029	27.943453	1	adult	NG85	30/05/2021	NN,,TK,,PM
Lacerta viridis	Sinemorets Village	42,038819	27.94238	1	juv.	NG85	30/05/2021	NN,,TK,,PM
Lacerta viridis	Sinemorets Village	42.03837	27.942608	1	juv.	NG85	30/05/2021	NN,,TK,,PM
Lacerta viridis	Sinemorets Village	42,037785	27.941675	13	adult	NG85	30/05/2021	N.N., T.K., P.M.
Lacerta viridis	Silistar	42,022539	28.002664	1	adult	NG85	03/06/2021	I.M.
Lacerta viridis	"St. Paleyntemon" Chapel, near Brodilovo Village	42.041396	27.434017	1	adult	NG75	13/05/2022	MR
Lissotriton vulgaris	Varvara Village	42,125938	27.897653	1	adult	NG76	24/04/2016	MR.
Malpolon insignitus	Razvaya River, near	n/a	n/a	1	adult	NG54	12/06/2001	S.U.
, ,	Slivarovo Village Gogovo Area, Brashlyan							
Malpolon insignitus	Village	n/a	n/a	1	adult	NG35	18/07/2004	S.U.
Malpolon insignitus	Bulgari Village	n/a	n/a	1	adult	NG66	24/08/2011	O.T.
Malpolon insignitus	Stoilovo Village	42.068651	27.523996	1	adult	NG45	23/05/2021	N.N., T.K.
Malpolon insignitus	Stoilovo Village	42,069519	27.524698	1	adult	NG45	23/05/2021	N.N., T.K.
Malpolon insignitus	Sinemorets Village	42.05139	27.987954	1	adult	NG85	29/05/2021	NN,TK,PM
Malpolon insignitus	Sinemorets Village	42,050602	27.96794	2	adult	NG85	30/05/2021	NN, TK, PM
Mauremys rivulata	Brodilovo Village	42.08139	27.860650	1	adult	NG75	01/08/2021	T.P.
Maurennys rivulata	Kiten Village	42,060321	27.963666	1	adult	NG67	26/06/2022	N.N.
Maurennys rivulata	Kiten Village	42.060843	27.962658	1	adult	NG67	26/06/2022	N.N.
Maurennys rivulata	Kiten Village	42.062011	27.95965	1	adult	NG67	26/06/2022	N.N.
Maurennys rivulata	Kiten Village	42,062286	27.958566	1	adult	NG67	26/06/2022	N.N.
Maurennys rivulata	Kiten Village	42.064028	27.953023	2	subad.	NG67	26/06/2022	N.N.
Maurennys rivulata	Kiten Village	42.063279	27.942906	1	adult	NG67	26/06/2022	N.N.
Maurennys rivulata	Kiten Village	42,062429	27.941838	1	adult	NG67	26/06/2022	N.N.
Maurennys rivulata	Kiten Village	42,0618	27.941202	1	subad.	NG67	26/06/2022	N.N.
Mauremys rivulata	Kiten Village	42.061031	27.939355	1	adult	NG67	26/06/2022	N.N.
Maurennys rivulata	Kiten Village	42,06341	27.943587	1	subad.	NG67	26/06/2022	N.N.
Mauremys rivulata	Kiten Village	42.064297	27.94654	1	adult	NG67	26/06/2022	N.N.
Mauremys rivulata	Kiten Village	42.063703	27.953801	1	adult	NG67	26/06/2022	N.N.
Maurennys rivulata	Kiten Village	42,062993	27.95576	2	adult	NG67	26/06/2022	N.N.
Maurennys rivulata	Kiten Village	42,063026	27.967606	1	adult	NG67	26/06/2022	N.N.
Mauremys rivulata	Kiten Village	42.060777	27.966275	1	adult	NG67	26/06/2022	N.N.
Maurennys rivulata Maurennys rivulata	Ustieto na Nakovo dere,	42.060777 42.101496	27.966275 27.924689	1 1♂,1♀	adult adult	NG67 NG76	26/06/2022 05/07/2022	N.N. I.K.
	0							
Mauremys rivulata	Ustieto na Nakovo dere, Ahtopol	42.101496	27.924689	1 ∂, 1♀	adult	NG76	05/07/2022	IK.
Maurernys rivulata Maurernys rivulata	Ustieto na Nakovo dere, Ahtopol Silistar	42.101496 42.024086	27.924689 28.008963	1♂,1♀ 1♂,1♀	adult adult	NG76 NG85	05/07/2022 20/07/2022	IK. IK.

Natrix natrix	Ropotamo Reserve, the mouth of Ropotamo River	n/a	n/a	1	adult	NG68	05/06/2012	I.M.
Natrix natrix	small river flowing into the sea at Arapya Beach	n/a	n/a	>10	adult	NG67	24/06/2017	I.M.
Natrix natrix	Malko Tarnovo	42.013153	27.505863	1	adult	NG44	22/05/2021	N.N., T.K.
Natrix natrix	mouth of small creek south of Ahtopol	n/a	n/a	1	subad.	NG76	09/06/2021	IM.
Natrix natrix	mouth of Veleka River	n/a	n/a	1	juv.	NG85	01/07/2021	I.M.
Natrix natrix	Silistar	42.02354	28.00364	1	adult	NG85	02/07/2021	T.P.,I.M.,E.Y.
Natrix natrix	Silistar River	n/a	n/a	1	adult	NG85	02/07/2021	I.M.
Natrix natrix	Silistar	42.02391	28.00876	1	adult	NG85	31/07/2021	T.P.,E.Y.
Natrix tessellata	ArkutinoSwamp	n/a	n/a	1	adult	NG59	04/06/2005	I.M.
Natrix tessellata	Ropotamo Reserve, the mouth of Ropotamo River	n/a	n/a	1	adult	NG68	05/06/2012	IM.
Natrix tessellata	small river flowing into the sea at Arapya Beach	n/a	n/a	>10	adult	NG67	24/06/2017	IM.
Natrix tessellata	Popski Beach, Tsarevo	n/a	n/a	1	adult	NG67	30/06/2019	I.M.
Natrix tessellata	Poda	42.44312548 19452	27.46853403 74708	1	adult	NG39	04/07/2019	D.D.
Natrix tessellata	Tsarevo	42,179473	27.845243	1	adult	NG76	06/07/2019	D.D.
Natrix tessellata	Tsarevo	n/a	n/a	1	adult	NG76	08/07/2019	O.T.
Natrix tessellata	rocky beach north of Rezovo Village	n/a	n/a	1	adult	NG84	29/06/2020	IM.
Natrix tessellata	Ahtopol	42,078244	27.961091	1	adult	NG76	29/05/2021	N.N., T.K., P.M.
Natrix tessellata	mouth of small creek in Ahtopol (central beach)	n/a	n/a	2	subad.	NG76	08/06/2021	IM.
Natrix tessellata	roadkill on dirt road near the beach of Silistar	42.023612	28.007087	1	adult	NG85	01/07/2021	IM.
Natrix tessellata	mouth of Veleka River	n/a	n/a	2	adult	NG85	01/07/2021	I.M.
Natrix tessellata	Silistar	42.02224	28.00416	1	adult	NG85	02/07/2021	T.P.,I.M.,E.Y.
Natrix tessellata	Silistar	42.02163	28.00601	1	adult	NG85	31/07/2021	T.P.,E.Y.
Natrix tessellata	Arkutino Swamp	n/a	n/a	1	adult	NG58	02/06/2022	A.A.
Natrix tessellata	a rver at Arapia Beach	n/a	n/a	1	adult	NG67	02/06/2022	A.A.
Natrix tessellata	Rosenska River, near Veselie Village	42.31371	27.61886	1	adult	NG58	03/06/2022	KV.
Pelophylax ridibundus	Ropotamo Reserve, the mouth of Ropotamo River	n/a	n/a	>10	adult	NG68	05/06/2012	IM.
Pelophylax ridibundus	near St. Paraskeva Beach (north of Primorsko)	42,320752	27.771227	1	adult	NG68	28/07/2014	IM.
Pelophylax ridibundus	small river flowing into the sea at Arapya Beach	n/a	n/a	>10	adult	NG67	24/06/2017	I.M.
Pelophylax ridibundus	the river in Mladezko Village	n/a	n/a	>10	adult	NG36	30/06/2020	I.M.
Pelophylax ridibundus	mouth of Veleka River	n/a	n/a	>10	adult	NG85	01/06/2021	IM,TP.
Pelophylax ridibundus	mouth of small creek north of Varvara Village	n/a	n/a	>10	adult	NG76	01/06/2021	IM,TP.
Pelophylax ridibundus	mouth of small creek at Delfin Camping site	n/a	n/a	>10	adult	NG76	01/06/2021	IM, T.P.
Pelophylax ridibundus	mouth of small creek in Ahtopol	n/a	n/a	>10	adult	NG76	01/06/2021	IM,TP.
Pelophylax ridibundus	mouth of Silistar River	n/a	n/a	>10	adult	NG85	01/06/2021	IM,TP.
Pelophylax ridibundus	mouth of small creek in Ahtopol (central beach)	n/a	n/a	>10	adult	NG76	08/06/2021	I.M.
Pelophylax ridibundus	Silistar River	n/a	n/a	>10	adult	NG85	01/07/2021	I.M.
Pelophylax ridibundus	mouth of Veleka River	n/a	n/a	>10	adult	NG85	01/07/2021	I.M.
Pelophylax ridibundus	Rosenska River, near Veselie Village	42.31182	27.6214	3	adult	NG58	03/06/2022	K.V.
Pelophylax ridibundus	Ropotamo River, near Veselie Village	42.31024	27.6245	1	adult	NG58	03/06/2022	K.V.
Pelophylax ridibundus	Veleka River (the bridge), Sinemorets Village	42,06345	27.96863	1	adult	NG85	06/06/2022	KV.

Pelophylax ridibundus	Arkutino Swamp	n/a	n/a	>10	adult	NG59	12/07/2022	I.M.
Pelophylax sp.	Stoilovo Village	42.060532	27.537955	15	adult	NG45	23/05/2021	N.N.,T.K.
Pelophylax sp.	Stoilovo Village	42.060983	27.54031	15	adult	NG45	23/05/2021	N.N.,T.K.
Pelophylax sp.	Varvara Village	42.111081	27.912769	50	adult	NG76	29/05/2021	N.N.,T.K.,P.M.
Pelophylax sp.	Varvara Village	42.111055	27.907549	15	adult	NG76	29/05/2021	N.N.,T.K.,P.M.
Pelophylax sp.	Ahtopol	42.10246	27.924446	15	adult	NG76	29/05/2021	N.N.,T.K.,P.M.
Pelophylax sp.	Ahtopol	42,10174	27.924671	50	adult	NG76	29/05/2021	N.N., T.K., P.M.
Pelophylax sp.	Ahtopol	42,101916	27.933661	1	subad.	NG76	29/05/2021	N.N., T.K., P.M.
Pelophylax sp.	Ahtopol	42.078509	27.961306	30	adult	NG76	29/05/2021	N.N., T.K., P.M.
Pelophylax sp.	Ahtopol	42.078509	27.961306	15	juv.	NG76	29/05/2021	N.N.,T.K.,P.M.
Pelophylax sp.	Sinemorets Village	42.052924	27.983833	8	adult	NG85	29/05/2021	N.N.,T.K.,P.M.
Pelophylax sp.	Sinemorets Village	42.049707	27.98134	1	adult	NG85	29/05/2021	N.N.,T.K.,P.M.
Pelophylax sp.	Sinemorets Village	42.063268	27.980043	5	adult	NG85	29/05/2021	N.N.,T.K.,P.M.
Pelophylax sp.	Sinemorets Village	42,065147	27.97557	3	adult	NG85	30/05/2021	NN,TK,PM
Pelophylax sp.	Sinemorets Village	42,047249	27.964868	15	adult	NG85	30/05/2021	NN,TK,PM
Pelophylax sp.	Sinemorets Village	42.047639	27.964689	2	adult	NG85	30/05/2021	NN,TK,PM
Podarcis erhardii	Varvara Village	42,111081	27.912769	1	adult	NG76	29/05/2021	NN,TK,PM
Podarcis erhardii	Varvara Village	42,1124421	27.913205	3	adult	NG76	16/04/2022	N.N.,IT.
Podarcis erhardii	Varvara Village	42,110685	27.9136483	1 ♀	adult	NG76	16/04/2022	N.N.,IT.
Podarcis muralis	Silistar	n/a	n/a	1	adult	NG85	04/08/2012	IM.
Podarcis muralis	Malko Tarnovo	, 41.979783	, 27.524801	1	adult	NG44	04/06/2018	MR.
Podarcis muralis	rocks near the mouth of Veleka River	n/a	n/a	1	adult	NG85	14/09/2019	IM.
Podarcis muralis	near Mladezko Village	n/a	n/a	1	adult	NG36	30/06/2020	IM.
Podarcis muralis	NM "Kamenna byrchia", near Malko Tarnovo	42.008723	27.590059	1	adult	NG44	06/09/2020	IM.
Podarcis muralis	Malko Tarnovo	41.986271	27.562585	2	adult	NG44	22/05/2021	N.N.,T.K.
Podarcis muralis	Malko Tarnovo	41.98686	27.566713	1	adult	NG44	22/05/2021	N.N.,T.K.
Podarcis muralis	Malko Tarnovo	41.986751	27.573251	1	adult	NG44	22/05/2021	NN,TK
Podarcis muralis	Stoilovo Village	42.062034	27.530102	1	adult	NG45	23/05/2021	N.N., T.K.
Podarcis muralis	Stoilovo Village	42.061817	27.541052	1	adult	NG45	23/05/2021	N.N., T.K.
Podarcis muralis	Stoilovo Village	42,053624	27,52741	1	adult	NG45	23/05/2021	N.N., T.K.
Podarcis muralis	Ahtopol	42.078509	27.961306	6	adult	NG76	29/05/2021	N.N., T.K., P.M.
Podarcis muralis	Ahtopol	42.078064	27.961642	2	adult	NG76	29/05/2021	N.N., T.K., P.M.
Podarcis muralis	Ahtopol	42.078244	27.961091	1	adult	NG76	29/05/2021	N.N., T.K., P.M.
Podarcis muralis	Sinemorets Village	42,045459	27.96542	3	adult	NG85	30/05/2021	NN, TK, PM
Podarcis muralis	Sinemorets Village	42.038441	27.942905	4	adult	NG85	30/05/2021	NN,TK,PM
Podarcis muralis	Sinemorets Village	42,037276	27.941989	1	adult	NG85	30/05/2021	NN,TK,PM
	"St. Paleyntemon" Chapel,							
Podarcis muralis	near Brodilovo Village	42,041396	27.434017	1	adult	NG75	23/05/2022	M.R.
Podarcis muralis	"St. Paleyntemon" Chapel, near Brodilovo Village	42,041799	27.433896	2	adult	NG75	24/06/2022	MR.
Podarcis tauricus	Stoilovo Village	42.061351	27.53336	1 ♀	adult	NG45	23/05/2021	NN, TK.
Podarcis tauricus	Sinemorets Village	42.040734	27.944887	2	adult	NG85	30/05/2021	NN,TK,PM
Podarcis tauricus	Ropotamo Reserve, forest near the mouth of Ropotamo River	n/a	n/a	1	adult	NG68	27/06/2017	IM
Podarcis tauricus	Ropotamo River Popski Beach, Tsarevo	n/a	n/a	1	adult	NG67	30/06/2019	IM.
Podarcis tauricus	Arkutino Beach	42.326340	27.737183	1	juv.	NG58	05/07/2019	D.D.
Psedopus apodus	Primorsko	42.520040 n/a	n/a	1	adult	NG68	25/04/2008	D.D. O.T.
Psedopus apodus	Tsarevo, base of University of Ploydiv	n/a	n/a	1	adult	NG66	04/08/2008	IM.
Psedopus apodus	Arkutino Beach	n/a	n/a	1	adult	NG59	05/06/2012	IM.
Psedopus apodus	south of Arapya Beach	n/a	n/a	1	adult	NG67	07/06/2012	IM.
- carepio aponno	source i suppresent	iyu	iyu	-	andit	1100/	07092010	A41.7 A4

Psedopus apodus	Tsarevo, cemetary	42.176378	27.838529	1	adult	NG66	06/06/2017	I.M.,O.T.
Psedopus apodus	Ropotamo Reserve, dunes near the mouth of	n/a	n/a	1	adult	NG68	27/06/2017	I.M.
Deedowne gwodne	Ropotamo River Tsarevo	m/a	m/a	1	adult	NIC76	00/07/2010	O.T.
Psedopus apodus Psedopus apodus	Silistar	n/a 42.022539	n/a 28.002664	2	adult	NG76 NG85	08/07/2019 03/06/2021	0.1. IM.
r seuopus upouus	roadkill near the bridge of	42022559	20.002004	2	auuu	INGOD	0300/2021	1.101.
Psedopus apodus	Diavolska reka River (south of Primorsko Town)	n/a	n/a	1	adult	NG67	08/06/2021	IM.
Psedopus apodus	Izvorska Reka River	42,3568	27.46368	1	adult	NG39	03/06/2022	K.V.
Pseudopus apodus	Tsarevo	42,175770	27.843347	1	adult	NG76	06/07/2019	D.D.
Pseudopus apodus	Sinemorets Village	42.050813	27.982408	1	adult	NG85	29/05/2021	N.N.,T.K.,P.M.
Pseudopus apodus	Sinemorets Village	42.050438	27.98997	1	adult	NG85	29/05/2021	N.N.,T.K.,P.M.
Pseudopus apodus	Sinemorets Village	42.049938	27.989412	1	adult	NG85	29/05/2021	N.N.,T.K.,P.M.
Pseudopus apodus	Sinemorets Village	42.050965	27.988589	2	adult	NG85	29/05/2021	N.N.,T.K.,P.M.
Pseudopus apodus	Sinemorets Village	42.05139	27.987954	1	adult	NG85	29/05/2021	N.N.,T.K.,P.M.
Pseudopus apodus	Sinemorets Village	42.047666	27.967656	13	adult	NG85	30/05/2021	N.N., T.K., P.M.
Pseudopus apodus	Sinemorets Village	42.047797	27.967377	2	adult	NG85	30/05/2021	N.N., T.K., P.M.
Pseudopus apodus	Sinemorets Village	42.051858	27.96846	1	adult	NG85	30/05/2021	N.N., T.K., P.M.
Pseudopus apodus	Varvara Village	42.1126167	27.9132617	13	adult	NG76	16/04/2022	N.N., I.T.
Pseudopus apodus	Varvara Village	42.1106564	27.9136559	2	adult	NG76	16/04/2022	N.N., I.T.
Rana dalmatina	Ropotamo Reserve, forest near the mouth of	n/a	n/a	1	adult	NG68	02/08/2011	I.M.
	Ropotamo River							
Rana dalmatina	Marina Reka	42,109946	27.757414	1	adult	NG65	07/07/2019	D.D.
Rana dalmatina	near the mouth of Silistar River	42,021888	28.007001	1	adult	NG85	01/07/2021	I.M.
Rana dalmatina	Silistar	42,02223	28.00677	1	adult	NG85	02/07/2021	T.P., I.M., EY.
Rana dalmatina	Denals Issan Villages	10 00 01 00						
капа аатапта	Brashlyan Village	42.036123	27.427030	1	adult	NG35	24/06/2022	M.R.
Testudo graeca	forest near the bridge of Ropotamo River	n/a	n/a	1	adult juv.	NG58	24/06/2022 02/08/2011	LM.
	forest near the bridge of Ropotamo River Varvara Village							
Testudo graeca	forest near the bridge of Ropotamo River Varvara Village Ropotamo Reserve, dunes near the mouth of	n/a	n/a	1	juv.	NG58	02/08/2011	LM.
Testudo graeca Testudo graeca	forest near the bridge of Ropotamo River Varvara Village Ropotamo Reserve, dunes	n⁄a 42.120412	n/a 27 <i>8</i> 66764	1 1	juv. adult	NG58 NG76	02/08/2011 27/05/2015	IM. MR.
Testudo graeca Testudo graeca Testudo graeca	forest near the bridge of Ropotamo River Varvara Village Ropotamo Reserve, dunes near the mouth of Ropotamo River	n/a 42120412 n/a	n/a 27.866764 n/a	1 1 1	juv. adult adult	NG58 NG76 NG68	02/08/2011 27/05/2015 27/06/2017	IM MR. IM
Testudo graeca Testudo graeca Testudo graeca Testudo graeca	forest near the bridge of Ropotamo River Varvara Village Ropotamo Reserve, dunes near the mouth of Ropotamo River near Brashlyan Village	n/a 42.120412 n/a 42.073455	n/a 27.866764 n/a 27.420268	1 1 1	juv. adult adult adult	NG58 NG76 NG68 NG35	02/08/2011 27/05/2015 27/06/2017 22/06/2018	IM MR IM MR
Testudo graeca Testudo graeca Testudo graeca Testudo graeca Testudo graeca	forest near the bridge of Ropotamo River Varvara Village Ropotamo Reserve, dunes near the mouth of Ropotamo River near Brashlyan Village Arkutino Beach Cape Korakya (north of	n/a 42.120412 n/a 42.073455 42.326558	n/a 27.866764 n/a 27.420268 27.734075	1 1 1 1	juv. actult actult actult juv.	NG58 NG76 NG68 NG35 NG58	02/08/2011 27/05/2015 27/06/2017 22/06/2018 05/07/2019	IM MR IM MR DD.
Testudo graeca Testudo graeca Testudo graeca Testudo graeca Testudo graeca Testudo graeca	forest near the bridge of Ropotamo River Varvara Village Ropotamo Reserve, dunes near the mouth of Ropotamo River near Brashlyan Village Arkutino Beach Cape Korakya (north of Primorsko)	n/a 42.120412 n/a 42.073455 42.326558 n/a	n/a 27.866764 n/a 27.420268 27.734075 n/a	1 1 1 1 1	juv. adult adult adult juv. adult	NG58 NG76 NG68 NG35 NG58 NG68	02/08/2011 27/05/2015 27/06/2017 22/06/2018 05/07/2019 27/06/2020	IM MR IM DD. IM
Testudo graeca Testudo graeca Testudo graeca Testudo graeca Testudo graeca Testudo graeca Testudo graeca	forest near the bridge of Ropotamo River Varvara Village Ropotamo Reserve, dunes near the mouth of Ropotamo River near Brashlyan Village Arkutino Beach Cape Korakya (north of Primorsko) north of Rezovo Village	n/a 42.120412 n/a 42.073455 42.326558 n/a n/a	n/a 27.866764 n/a 27.420268 27.734075 n/a n/a	1 1 1 1 1 1 1	juv. adult adult adult juv. adult adult	NG58 NG76 NG68 NG55 NG58 NG68	02/08/2011 27/05/2015 27/06/2017 22/06/2018 05/07/2019 27/06/2020 29/06/2020	IM MR IM DD. IM IM
Testudo graeca Testudo graeca Testudo graeca Testudo graeca Testudo graeca Testudo graeca Testudo graeca Testudo graeca Testudo graeca	forest near the bridge of Ropotamo River Varvara Village Ropotamo Reserve, dunes near the mouth of Ropotamo River near Brashlyan Village Arkutino Beach Cape Korakya (north of Primorsko) north of Rezovo Village near Brashlyan Village	n/a 42.120412 n/a 42.073455 42.326558 n/a n/a 42.0416	n/a 27.866764 n/a 27.420268 27.734075 n/a n/a 27.420926	1 1 1 1 1 1 1 1	juv. adult adult adult juv. adult adult	NG58 NG76 NG68 NG35 NG58 NG68 NG84 NG35	02/08/2011 27/05/2015 27/06/2017 22/06/2018 05/07/2019 27/06/2020 29/06/2020 25/05/2021	IM MR IM DD. IM IM IM
Testudo graeca Testudo graeca Testudo graeca Testudo graeca Testudo graeca Testudo graeca Testudo graeca Testudo graeca Testudo graeca Testudo graeca	forest near the bridge of Ropotamo River Varvara Village Ropotamo Reserve, dunes near the mouth of Ropotamo River near Brashlyan Village Arkutino Beach Cape Korakya (north of Primorsko) north of Rezovo Village near Brashlyan Village Ahtopol	n/a 42.120412 n/a 42.073455 42.326558 n/a n/a 42.0416 42.10174	n/a 27.866764 n/a 27.420268 27.734075 n/a n/a 27.420926 27.924671	1 1 1 1 1 1 1 1 1	juv. adult adult juv. adult adult adult subad.	NG58 NG76 NG68 NG35 NG58 NG68 NG84 NG35 NG76	02/08/2011 27/05/2015 27/06/2017 22/06/2018 05/07/2019 27/06/2020 29/06/2020 25/05/2021 29/05/2021	IM. MR. DD. IM. IM. IM. MR. NN,ТК,РМ.
Testudo graeca Testudo graeca Testudo graeca Testudo graeca Testudo graeca Testudo graeca Testudo graeca Testudo graeca Testudo graeca Testudo graeca	forest near the bridge of Ropotamo River Varvara Village Ropotamo Reserve, dunes near the mouth of Ropotamo River near Brashlyan Village Arkutino Beach Cape Korakya (north of Primorsko) north of Rezovo Village near Brashlyan Village Ahtopol	n/a 42.120412 n/a 42.073455 42.326558 n/a n/a 42.0416 42.10174 42.10174	n/a 27.866764 n/a 27.420268 27.734075 n/a n/a 27.420926 27.924671 27.924997	1 1 1 1 1 1 1 1 1 1 1	juv. adult adult juv. adult adult adult subad. juv.	NG58 NG76 NG68 NG35 NG58 NG68 NG84 NG35 NG76	02/08/2011 27/05/2015 27/06/2017 22/06/2018 05/07/2019 27/06/2020 29/06/2020 25/05/2021 29/05/2021	IM. MR. DD. IM. IM. IM. MR. NN,TK,PM. NN,TK,PM.
Testudo graeca Testudo graeca Testudo graeca Testudo graeca Testudo graeca Testudo graeca Testudo graeca Testudo graeca Testudo graeca Testudo graeca Testudo graeca	forest near the bridge of Ropotamo River Varvara Village Ropotamo Reserve, dunes near the mouth of Ropotamo River near Brashlyan Village Arkutino Beach Cape Korakya (north of Primorsko) north of Rezovo Village near Brashlyan Village Ahtopol Ahtopol	n/a 42.120412 n/a 42.073455 42.326558 n/a n/a 42.01174 42.10174 42.10144	n/a 27.866764 n/a 27.420268 27.734075 n/a n/a 27.420926 27.924671 27.924997 27.951683	1 1 1 1 1 1 1 1 1 1	juv. actult actult actult juv. actult actult subacl. juv. actult	NG58 NG76 NG68 NG35 NG58 NG68 NG84 NG35 NG76 NG76	02/08/2011 27/05/2015 27/06/2017 22/06/2018 05/07/2019 27/06/2020 29/06/2020 25/05/2021 29/05/2021 29/05/2021	IM. MR. IM. DD. IM. IM. IM. NN,TK,PM. NN,TK,PM.
Testudo graeca Testudo graeca Testudo graeca Testudo graeca Testudo graeca Testudo graeca Testudo graeca Testudo graeca Testudo graeca Testudo graeca Testudo graeca Testudo graeca	forest near the bridge of Ropotamo River Varvara Village Ropotamo Reserve, dunes near the mouth of Ropotamo River near Brashlyan Village Arkutino Beach Cape Korakya (north of Primorsko) north of Rezovo Village near Brashlyan Village Ahtopol Ahtopol Sinemorets Village	n/a 42.120412 n/a 42.073455 42.326558 n/a n/a 42.0416 42.10174 42.10174 42.10144	n/a 27.866764 n/a 27.420268 27.734075 n/a n/a 27.420926 27.924671 27.924997 27.951683 27.987133	1 1 1 1 1 1 1 1 1 1 2 1 2	juv. adult adult adult juv. adult adult subad. juv. adult	NG58 NG76 NG68 NG35 NG58 NG58 NG56 NG76 NG76 NG76	02/08/2011 27/05/2015 27/06/2017 22/06/2018 05/07/2019 27/06/2020 29/06/2020 25/05/2021 29/05/2021 29/05/2021 29/05/2021	IM. MR. IM. DD. IM. IM. IM. NN,TK,PM. NN,TK,PM. NN,TK,PM.
Testudo graeca Testudo graeca Testudo graeca Testudo graeca Testudo graeca Testudo graeca Testudo graeca Testudo graeca Testudo graeca Testudo graeca Testudo graeca Testudo graeca Testudo graeca Testudo graeca Testudo graeca	forest near the bridge of Ropotamo River Varvara Village Ropotamo Reserve, dunes near the mouth of Ropotamo River near Brashlyan Village Arkutino Beach Cape Korakya (north of Primorsko) north of Rezovo Village near Brashlyan Village Ahtopol Ahtopol Sinemorets Village	<pre>n/a 42.120412 n/a 42.073455 42.326558 n/a n/a 42.0416 42.10174 42.10174 42.10144 42.078562 42.05113 42.047666</pre>	n/a 27.866764 n/a 27.420268 27.734075 n/a n/a 27.420926 27.924671 27.924997 27.951683 27.967656	1 1 1 1 1 1 1 1 1 1 1 2 1 2 1	juv. adult adult juv. adult adult subad juv. adult adult	NG58 NG76 NG68 NG35 NG58 NG68 NG84 NG35 NG76 NG76 NG76 NG76 NG76	02/08/2011 27/05/2015 27/06/2017 22/06/2018 05/07/2019 27/06/2020 29/06/2020 25/05/2021 29/05/2021 29/05/2021 29/05/2021 29/05/2021	IM. MR. IM. DD. IM. IM. IM. MR. NN,TK,PM. NN,TK,PM. NN,TK,PM. NN,TK,PM.
Testudo graeca Testudo graeca Testudo graeca Testudo graeca Testudo graeca Testudo graeca Testudo graeca Testudo graeca Testudo graeca Testudo graeca Testudo graeca Testudo graeca Testudo graeca Testudo graeca Testudo graeca	forest near the bridge of Ropotamo River Varvara Village Ropotamo Reserve, dunes near the mouth of Ropotamo River near Brashlyan Village Arkutino Beach Cape Korakya (north of Primorsko) north of Rezovo Village near Brashlyan Village Ahtopol Ahtopol Sinemorets Village Sinemorets Village	<pre>n/a 42.120412 n/a 42.073455 42.326558 n/a n/a 42.0416 42.10174 42.10174 42.078562 42.05113 42.047666 42.051858</pre>	n/a 27.866764 n/a 27.420268 27.734075 n/a n/a 27.924671 27.924671 27.924671 27.924997 27.951683 27.987133 27.967656 27.96846	1 1 1 1 1 1 1 1 1 1 1 2 1 2 1	juv. adult adult adult juv. adult adult subad. juv. adult adult adult	NG58 NG76 NG68 NG58 NG58 NG66 NG76 NG76 NG76 NG76 NG76 NG76 NG76	02/08/2011 27/05/2015 27/06/2017 22/06/2018 05/07/2019 27/06/2020 29/06/2020 29/05/2021 29/05/2021 29/05/2021 29/05/2021 30/05/2021	IM. MR. IM. DD. IM. IM. IM. NN,TK,PM. NN,TK,PM. NN,TK,PM. NN,TK,PM. NN,TK,PM.
Testudo graeca Testudo graeca Testudo graeca Testudo graeca Testudo graeca Testudo graeca Testudo graeca Testudo graeca Testudo graeca Testudo graeca Testudo graeca Testudo graeca Testudo graeca Testudo graeca Testudo graeca Testudo graeca Testudo graeca Testudo graeca Testudo graeca	forest near the bridge of Ropotamo River Varvara Village Ropotamo Reserve, dunes near the mouth of Ropotamo River near Brashlyan Village Arkutino Beach Cape Korakya (north of Primorsko) north of Rezovo Village near Brashlyan Village Ahtopol Ahtopol Sinemorets Village Sinemorets Village Sinemorets Village	<pre>n/a 42.120412 n/a 42.073455 42.326558 n/a n/a 42.0416 42.10174 42.10174 42.10174 42.078562 42.05113 42.047666 42.051858 42.039433</pre>	<pre>n/a 27.866764 n/a 27.420268 27.734075 n/a n/a 27.420926 27.924671 27.924997 27.951683 27.967133 27.967656 27.96846 27.942179</pre>	1 1 1 1 1 1 1 1 1 1 1 1 1 1 1 1 1 1 1	juv. adult adult adult juv. adult adult subad. juv. adult adult adult adult subad.	NG58 NG76 NG68 NG35 NG58 NG84 NG36 NG76 NG76 NG76 NG76 NG76 NG76 NG76 NG7	02/08/2011 27/05/2015 27/06/2017 22/06/2018 05/07/2019 27/06/2020 29/06/2020 29/05/2021 29/05/2021 29/05/2021 29/05/2021 30/05/2021 30/05/2021	IM. MR. IM. DD. IM. IM. IM. NN.TK.PM NN.TK.PM NN.TK.PM NN.TK.PM NN.TK.PM
Testudo graeca Testudo graeca Testudo graeca Testudo graeca Testudo graeca Testudo graeca Testudo graeca Testudo graeca Testudo graeca Testudo graeca Testudo graeca Testudo graeca Testudo graeca Testudo graeca Testudo graeca Testudo graeca Testudo graeca Testudo graeca Testudo graeca Testudo graeca	forest near the bridge of Ropotamo River Varvara Village Ropotamo Reserve, dunes near the mouth of Ropotamo River near Brashlyan Village Arkutino Beach Cape Korakya (north of Primorsko) north of Rezovo Village near Brashlyan Village Ahtopol Ahtopol Ahtopol Sinemorets Village Sinemorets Village Sinemorets Village Arkutino Beach behind Lukoil Gasstation,	<pre>n/a 42.120412 n/a 42.073455 42.326558 n/a n/a 42.0416 42.10174 42.078562 42.05113 42.047666 42.051858 42.039433 42.039433 42.328374</pre>	n/a 27.866764 n/a 27.420268 27.734075 n/a 17/a 27.92497 27.924671 27.924997 27.951683 27.987133 27.967656 27.96846 27.942179 27.738107	1 1 1 1 1 1 1 1 1 1 1 1 1 2	juv. adult adult juv. adult adult adult adult adult adult adult adult adult	NG58 NG76 NG68 NG58 NG58 NG68 NG76 NG76 NG76 NG76 NG76 NG75 NG85 NG85 NG85 NG85	02/08/2011 27/05/2015 27/06/2017 22/06/2018 05/07/2019 27/06/2020 29/06/2020 29/05/2021 29/05/2021 29/05/2021 30/05/2021 30/05/2021 30/05/2021 30/05/2021 9/06/2021	IM. MR. IM. DD. IM. IM. IM. MR. NN,TK,PM. NN,TK,PM. NN,TK,PM. NN,TK,PM. NN,TK,PM. NN,TK,PM. NN,TK,PM.
Testudo graeca Testudo graeca Testudo graeca Testudo graeca Testudo graeca Testudo graeca Testudo graeca Testudo graeca Testudo graeca Testudo graeca Testudo graeca Testudo graeca Testudo graeca Testudo graeca Testudo graeca Testudo graeca Testudo graeca Testudo graeca Testudo graeca	forest near the bridge of Ropotamo River Varvara Village Ropotamo Reserve, dunes near the mouth of Ropotamo River near Brashlyan Village Arkutino Beach Cape Korakya (north of Primorsko) north of Rezovo Village near Brashlyan Village Ahtopol Ahtopol Ahtopol Sinemorets Village Sinemorets Village Sinemorets Village Sinemorets Village Arkutino Beach behind Lukoil Gasstation, at the entrance of Tsarevo	<pre>n/a 42.120412 n/a 42.073455 42.326558 n/a n/a 42.04766 42.10174 42.10174 42.10174 42.078562 42.05113 42.047666 42.051858 42.039433 42.328374 42.169508</pre>	 n/a 27.866764 n/a 27.420268 27.734075 n/a 27.420926 27.924671 27.924997 27.924671 27.924997 27.951683 27.967656 27.96846 27.96846 27.942179 27.738107 27.838486 	1 1 1 1 1 1 1 1 1 1 1 1 1 1 1 1 1 1 1	juv. adult adult adult adult adult adult adult adult adult adult adult adult adult adult	NG58 NG76 NG35 NG35 NG36 NG36 NG36 NG76 NG76 NG76 NG76 NG35 NG85 NG85 NG85 NG85 NG85	02/08/2011 27/05/2015 27/06/2017 22/06/2018 05/07/2019 27/06/2020 29/06/2020 29/05/2021 29/05/2021 29/05/2021 30/05/2021 30/05/2021 30/05/2021 30/05/2021 13/06/2021	IM. MR. DD. IM. DD. IM. IM. NN.TK.PM. NN.TK.PM. NN.TK.PM. NN.TK.PM. NN.TK.PM. NN.TK.PM. NN.TK.PM. NN.TK.PM. NN.TK.PM.
Testudo graeca Testudo graeca Testudo graeca Testudo graeca Testudo graeca Testudo graeca Testudo graeca Testudo graeca Testudo graeca Testudo graeca Testudo graeca Testudo graeca Testudo graeca Testudo graeca Testudo graeca Testudo graeca Testudo graeca Testudo graeca	forest near the bridge of Ropotamo River Varvara Village Ropotamo Reserve, dunes near the mouth of Ropotamo River near Brashlyan Village Arkutino Beach Cape Korakya (north of Primorsko) north of Rezovo Village near Brashlyan Village Ahtopol Ahtopol Ahtopol Sinemorets Village Sinemorets Village Sinemorets Village Sinemorets Village Sinemorets Village Hatutino Beach behind Lukoil Gasstation, at the entrance of Tsarevo near Brashlyan Village	<pre>n/a 42.120412 n/a 42.073455 42.326558 n/a n/a 42.0416 42.10174 42.0416 42.10174 42.078562 42.05113 42.047666 42.051888 42.039433 42.328374 42.169508 42.038809</pre>	 n/a 27.866764 n/a 27.420268 27.734075 n/a 27.420926 27.924671 27.924671 27.924997 27.951683 27.967656 27.96846 27.942179 27.738107 27.838486 27.420339 	1 1 1 1 1 1 1 1 1 1 1 1 1 1 1 1 1 1 1	juv. adult adult adult adult adult adult adult adult adult adult adult adult adult adult adult	NG58 NG76 NG35 NG58 NG58 NG56 NG56 NG76 NG76 NG76 NG76 NG76 NG85 NG85 NG85 NG85 NG85 NG68	02/08/2011 27/05/2015 27/06/2017 22/06/2018 05/07/2019 27/06/2020 29/06/2020 29/05/2021 29/05/2021 29/05/2021 30/05/2021 30/05/2021 30/05/2021 30/05/2021 13/06/2021	 IM. MR. DD. IM. IM. IM. IM. NN,TK,PM. NN,TK,PM. NN,TK,PM. NN,TK,PM. NN,TK,PM. NN,TK,PM. IM. IM. IM. IM. IM. IM. IM. IM. IM. IM. IM. IM. IM. IM. IM. IM. IM. IM. IM. IM. IM. IM. IM. IM. IM. IM. IM. IM. IM. IM. IM. IM. IM. IM. IM. IM. IM. IM. IM. IM. IM. IM. IM. IM. IM. IM. IM. IM. IM. IM. IM. IM. IM. IM. IM. IM. IM. IM. IM. IM. IM. IM. IM. IM. IM. IM. IM. IM. IM. IM. IM. IM. IM. IM. IM. IM. IM. IM. IM. IM. IM. IM. IM. IM. IM. IM. IM. IM. IM. IM. IM. IM. IM. IM. IM. IM. IM. IM. IM. IM. IM. IM. IM. IM. IM. IM. IM. IM. IM. IM. IM. IM. IM. IM. IM. IM. IM. IM. IM. IM. IM. IM. IM. IM. IM. IM. IM. IM. IM. IM. IM. IM. IM. IM. IM. IM. IM. IM. IM. IM. IM. <li< td=""></li<>
Testudo graeca	forest near the bridge of Ropotamo River Varvara Village Ropotamo Reserve, dunes near the mouth of Ropotamo River near Brashlyan Village Arkutino Beach Cape Korakya (north of Primorsko) north of Rezovo Village near Brashlyan Village Ahtopol Ahtopol Sinemorets Village Sinemorets Village Sinemorets Village Sinemorets Village Sinemorets Village Arkutino Beach behind Lukoil Gasstation, at the entrance of Tsarevo near Brashlyan Village	<pre>n/a 42.120412 n/a 42.073455 42.326558 n/a n/a 42.0416 42.10174 42.078562 42.078562 42.05113 42.047666 42.051858 42.039433 42.328374 42.328374 42.169508 42.038809 42.089109</pre>	 n/a 27.866764 n/a 27.420268 27.734075 n/a 27.420926 27.924671 27.924997 27.924671 27.924997 27.951683 27.967656 27.967656 27.96846 27.942179 27.738107 27.838486 27.420339 27.858574 	1 1 1 1 1 1 1 1 1 1 1 1 1 1 1 1 2 1 1 1 3	juv. adult adult adult adult adult adult adult adult adult adult adult adult adult adult	NG58 NG76 NG35 NG35 NG36 NG36 NG36 NG76 NG76 NG85 NG85 NG85 NG85 NG85 NG85 NG85 NG85	02/08/2011 27/05/2015 27/06/2017 22/06/2018 05/07/2019 27/06/2020 29/06/2020 29/05/2021 29/05/2021 29/05/2021 30/05/2021 30/05/2021 30/05/2021 30/05/2021 13/06/2021 13/06/2021 24/06/2021	IM. MR. DD. IM. DD. IM. NN. NN.,TK,PM NN,TK,PM NN,TK,PM NN,TK,PM NN,TK,PM NN,TK,PM NN,TK,PM NN,TK,PM IM. IM. IM. NN,TK,PM IM.

	Brodilovo							
Testudo graeca	"St. Paleyntemon" Chapel, near Brodilovo Village	42.091355	27.855368	1	adult	NG75	15/05/2022	M.R.
Testudo graeca	Karierata, Rezovo	41.985532	28.023857	1 ♀	adult	NG75	15/06/2022	IK.
Testudo graeca	Varvara Village	42.120997	27.887382	13	adult	NG76	21/06/2022	IK.
Testudo graeca	Kastrich, Rezovo	42.007943	28.018701	1 3	adult	NG85	02/07/2022	IK.
Testudo graeca	Ahtopol	42.078715	27.950386	1	adult	NG35	05/07/2022	M.R.
Testudo graeca	the mouth of Veleka River	42.069407	27.968096	1	adult	NG85	05/07/2022	M.R.
Testudo hermanni	Tsarevo	n/a	n/a	2	adult	NG76	03/06/2022	A.A.
Testudo hermanni	sand dunes at Arkutino Beach	42.328374	27.738107	1	adult	NG59	05/06/2012	I.M.
Testudo hermanni	near Arapya Beach	42.183721	27.839839	1	adult	NG67	03/08/2012	I.M.
Testudo hermanni	Varvara Village	42,120131	27.870943	1	adult	NG76	16/05/2015	M.R.
Testudo hermanni	Tsarevo	42.145322	27.873289	1	adult	NG76	16/05/2015	M.R.
Testudo hermanni	Ropotamo Reserve, dunes near the mouth of Ropotamo River	42.325972	27.753485	1	adult	NG68	27/06/2017	IM.
Testudo hermanni	Ropotamo Reserve, forest near the mouth of Ropotamo River	42.325007	27.750817	1	adult	NG68	28/06/2019	IM
Testudo hermanni	Arkutino Beach	42.324715	27.734739	2	adult	NG58	05/07/2019	D.D.
Testudo hermanni	Arkutino Beach	42,325452	27.736909	1	juv.	NG58	05/07/2019	D.D.
Testudo hermanni	Arkutino Beach	42,325811	27.736693	1♂,1♀	adult	NG58	05/07/2019	D.D.
Testudo hermanni	Cape Korakya (north of Primorsko)	42,334811	27.784211	1	adult	NG68	27/06/2020	LM.
Testudo hermanni	Ahtopol	42,079548	27.958932	10	adult	NG76	29/05/2021	NN,TK,PM
Testudo hermanni	Sinemorets Village	42,047561	27.967256	1	juv.	NG85	30/05/2021	NN,TK,PM
Testudo hermanni	Sinemorets Village	42.047586	27.967405	13	adult	NG85	30/05/2021	N.N., T.K., P.M.
Testudo hermanni	near the road east of Atia Village	42.443052	27.601089	1	juv.	NG49	13/06/2021	LM.
Testudo hermanni	Malko Tarnovo	41.973558	27.453383	1 ♀	adult	NG44	05/04/2022	IK.
Testudo hermanni	Sv. Bogoroditsa, Brodilovo	42,077601	27.842035	1 ♀	adult	NG75	14/05/2022	IK.
Testudo hermanni	Brodilovo Village	42.096335	27.841869	1 3	adult	NG75	16/06/2022	IK.
Vipera ammodytes	Brodilovo Village	n/a	n/a	1	adult	NG75	17/06/2015	O.T.
Vipera ammodytes	Kachul Area, Gramatikovo Village	42,028946	27.630279	1	adult	NG55	15/07/2018	MR
Vipera ammodytes	Sinemorets Village	42.079116	27.959832	1	adult	NG85	29/05/2021	N.N., T.K., P.M.
Vipera ammodytes	Brashlyan Village	42.043605	27.421042	1	adult	NG35	24/06/2021	MR.
Vipera anımodytes	"St. Paleyntemon" Chapel, near Brodilovo Village	42.038839	27.431813	1	adult	NG75	24/06/2021	M.R.
Vipera annodytes	Silkosia Reserve	42.082452	27.739662	1	adult	NG65	22/06/2022	M.R.
Vipera ammodytes	Ahtopol	42.069559	27.955675	1	adult	NG76	05/07/2022	M.R.
Zamenis longissimus	Sinemorets Village	n/a	n/a	1	juv.	NG85	10/05/2012	O.T.
Zamenis longissimus	near Kondolovo Village	42.095457	27.684496	1	adult	NG56	14/06/2015	M.R.
Zamenis longissimus	Brodilovo Village	n/a	n/a	2	adult	NG75	17/06/2015	O.T.
Zamenis longissimus	Stoilovo Village	42.06158	27.530657	1	adult	NG45	23/05/2021	N.N., T.K.
Zamenis longissimus	Stoilovo Village	42.053975	27.527818	1	adult	NG45	23/05/2021	N.N., T.K.
Zamenis longissimus	Silistar	42.02276	27.99943	1	juv.	NG85	03/06/2021	T.P.,I.M.
Zamenis longissimus	Silistar	42.022539	28.002664	2	adult	NG85	03/06/2021	IM.
Zamenis longissimus	between Lozenets and Kiten Villages	n/a	n/a	1	adult	NG67	10/06/2021	IM.
Zamenis longissimus	the mouth of Veleka River	42.060754	27.965549	1	adult	NG85	29/05/2022	M.R.
Zamenis longissimus	Marina Reka, near Bulgari Village	42,111256	27.762653	1	adult	NG65	02/06/2022	M.R.
Zamenis situla	near Alepu Swamp	n/a	n/a	1	adult	NG59	13/05/2021	S.U.

lage, Alepu and many other places along the Southern Black Sea Coast.

Further studies are needed to clarify the presence of *Lissotriton vulgaris, Triturus ivanbureshi, Bombina variegata* and *Podarcis erhardii* in Strandzha NP. Also further bioacustic studies are needed to clarify the districution and species composition of the green frogs (*Pelophylax* sp.) in the area, as well as the distribution of *Platyceps najadum* and *Zamenis sutula* on the Southern Black Sea Coast.

Acknowledgments

This publication was produced with the financial assistance of the European Union under the project "BSB ECO MONITORING - 884" funded by Joint Operational Program for Cross-Border Cooperation - the European Neighborhood Instrument "Black Sea Basin 2014-2020. Its contents are the sole responsibility of the authors and do not necessarily reflect the views of the European Union.

The authors would like to thank A. Angelov, E. Yourdanov, I. Telenchev and P. Marinova for their data.

References

- Angelow, P., Gruew, B. & Tomow, V. (1972). Untersuchungen über die nahrung von Lacerta viridis in Bulgarien. Travaux Scientifiques des Universite d'Plovdiv – Biologie, 10(1), 155-161. (In Bulgarian, Russian and German summary).
- Ayaz, D., Uwe, F. & Atataür M.K. (2007). Morphological comparison of Emys orbicularis (Linnaeus, 1758) from European Turkey and eastern Bulgaria. HERPETOZOA, 20(1/2), 11-20.
- Balej, P. (2006). Bulharsko 1.7. 16.7.2003, jižní pobreží Cerného more. In Balej, P. & Jablonski, D. (Eds.). 2006-2021: Balcanica.info - obojživelníci a plazi Balkánu. Retrieved from cs.balcanica.info.
- Bartoshik, M. (1981). Gady okolicy rzeki ropotamo w Bulgarii. *Przeglad zoologiczny, Wrocław;* 23(3), 371-385. (In Czech).

- Bartoshik, M. & Beshkov, V. (1979). A new species for the Bulgarian fauna. Priroda i znanie, 30(6), 39. (In Bulgarian).
- Bartoshik, M.B., Beshkov, V.A. & Tzenov, V.N. (1981). Morphologie et répartition de *Coluber rubriceps* (Venzmer, 1919) (Colubridae, Serpentes) en Bulgarie. *Acta zoologica bulgarica*, 17, 52-57.
- Batchvarov, G.K. (1963). Contribution a l'étude de l'helminthofaune des amphibies sans queue originaires de Strandja Planina et du littoral de la mer noire. *Travaux Scientifiques des Institut Pédagogique Supériuer -Plovdiv, I*(2), 69-75. (In Bulgarian, Russian and French summary).
- Batchvarov, G.K. (1984). Apport à l'étude de l'hélminthofaune des amphibies sans quene (Amphibia - Anura) classe nematoda et classe Acanthocephala de la Bulgarie de sud-est (II-ieme partie). *Travaux Scientifiques des Universite d'Plovdiv – Biologie, 22*(1), 125-130. (In Bulgarian, Russian and French summary).
- Batchvarov, G.K. & Kirin, D.A. (1994). Contribution l'étude а de trematodofaune du serpent d'eau Natrix natrix (L., 1758) (Reptilia, Colubridae) en Travaux Scientifiques Bulgarie. des Universite d'Plovdiv – Biologie, 30(6), 29-33. (In Bulgarian, French summary).
- Belcheva, R., Ilieva, H. & Beshkov, V. (1977).
 On the karyotype of *Pelobates* syriacus balcanicus (Amphibia, Pelobatidae, Anura). Annual of Sofia University "St. Kliment Ohridski". Faculty of Biology, 68, 15-18. (In Bulgarian, English summary).
- Belcheva, R.G., Bisserkov, B.Y., Beshkov, V.A. & Ilieva, H.L. (1988). Karyological studies of two lizard species of the family Anguinidae. *Comptes rendus de l'Académie Bulgare de Scienes*, 41(12), 129-132.
- Belcheva, R.G., Petkov, P.M. & Kehaiov, I.R. (1989). Cytogenetical and isoenzyme

studies on two species of the genus Lacerta - Lacerta vivipara Jacq. And Lacerta muralis Laur. (Reptilia, Lacertidae). Acta zoologica bulgarica, 25, 34-43. (In Bulgarian, Russian and English summary).

- Balej, P. & Jablonski, D. (2007). Balcanica.cz – Amphibians and Reptiles of the Balkans. ISSN 1802-3258. – Available at: http://www.balcanica.cz/en/.
- Beshkov, V. (1955). Swamp Turtle (*Emys orbicularis*). *Priroda i znanie, VIII*(5), 8-10. (In Bulgarian).
- Beshkov, V. (1956). The European Blind Snake in our country. *Priroda i znanie*, *IX*(3), 16-18. (In Bulgarian).
- Beshkov, V. (1961). Contribution to the zoogeographic study of the herpetofauna in Bulgaria. Bulletin de l'Institut de Zoologie et Musée, Académie Bulgare des Sciences, X, 373-379. (In Bulgarian, Russian summary).
- Beshkov, V. (1964). Colubridae snakes in Bulgaria. *Priroda i znanie, XVII*(9), 16-18. (In Bulgarian).
- Beschkov, V. (1966). Untersuchungen über systematik und verbreitung der blind schleiche (*Anguis fragilis* L.) in Bulgarien. Bulletin de l'Institut de Zoologie et Musée, Académie Bulgare des Sciences, XXI, 185-201. (In Bulgarian, Russian and German summary).
- Beškov, V. (1972). Zwischenartenkontakte und zusammenleben der frösche in Bulgarien. Bulletin de l'Institut de Zoologie et Musée, Académie Bulgare des Sciences, XXXIV, 85-95. (In Bulgarian, Russian and German summary).
- Beshkov, V. (1973). The wronged glass lizard. *Turist*, *4*, 24. (In Bulgarian).
- Beshkov, V. (1984). Amphibians in the Red Data Book of Bulgaria. Zashtita na prirodata, 9, 15-16. (In Bulgarian).
- Beshkov, V. (1985). Amphibia. Reptilia. In Botev, B. & Peshev, T. (Eds.), *Red*

Data Book of the People's Republic of Bulgaria. Vol. 2. Animals. Sofia (Bulgarian Academy of Sciences -BAS). pp. 32-41. (In Bulgarian).

- Beškov, V. (1987). Number of the stripenecked terrapin (*Mauremys caspica rivulata* (Vallencienes)) in Bulgaria. *Ecology*, *BAS*, 20, 58-64. (In Bulgarian, Russian and English summary).
- Beshkov, V. (1993). Amphibia and Reptilia. In Sakalyan M. (Ed.), National strategy for biodiversity conservation. Main reports, Sofia, pp. 567-584. (In Bulgarian).
- Beshkov, V. (2015). Amphibians and reptiles.
 In Golemanski, V., Dobrev, D., Stoev, P., Beron, P., Popov, A., Popov, V., Beshkov, V., Zhivkov, M., Spasov, N., Michev, T., Delchev, H. (Eds.) *Red Data Book of the Republic of Bulgaria*, (Vol. 2. Animals), Bulgarian Academy of Sciences, Ministry of Environment and Waters, Sofia. (In Bulgarian).
- Beshkov, V.A. & Dushkov, D.T. (1981). Materials on the batrachophagy and herpetophagy of the snakes from Bulgaria. *Ecology, BAS, 9,* 43-49. (In Bulgarian).
- Beškov, V., Undshian, E., Simeonov, S., Darakčiev, A. (1967). Neue angaben über die verbreitung einiger amphibien und reptilien in Bulgarien. Bulletin de l'Institut de Zoologie et Musée, Académie Bulgare des Sciences, XXV, 5-10. (In Bulgarian, Russian summary, German summary).
- Beshkov, V. & Nanev, K. (2002). *Amphibians and Reptiles in Bulgaria*. Pensoft Publ., Sofia-Moscow, 120 p. (In Bulgarian).
- Beutler, A. (1981). *Cyrtodactylus kotschyi* (Steindachner 1870) - Ägäischer Bogenfingergecko. In Böhme, W. (Ed.). *Handbuch der Amphibien und Reptilien Europas,* (pp. 53-74) Akademische Verlagsgesellschaft-Viesbaden.

- Biella, H.-J. (1983). Intermediäre und abnorme Sandvipern aus der Herpetologischen Sammlung des Staatlichen Museums für Tierkunde Dresden. *Zoologische Abhandlungen*, 38(14), 237-245.
- Biella, H.-J. & Blättler, E. (1992). Zur geographischen Variation eidonomischer Merkmale bei der Sandviper (Vipera anmodytes). Mitteilungen aus dem Zoologischen Museum in Berlin, 68(2), 249-258.
- Bischoff, W. (1969). Weitere Angaben zur Verbreitung der Echsen in der Gegend von Primorko in Südbulgarien. *Aquarien Terrarien*, 11, 384-385.
- Boev, Z. & Pchelarov, G. (1982). The nature reserve "Beli Lom". *Priroda, 5,* 65-69. (In Bulgarian).
- Brecko, J., Vervust, B., Herrel, A. & Van Damme, R. (2011). Head Morphology and Diet in the Dice Snake (*Natrix tessellata*). *MERTENSIELLA*, 18, 20-29.
- Brischoux, F. & Kornilev, Y. (2014). Hypernatremia in Dice Snakes (*Natrix tessellata*) from a Coastal Population: Implications for Osmoregulation in Marine Snake Prototypes. *PLoS ONE 9*(3), e92617. doi: 10.1371/journal.pone.0092617.
- Buresh, I. & Popov, A. (1963). One interesting reptile from the Black Sea Cost - *Ophiasurus apodus. Priroda i znanie, 8,* 10-13. (In Bulgarian).
- Buresch, I. & Zonkow, J. (1932). Die Verbreitung der Giftschlangen (Viperidae) in Bulgarien und auf der Balkanhalbinsel. Mitteilungen aus die Bulgarische Gesellschaft für Naturforschung, 15/16, 189-206. (In Bulgarian).
- Buresch, I. & Zonkow, J. (1933). Untersuchungen über die Verbreitung der Reptilien und Amphibien in Bulgarien und auf der Balkanhalbinsel. I Teil: Schildkrötten

(Testudinata) und Eidechsen (Sauria). *Mitteilungen aus den Königlichen Naturwissenschaftlichen Instituten in Sofia – Bulgarien, 6,* 150– 207 (In Bulgarian).

- I. & Zonkow, (1934). Buresh, J. Untersuchungen über die Verbreitung der Reptilien und Amphibien in Bulgarien und auf der Balkanhalbinsel. II Teil: Schlangen (Serpentes). Mitteilungen aus den naturwissenschaftlichen Königlichen Instituten in Sofia - Bulgarien, 7, 106-188. (In Bulgarian).
- Buresh, I. & Zonkow, (1941). J. Untersuchungen über die Verbreitung der Reptilien und Amphibien in Bulgarien und auf der Balkanhalbinsel. Ш Teil: Froschlurche (Amphibia, Caudata). Mitteilungen aus den Königlichen naturwissenschaftlichen Instituten in Sofia - Bulgarien, 14, 171-237. (In Bulgarian).
- Buresh, I. & Zonkow, (1942). J. Untersuchungen über die Verbreitung der Reptilien und Amphibien in Bulgarien und auf der Balkanhalbinsel. IV Teil: Froschlurche (Amphibia, Salientia). Mitteilungen aus den Königlichen naturwissenschaftlichen Instituten in Sofia - Bulgarien, 15, 68-145. (In Bulgarian).
- Buseke, D. (1982). Die Schlangen die Südbulgarischen Schwarzmeerküste. *Sauria*, 2(2), 5-9.
- Christov, K.H. & Beshkov, V.A. (1999). On the subspecies morphological characteristics of the sandvipers (*Vipera anmodytes*) from different locations in Bulgaria. *Acta zoologica bulgarica*, 51(2/3), 61-68.
- Čihař, J. (1989). *Na jih od sofie*. Praha, Albatros Publ., pp. 93-110. (In Czech).
- Cyrén, O. (1941). Beiträge zur Herpetologie der Balkanhalbinsel. *Mitteilungen uas den*

Königlichen Naturwissenschaftlichen Instituten in Sofia, 14, 36-146.

- Dietrich, N. (1998). Umweltschutz ein Fremdwort im Hinterland der Bulgarischen Schwarzmeerkuste. *Elaphe* 6(1), 100-102.
- Dimitrova, E. (1966). Occurrence of *A. strongylina* and *Ph. sexalatus* in Bulgaria and their intermediary and reservoir hosts in Strandja Mountain. *Bulletin of the Central Helminthological Laboratory, XI,* 43-56. (In Bulgarian, Russian and English summary).
- Donev, A., Mollov, I. & Kechev, M. (2005). A contribution to knowledge of the trophic spectrum of three species of lacertid lizards from South Bulgaria. *Scientific Studies of the University of Plovdiv - Biology, Animalia, 41, 109-114.* (In Bulgarian, English summary).
- Drenski, P. (1955.) Artbestang und verbreitung der zecken (Ixodoidea) in Bulgarien. Bulletin de l'Institut de Zoologie et Musée, Académie Bulgare des Sciences, IV-V, 109-168. (In Bulgarian, Russian and German summary).
- Dufresnes, C., Brelsford, A., Crnobrnja-Isailović, J., Tzankov, N., Lymberakis, P. & Perrin, N. (2015). Timeframe of speciation inferred from secondary contact zones in the European tree frog radiation (*Hyla arborea* group). *BMC Evolutionary Biology*, *15*, 155. doi: 10.1186/s12862-015-0385-2.
- Džukić, G., Sidorovska, V., Cogălniceanu, D. & Kalezić, M. (2008). Contemporary chorology of the spadefoot toads (*Pelobates* spp.) in the Balkan Peninsula. *Zeitschrift für Feldherpetologie*, 15, 61-78.
- Fritz, U. & Wischuf, T. (1997). Zur Systematik westasiatisch-südosteuropäischer Bachschildkröten (Gattung *Mauremys*) (Reptilia: Testudines: Bataguridae). Zoologische Abhandlungen Staatliches Museums für Tierkunde Dresden, 49(2), 223-260.
- Guicking, D., Lawson, R., Joger, U. & Wink, M. (2006). Evolution and phylogeny of the genus *Natrix* (Serpentes:

Colubridae). *Biological Journal of the Linnean Society*, *87*, 127–143.

- Gvoždík, V. & Šnajdr, R. (2001). Herpetofauna a batrachofauna Bulharska (1). *Akvárium terárium*, 44(8), 72-77.
- Hecht, G. (1930). Systematik, Ausbreitungsgeschichte und Ökologie der europäischen Arten der Gattung Tropidonotus (Kuhl) Boie H. Mitteilungen aus dem Zoologischen Museum in Berlin, 16, 244–397.
- Jablonski, D. (2006). Achtopol, NP Strandža a černomořské pobřeží. In Balej, P. & Jablonski, D. (Eds.). 2006-2021: Balcanica.info - obojživelníci a plazi Balkánu. Retrieved from cs.balcanica.info.
- Jablonski, D., Jandzik, D., Mikulíček, P., Džukić, G., Ljubisavljević, K., Tzankov, N., Jelić, D., Thanou, E., Moravec, J. & Gvoždík, V. (2016). Contrasting evolutionary histories of the legless lizards slow worms (*Anguis*) shaped by the topography of the Balkan Peninsula. *BMC Evolutionary Biology, 16, 99.* doi: 10.1186/s12862-016-0669-1.
- Jablonski, D., Kukushkin, O., Avcı, A., Bunyatova, S., Kumlutaş, Y., Ilgaz, Ç., Polyakova, E., Shiryaev, K., Tuniyev, B. & Jandzik, D. (2019a). The biogeography of Elaphe sauromates (Pallas, 1814), with a description of a new rat snake species. PeerJ, 7, e6944. doi: 10.7717/peerj.6944.
- Jablonski, D., Balej, P., Reich, T. & Naumov, B. (2019b). *Xerotyphlops vermicularis* (MERREM, 1820), along the Bulgarian Black Sea Coast: A compilation of new and published records, *HERPETOZOA*, 31(3/4), 220-224.
- Kabisch, K. (1966). Zur Lebensweise der Würfelnatter, Natrix tessellata (Laurenti) in Bulgarien. Zoologische Abhandlungen aus dem Staatliches Museum für Tierkunde in Dresden 28(11), 273–276.

- Kabisch, K. (1972). Die Schlangeninsel bei Arkutino. *Aquarien-Terrarien*, 18, 410-412.
- Kamburov, I. (2009). *The nature of park "Strandzha"*. Directorate of NP Strandzhda, Burgas, 44 p. (In Bulgarian).
- Kirin, D. (1994a). Contribution a la trematodofaune du serpent d'eau gris Natrix tessellata (Laur., 1768) (Reptilia, Colubridae) en Bulgarie. Travaux Scientifiques d'Universite de Plovdiv, Biologie, Animalia, 30(6), 35-39 (In Bulgarian, french summary).
- Kirin, D. (1994b). *Metaleptophallus gracillimus* (Luhe, 1909) (Famille Plagiorchidae, Lurhe, 1901) et Cephalogonimus (Dijardin, 1845), (Famille retusus Cephalogonimidae, Nicol, 1915), especes nouvelles pour l'helminthofaune des reptiles (Reptilia) en Bulgarie. Travaux Scientifiques d'Universite de Plovdiv, Biologie, Animalia, 30(6), 41-46. (In Bulgarian, French summary).
- Kirin, D. (2001). New data on the helminth fauna of *Emys orbicularis* L. (1758) (Reptilia, Emydidae) in South Bulgaria. *Comptes rendus de l'Académie bulgare des Sciences*, 54(2), 95-98.
- KLOOIPLEK. (2007). Bulgaria. Primorsko and Strandzha. Retrieved from klooiplek.com.
- Kovatscheff, V. (1903). Beitraege zur kenntnis der Reptilien- und Amphibienfauna Bulgariens. Verhandlungen der Zoologisch-Botanischen Gesellschaft in Wien, 171-173.
- Kovachev, V. (1905). A contribution to the study of the amphibians and reptiles I Bulgaria. *Sbornik za narodni umotvorenia, nauka i knijnina, 21, 1–13* (In Bulgarian).
- Kovachev, V. (1912). *The Herpetological Fauna of Bulgaria (Reptiles and Amphibians).* Publishing house

"Hristo G. Danov", Plovdiv, 90 p. (In Bulgarian).

- Koynova, T.V., Marinova, P.S., Mihov, S.D., Jablonski, D. and Natchev, N.D. (2022). First record of *Podarcis erhardii* (Bedriaga, 1876) from the Bulgarian Black Sea coast, the easternmost locality of the species in the Balkan Peninsula. *Herpetology Notes*, *15*, 165-168.
- Kradorf, U. (1986). Plege und Zucht der Reisensmaragdeiechse, Lacerta trilineata dobrogica. Aquarien-Terrarien, 33(10), 355.
- Kühnemann, K. (1981). Fachexkursion in die VR Bulgarien. *Elaphe, Rheinbach,* 2(1981), 23-26.
- Lenk, P., Joher, U., Fritz, U., Heidrich, P. & Wink, M. (1998). Phylogeographic patterns in the mitochondrial cytochrome b gene of the European pond turtle (*Emys orbicularis*): first results. In Fritz, U. et al. (Eds.), *Proceedings of the EMYS Symposium Dresden '96, Mertensiella, 10, 159-175.*
- Lukanov, S., Popgeorgiev, S. & Tzankov, N. (2018). First bioacoustic and morphological data for the presence of *Pelophylax bedriagae* in Bulgaria. *Acta Scientifica Naturalis*, 5(1), 54-63.
- Michev, T. (1958). The Grass Snake (*Natrix natrix*). *Priroda i znanie, XI*(2), 17-18. (In Bulgarian).
- Milchev, B. (2021). New data for the threatened Collared Dwarf Racer *Platyceps collaris* (Müller, 1878) (Squamata: Colubridae) in Bulgaria. *Biharean Biologist*, 15(1), 71-72.
- Milchev, B. & Kovachev, A. (2005). On the distribution and the typical osteological elements of the eastern spadefoot (Pelobates syriacus balcanicus Amphibia, Kar., Pelobatidae) in South-East Bulgaria. Annual of Sofia University "St. Kliment Ohridski", Faculty of Biology, 95(1), 57-63.

- Moeller, T. (1990). Zur Herpetofauna im Suden Bulgariens. *Aquarium-Terrarium*, 43(7), 431-434.
- Mollov, I., Popgeorgiev, G., Naumov, B. & Georgiev, D. (2007). New distributional data about the eastern spadefoot toad (Pelobates syriacus balcanicus Karaman, 1928) in Bulgaria. Scientific Researches of the Union of Scientists in Bulgaria -Plovdiv, Series B. Natural Sciences and the Humanities, Vol. VIII. "Technics, Technologies, Natural Sciences and Humanities" Session, 26 October 2006, pp. 132-136 (In Bulgarian, English summary).
- Mollov, I. (2010). A contribution to the knowledge of the trophic spectrum of the Slow Worm (*Anguis fragilis* L., 1758) (Reptilia: Anguidae) from Bulgaria. *ZooNotes*, 9, 1-4.
- Mollov, I. (2016). The Herpetological Collection of the Department of Ecology and Environmental Conservation, Faculty of Biology, University of Plovdiv (Bulgaria). -Bulletin of the Natural History Museum – Plovdiv, 1, 1-10.
- Mollov, I. (2020). Frogs at the Sea Unusual Breeding Site of *Pelophylax ridibundus* (Pallas, 1771) (Amphibia: Anura) at the Black Sea Coast (Bulgaria). *Ecologia Balkanica*, 12(2), 203-205.
- Mollov, I., Petrova, Ts., Todorov, O. (2021). Local and Invasive Species of Freshwater Turtles (Reptilia: Emydidae, Geoemydidae) in the Eastern Part of Strandzha Nature Park (Bulgaria) - Distribution and Populations Assessment. *Ecologia Balkanica*, 13(2), 223-237.
- Moravec, J. & Böhme, W. (2003). Morphological variation and sex ratio in the leopard snake (*Zamenis situla*) from Sozopol (Bulgaria). In Ananjeva, N. & Tsinenko, O. (Eds.),

Herpetologia Petropolitana, (pp. 74-76). Societas Europea Herpetologica.

- Müller, L. (1939). Über die von den Herren Dr. v. Jordans und Dr. Wolf in Jahre 1938 in Bulgarien gesammelten Amphibien und Reptilien. *Mitteilungen uas den Königlichen Naturwissenschaftlichen Instituten in Sofia*, 13, 1-17.
- Natchev, N., Petkov, Z., Dashev, G., Atanasova, I., & Chipev, N. (2015). Dietary specifications reflect the feeding behaviour of the European otter (*Lutra lutra*) in "Strandzha" Natural Park (Bulgaria). Acta Scientifica Naturalis, 2(1), 12-22. doi: 10.1515/asn-2015-0002.
- Natchev, N., Telenchev, I., Mladenov, V., Georgieva, R. & Redl, E. (2016). Data of Herpetofauna-Vehicle Collisions in the Region of Burgas City, SE 55th Bulgaria. Annual Science Conference of Ruse University "Smart Specialization - Innovative Strategy for Regional Economic Transformation", 28-29.10.2016, "Angel Kanchev" University of Ruse, Union of Scientists - Ruse, (pp. 128-132). Ruse, Bulgaria.
- Naumov, B., Tzankov, N. & Stojanov, A. (2007). New records of *Platyceps najadum* (Eichwald, 1831) (Reptilia: Colubridae) in Bulgaria. *Historia naturalis bulgarica*, 18, 160.
- Naumov, B., Tzankov, N., Popgeorgiev, G., Stojanov, A. & Kornilev, Y. (2011). The Dice Snake (*Natrix tessellata*) in Bulgaria: Distribution and Morphology. *MERTENSIELLA*, 18, 288-297.
- Nöllert, A. (1981). Einige Bemerkungen zu den Landschildkröten Bulgariens. *Die Schildkröte, 3,* 5-15.
- Nöllert, A. (1983). Einige Bemerkungen zur Maurischen Eidechse, Podarcis taurica taurica (Pallas) in Südostbulgarien. Herpetofauna. Weinstadt., 5(25), 26-29.

- Nöllert, A., Nöllert, C. & A. Ritter (1986a). Einige Beobachtungen zur Herpetofauna der Bulgarischen Schwarzmeerküste und Südwestbulgariens. *Herpetofauna*, 8(42), 23–28.
- Nöllert, A., Nöllert, C. & A. Ritter (1986b). Einige Beobachtungen zur Herpetofauna der bulgarischen Schwarzmeerküste und Südwestbulgariens (Teil 2 – Die Reptilien). *Herpetofauna*, *8*, 30–34.
- Obst, F.J. (1978). Zur geographischen Variabilitat des Scheltopusik, *Ophisaurus apodus* (PALLAS). Zoologische Anhandlungen, 35(8), 129-140.
- Obst, F.J. (1981). Bemerkenswerte Schengen aus Bulgarien in unserer Sammlung: *Coluber rubrics* VENZMER und *Elaphe situla* (L.). *Zoologische Anhandlungen*, 8(17), 177-180.
- Papsdorf, H. (1971). Typhlops vermicularis und Gymnodactylus kotschyi bureschi aus Bulgarien. Aquarien-Terrarien, Leipzig, Jena, 18(11), 380.
- Popgeorgiev, G., Kornilev, Y., Natchev, N., Naumov, B., Ivanchev, I., Slavchev, M., Stoyanov, A. & Tzankov, N. (2017). Spatial Distribution of *Emys* orbicularis (L., 1758) and Mauremys rivulata (Valenciennes, 1833) in the Lower Veleka River, Bulgaria: First Observations. Acta zoologica bulgarica, Suppl. 10, 129-132.
- Rudloff, H.-W. (2007). Beitrag zur Verbreitungsgrenze der Kaspischen Bachschildkröten *Mauremys rivulata* an der Schwarzmeerküste Bulgariens. *Elaphe*, 15(4), 59-61.
- Rehak, J. (1986). Taxonomic Evaluation of Coluber rubriceps (Venzmer 1919) from Bulgaria. In Rocek, Z. (Ed.). *Studies in Herpetology*, pp. 289-292.
- Schlüter, U. (2005). Die Herpetofauna der Bulgarischen Schwarzmeerküste -Teil 1: Natrraum und Schildkröten. – *Elaphe*, 13(3), 48-56.
- Schlüter, U. (2005b). Die Herpetofauna der Bulgarischen Schwarzmeerküste -Teil 2: Echsen. – *Elaphe*, 13(4), 52-58.

- Schlüter, U. (2006a). Die Herpetofauna der Bulgarischen Schwarzmeerküste -Teil 3: Schlangen. *Elaphe*, 14(2), 59-66.
- Schlüter, U. (2006b). Die Herpetofauna der Bulgarischen Schwarzmeerküste - Teil 4: Amphibien. Elaphe, 14(3), 62-66.
- Speybroeck, J. (2005). Herpetological trip in southern Bulgaria (5 May - 15 May 2005). Herpetofauna of Europe, European Amphibians & Reptiles. Retrieved from hylawerkgroep.be.
- Stojanov, A., Tzankov, N. & Naumov, B. (2011). Die Amphibien und Reptilien Bulgariens. Frankfurt am Main, Chimaira, 588 p.
- Stoyneva, M. & Michev, T. (2007). Database of Bulgarian nonlotic wetlands and their biodiversity. In Michev, T. & Stoyneva, M.P. (Eds.). Inventory of Bulgarian Wetlands and their Biodiversity. Part 1: Non-Lotic Wetlands. Publ. House Svetlostrouy, Sofia, 364 pp. + CD supplement. ISBN: 978-954-9441-09-3.
- Telenchev, I., Simeonovska-Nikolova, D., Natchev, N. & Tzankov, N. (2015). A Preliminary Study on the Habitat Selection of European Glass Lizard (*Pseudopus apodus*) in Southeast Bulgaria. Annuaire de l'Université de Sofia "St. Kliment Ohridski", Faculte de Biologie, 100(4), 280-290.
- Thieme, U. (1986). Die amphibien- und reptilienfauna der südostbulgarischen Küste. Teil. IV. Reptilien III. Sauria, Berlin, 8(3), 3-6.
- Tzankov, N. & Stojanov, A. (2009). The European pond turtle in Bulgaria. In Rogner, M. (Ed.), European pond turtle Emys orbicularis. (pp. 216-218).
- Tzankov, N., Popgeorgiev, G., Kornilev, Y., Natchev, N., Stoyanov, A., Naumov, B. & Ivanchev, I. (2015). First survey on the invasive Pond slider (Trachemys scripta) in Bulgaria: historic development and current situation. Hyla, 2015(1), 18-27.

Chelonian library, Edition Chimaira, Frankfurt am Main, Germany.

- Uzunova, S. & Uzunov, S. (2004). Threatened species. Astea (Periodic Journal of Strandzha NP Directorate), XIX(1), 4. (In Bulgarian).
- Vergilov, V. & Natchev, N. (2018). Notes on the hatching phases and the size of the juveniles in the Snake-eyed skink *Ablepharus kitaibelii* (Bibron & Bory de Saint-Vincent, 1833). *Acta Scientifica Naturalis*, 5(1), 69-74.

Received: 01.07.2022 Accepted: 25.08.2022 **Appendix 1.** Published amphibian distributional records (1905-2015) in the Southern Black Sea Coast and Strandzha Nature Park, registered in the current study based on UTM grid (10x10 km).

Lissotriton vulgaris - NH30: "Vaya Lake, Bourgas" (Stoyneva & Michev, 2007); NG58: "Arkutino Swamp" (Buresch & Zonkow, 1941; Speybroeck, 2005; Schlüter, 2006b; Stoyneva & Michev, 2007); NG68: "Stomoplou Swamp", "wetlands at the mouth of Dyavolska River" (Stoyneva & Michev, 2007); NG85: "the mouth of Silistar River" (Stoyneva & Michev, 2007).

Triturus ivanbureshchi - NH30: "Vaya Lake, Bourgas" (Stoyneva & Michev, 2007); NG58: "Arkutino Swamp" (Speybroeck, 2005; Schlüter, 2006b; Stoyneva & Michev, 2007; "Alepou 2007); NG59: KLOOIPLEK, Swamp" (Stoyneva & Michev, 2007); NG68: "Primorsko" (Buresch & Zonkow, 1941; Speybroeck, 2005), "the mouth of Ropotamo River" (Speybroeck, 2005), "Stomoplou Swamp", "wetlands at the mouth of Dyavolska River" (Stoyneva & Michev, 2007).

Bombina bombina - NH30: "Burgas" (Beshkov & Nanev, 2002), "Vaya Lake, Bourgas" (Stoyneva & Michev, 2007); NG39: "Poda" (Stoyneva & Michev, 2007); NG58: "Arkutino Swamp" (Beshkov, 1961; Beshkov & Nanev, 2002; Speybroeck, 2005; Schlüter, 2006b; KLOOIPLEK, 2007); NG68: "the mouth of Ropotamo River" (Beshkov & Nanev, 2002; Stoyneva & Michev, 2007).

Bombina variegata - NG36: "Moryane PA" (Uzunova & Uzunov, 2004); NG65: "Kosti Village" - unconfirmed locality (after Uzunova & Uzunov, 2004).

Bufo bufo - NH30: "Burgas" (Batchvarov, 1963); NG36: "Mladezhka river" (Natchev et al., 2015), "Zvezdets Village" (Batchvarov, 1963); NG55: "Gramatikovo

Village" (Batchvarov, 1984); NG57: "Fazanovo Village, Pismenovo Village" "Arkutino 1984); NG58: (Batchvarov, Swamp" (Beškov, 1972; Speybroeck, 2005; Schlüter, 2006b), "Ropotamo" (Schlüter, 2006b); "Veselie Village" (Batchvarov, 1984); "Sozopol" (Batchvarov, NG59: 1963), "Alepou Swamp" (Stoyneva & Michev, 2007); NG65: "Kosti Village" (Buresch & Zonkow, 1942; Batchvarov, 1963; 1984; Speybroeck, 2005; Schlüter, 2006b); "Silkosia Reserve" (Schlüter, 2006b); NG66: "Izgrev Village" (Buresch & Zonkow, 1942; Batchvarov, 1984; Schlüter, 2006b); NG67: "Kiten" (Beškov, 1972), "Velika Village" (Batchvarov, 1984), "Karaagach wetlands" & (Stoyneva Michev, 2007); NG68: "Primorsko" (Batchvarov, 1963; 1984), "Stomoplou Swamp", "the mouth of Ropotamo River", "wetlands at the mouth of Dyavolska River" (Stoyneva & Michev, 2007); NG75: "Brodilovo Village" (Batchvarov, "Tsarevo" 1963); **NG76**: "Varvara (Batchvarov, 1984), Village" "Ahtopol" (Schlüter, 2006b); (Beshkov, 1993); NG85: "wetlands at the mouth of Boutamyata (Botamyata) River, Sinemorets Village", "waterspill at the mouth of Veleka River" (Stoyneva & Michev, 2007).

Bufotes viridis - NH30: "Burgas", "Vava Lake, Bourgas" (Stoyneva & Michev, 2007); NG36: "Mladezhka river" (Natchev et al., 2015), "Zvezdets Village", (Batchvarov, 1963); NG39: "Poda" (Stoyneva & Michev, 2007; Nachev et al., 2016); NG44: "Malko Tarnovo" (Buresch & Zonkow, 1942); NG55: "Gramatikovo Village" (Batchvarov, 1984); NG57: "Fazanovo Village, Pismenovo 1984); Village" (Batchvarov, NG58: "Arkutino Swamp" (Nöllert et al., 1986a; Stoyneva & Michev, 2007), "Veselie Village" (Batchvarov, 1984); NG59: "Sozopol" "Alepou (Batchvarov, 1963), Swamp" (Stoyneva & Michev, 2007); NG65: "Kosti Village" (Batchvarov, 1963; 1984; Speybroeck, 2005); NG66: "Izgrev Village" (Batchvarov, 1984); NG67: "Velika Village"

(Batchvarov, 1984), "Karaagach wetlands" (Stovneva Michev, 2007); NG68: & "Primorsko" (Batchvarov, 1963; 1984), "Stomoplou Swamp", "the mouth of Ropotamo River", "wetlands at the mouth of Dyavolska River" (Stoyneva & Michev, "Brodilovo Village" 2007); NG75: (Batchvarov, 1963); NG76: "Tsarevo" (Buresch & Zonkow, 1942; Batchvarov, 1984); NG85: "wetlands at the mouth of Boutamyata (Botamyata) River, Sinemorets Village", "waterspill at the mouth of Veleka River", "the mouth of Silistar River" (Stoyneva & Michev, 2007), "the mouth of Veleka River" (Speybroeck, 2005).

Pelobates syriacus - NH30: "Burgas" (Milchev & Kovachev, 2005); "Vyrli Bryag, Burgas" (Beshkov, 1961; 1984; 1985), "Vaya Lake, Bourgas" (Stoyneva & Michev, 2007); NG39: "Poda" and "Mandra wetlands" (Stovneva & Michev, 2007); NG49: "Rosenets Park" (Džukić et al, 2008); NG57: "the area around Pismenovo and Fazanovo Villages" (Milchev & Kovachev, 2005); NG58: "Arkutino Swamp" (Nöllert et al., 1986a; Speybroeck, 2005; Stoyneva & Michev, 2007), "the area near Veselie Village" (Milchev & Kovachev, 2005); NG59: "Alepou Swamp" (Stoyneva & Michev, 2007; Džukić et al, 2008); NG67: "Kiten" (Beškov, 1972); NG68: "near Arkutino" (Beškov, 1972; Belcheva al., 1984 1985; et 1977; KLOOIPLEK, 2007; Džukić et al, 2008), "the mouth of Ropotamo River" (Beshkov, 1961; 1984; 1985), "wetlands at the mouth of Dyavolska River", "Stomoplou Swamp", (Stoyneva & Michev, 2007; Džukić et al, 2008), "Maslen Nos Cape" (Beshkov, 1985; Beshkov & Nanev, 2002), "Primorsko" (Beshkov, 1984; 1985); NG76: "Tsarevo" (Džukić et al, 2008); NG85: "waterspill at the mouth of Veleka River" (Stoyneva & Michev, 2007), "Sinemorets" (Džukić et al, 2008), "Silistar Beach" (Mollov et al., 2007).

Pelophylax ridibundus - NH30: "Burgas" (Batchvarov, 1963), "Vaya Lake, Bourgas"

(Stoyneva & Michev, 2007); NG36: "fish farm near Mladezhko Village" and "Mladezhka River" (Natchev et al., 2015), "Zvezdets Village" (Batchvarov, 1963); NG39: "Poda" (Stoyneva & Michev, 2007); NG49: "Germitsa water basin, near Atia" Michev, 2007); (Stoyneva & NG55: "Gramatikovo Village" (Batchvarov, 1984); NG57: "Fazanovo Village, Pismenovo Village" 1984); (Batchvarov, NG58: "Arkutino Swamp" (Nöllert et al., 1986a; Speybroeck, 2005; Stoyneva & Michev, 2007; KLOOIPLEK, 2007), "Veselie Village" (Batchvarov, 1984), "Yasna Poliana Village" (Dimitrova, 1966); NG59: "Sozopol" "Alepou (Batchvarov, 1963), Swamp" (Stoyneva & Michev, 2007); NG65: "Kosti Village" (Batchvarov, 1963; 1984); NG66: "Izgrev Village" (Batchvarov, 1984); NG67: "Velika Village" (Batchvarov, 1984), "Karaagach wetlands" (Stoyneva & Michev, NG68: "Cape Korakya (north of 2007): Primorsko)" (Mollov, 2020), "Primorsko" (Batchvarov, 1963; 1984; Dimitrova, 1966), "Ropotamo" (Müller, 1939), "the forest near Ropotamo River" (Dimitrova, 1966; Speybroeck, 2005), "near Arkutino" (Speybroeck, 2005; KLOOIPLEK, 2007), "Stomoplou Swamp", "the mouth of Ropotamo River", "wetlands at the mouth of Dyavolska River" (Stoyneva & Michev, "Brodilovo 2007); NG75: Village" (Batchvarov, 1963); NG76: "Tsarevo" (Batchvarov, 1984), "Ahtopol" (Gvoždík & Šnajdr, 2001; Jablonski, 2006); NG84: "Rezovska River" (Gvoždík & Šnajdr, 2001); NG85: "Sinemorets Village" (Dimitrova, 1966; Gvoždík & Šnajdr, 2001), "wetlands at the mouth of Boutamyata (Botamyata) River, Sinemorets Village", "waterspill at the mouth of Veleka River" (Stoyneva & Michev, 2007), "the mouth of Veleka River" (Speybroeck, 2005; Jablonski, 2006).

P. cf. esculentus - NG58: "Arkutino Swamp" (Stojanov et al., 2011). Except this locality on Fig. 235 the authors give three more localities, which fall into quadrats: NG39, NG59, NG85.

Pelophylax bedriage - NG58: "Arkutino Swamp" (Lukanov et al., 2018).

Rana dalmatina - NH30: "Vaya Lake, Bourgas" (Stoyneva & Michev, 2007); NG36: "Mladezhka River" (Natchev et al., 2015); NG55: "Gramatikovo Village" (Batchvarov, 1984); NG57: "Fazanovo Village, Pismenovo Village" (Batchvarov, 1984); NG58: "Arkutino Swamp" (Stoyneva & Michev, 2007); NG59: "Alepou Swamp" (Stoyneva & Michev, 2007); NG66: "Izgrev Village" (Batchvarov, 1984); NG67: "Velika Village" (Batchvarov, 1984), "Karaagach wetlands" (Stoyneva & Michev, 2007); NG68: "near Arkutino Beach" (Nöllert et al., 1986a; Schlüter, 2006b; KLOOIPLEK, 2007), "Primorsko" (Cyren, 1941; Speybroeck, 2005; Schlüter, 2006b), "the mouth of Ropotamo River" (Speybroeck, 2005; Stoyneva & Michev, 2007), "Stomoplou Swamp", "wetlands at the mouth of Dyavolska River" (Stoyneva & Michev, 2007); NG76: "Tsarevo" (Cyren, 1941; Buresch & Zonkow, 1942; Batchvarov, 1984; Balej, 2006; Schlüter, 2006b); NG84: "Rezovo Village" (Buresch & Zonkow, 1942; Schlüter, 2006b); NG85: "near Sinemorets Village" (Jablonski, 2006; Schlüter, 2006b), "the lower reach of Veleka River" (Buresch Zonkow, 1942; Schlüter, 2006b), "wetlands at the mouth of Boutamyata (Botamyata) River, Sinemorets Village", "waterspill at the mouth of Veleka River" (Balej, 2006; Stoyneva & Michev, 2007).

Hyla orientalis -NH30: "Burgas" (Batchvarov, 1963), "Vaya Lake, Bourgas" Michev, 2007); NG36: (Stoyneva & "Zvezdets Village" (Batchvarov, 1963); NG39: "Poda" (Stoyneva & Michev, 2007; Dufresnes et al., 2015); NG55: "Gramatikovo Village" (Buresch & Zonkow, 1942; Schlüter, 2006b); NG58: "Arkutino Swamp" (Schlüter, 2006b; KLOOIPLEK, 2007); NG59: "Sozopol" (Batchvarov, 1963), "Alepou Swamp" (Stoyneva & Michev, 2007), "Chernomorets" (Dietrich, 1998); NG65: "Kosti Village" (Batchvarov, 1963); NG67: "Lozenets Village" (Schlüter, 2006b); NG68: "near Arkutino Beach" (KLOOIPLEK, 2007), "Primorsko" (Batchvarov, 1963; 1984; Speybroeck, 2005), "Stomoplou Swamp", "the mouth of Ropotamo River" (Stoyneva & Michev, "Brodilovo 2007); Village" NG75: (Batchvarov, 1963); NG76: "Tsarevo" (Buresch & Zonkow, 1942; Batchvarov, 1984; Schlüter, Balei, 2006; 2006b); NG85: "swamps near the mouth of Boutamyata (Botamyata) River, Sinemorets Village", "waterspill at the mouth of Veleka River", "the mouth of Silistar River" (Stoyneva & Michev, 2007), "Silistar" (Dufresnes et al., 2015).

Appendix 2. Published reptilian distributional records (1903-2022) in the Southern Black Sea Coast and Strandzha Nature Park, registered in the current study based on UTM grid (10x10 km).

"Burgas" Testudo graeca NH30: -(Kovatscheff, 1903; Schluter, 2005a), "Vaya Lake, Bourgas" (Stoyneva & Michev, 2007); NG39: "Kraymorie" (Nöllert, 1981; Schluter, 2005a); NG44: "Malko Tarnovo" (Buresch & Zonkow, 1933); NG59: "Sozopol" (Kovachev, 1912; Schluter, 2005a); NG66: "Izgrev Village" (Balej, 2006); NG68: "near the mouth of Ropotamo River" (Speybroeck, 2005; Mollov, 2016), "Kitka Peak, north of Primorsko" (Balej, 2006), "near Arkutino Beach" (Nöllert et al., 1986b; KLOOIPLEK, 2007), "near Primorsko" (Speybroeck, 2005); NG76: "Tsarevo" (Buresch & Zonkow, 1933; Schluter, 2005a), "Papia Peak, north of Brodilovo" (Drenski, 1955; Balej, 2006), "Ahtopol" (Gvoždík & Šnajdr, 2001); NG85: "Sinemorets Village" (Gvoždík & Šnajdr, 2001; Balej, 2006), "the mouth of Veleka River" (Jablonski, 2006); NG84: "Rezovo Village" (Gvoždík & Šnajdr, 2001).

Testudo hermanni - **NH30**: "Burgas" (Kovachev, 1912; Buresch & Zonkow, 1933; Schluter, 2005a), "Vaya Lake, Bourgas"

2007); NG39: (Stoyneva & Michev, "Kraymorie" (Nöllert, 1981; Schluter, 2005a); NG55: "Gramatikovo Village" (Buresch & Zonkow, 1933); NG58: "near Arkutino Swamp" (Nöllert, 1981; Nöllert et al., 1986b; Speybroeck, 2005; Schluter, 2005a); NG59: "Sozopol" (Kovachev, 1912; Schluter, 2005a); NG68: "near the mouth of Ropotamo River" (Bartoshik et al., 1981; Speybroeck, 2005), "Kitka Peak, north of Primorsko" (Balej, 2006), "near Primorsko" (Speybroeck, 2005); NG76: "Tsarevo" (Buresch & Zonkow, 1933), "Ahtopol" (Gvoždík & Šnajdr, 2001); NG84: "Rezovo Village" (Buresch & Zonkow, 1933; Gvoždík & Šnajdr, 2001); NG85: "Sinemorets Village" (Gvoždík & Šnajdr, 2001; Balej, 2006).

Emys orbicularis -**NH30**: "Burgas" (Buresch & Zonkow, 1933), "Vaya Lake, Bourgas" (Stoyneva & Michev, 2007); NG36: "fish farm near Mladezhko Village" and "Mladezhka river" (Natchev et al., 2015); NG39: "Poda" (Stoyneva & Michev, 2007) "near the oil refinery in Burgas" (Tzankov & Stojanov, 2009); NG44: NW of Malko Tarnovo (Boev et al., 2008); NG49: the mouth of the river near Kraymorie (Nöllert et al., 1986b), Kraymorie (Schluter, 2005a); NG55: "Veleka River near Gramatikovo Village" (Buresch & Zonkow, 1933); NG58: "Arkutino Swamp" (Beshkov, 1955; Nöllert et al., 1986b; Thieme, 1986; Speybroeck, 2005; Schlüter, 2005; KLOOIPLEK, 2007); "Alepou Swamp" (Thieme, 1986, Schluter, 2005a, Stojanov et al., 2011), "Velyov Vir Reserve" (Tzankov & Stojanov, 2009); NG59: "Alepou Swamp", (Stoyneva & Michev, 2007), "Sozopol" (Buresch & Zonkow, 1933; Lenk al., 1998; Ayaz et al., et 2007); "Chernomorets" (Dietrich, 1998); NG65: "Veleka River near the villages of Kosti and Bulgari" (Buresch & Zonkow, 1933); NG67: "Karaagach Swamp" (Stoyneva & Michev, 2007); NG68: "Stomoplou Swamp", "the mouth of Ropotamo River", "wetlands at the mouth of Dyavolska River" (Stoyneva & Michev, 2007), "Primorsko" (Ayaz et al.,

2007), "Ropotamo River" (Beshkov, 1955; Bartosik, 1981; Thieme, 1986; Avaz et al., 2007); NG75: "near Brodilovo Village" (Jablonski, 2006; Mollov et al., 2021), "Veleka River - 1-4 km before the mouth" (Beškov, 1987; Popgeorgiev et al., 2017; Mollov et al., 2021), "Veleka River" (Schlüter 2005, Rudloff, 2007; Mollov et al., 2021); "waterspill at the mouth of Veleka al., 2021); NG76: River" (Mollov et "Tsarevo" (Buresch & Zonkow, 1933; Beshkov, 1955; Kirin, 2001; Balej, 2006), "Ahtopol" (Beškov, 1987; Thieme, 1986; Jablonski, 2006; Ayaz et al., 2007; Mollov et al., 2021), "the rivulet N of Ahtopol" "natural (Beškov, 1987), monument "Nakovo Kladenche"" (Mollov et al., 2021); NG84: "the lower reach of Rezovska River" (Buresch & Zonkow, 1933); NG85: "Silistar" (Mollov et al., 2021), "wetlands at the mouth of Boutamyata (Botamyata) River, Sinemorets Village", "waterspill at the mouth of Veleka River", "the mouth of Silistar River" (Gvoždík & Šnajdr, 2001; Stoyneva & Michev, 2007; Mollov et al., 2021); "the lower reaches of the Veleka River" (Tzankov et al., 2015; Mollov et al., 2021).

Kornilev et al. (2017, Appendix 3) provide previously unpublished distribution data for *Emys orbicularis*, based on the 1×1 km MGRS grid (Military Grid Reference System, UTM zone 35N, datum WGS 1984) with cell names and the X, Y coordinates of the centroids. We separated all localities from the Black Sea Coast and Strandzha NP and are given below.

Square	X (centroid)	Y (centroid)
NG6699	27.841494	42.174556
NG7617	27.865462	42.156366
NG7635	27.889415	42.13817
NG7645	27.901515	42.138075
NG7643	27.901259	42.120065
NG7633	27.889163	42.120159
NG7661	27.925189	42.101861
NG7596	27.960787	42.056537
NG7576	27.936619	42.056737

Distribution of the Amphibians and Reptiles along the Southern Black Sea Coast and Strandzha...

NC	G8532	28.008551	42.020101	NG5851	27.673144	42.283743
NC	G6680	27.828331	42.093595	NG5861	27.685272	42.283671
NC	G4439	27.525219	41.996311	NG5823	27.636942	42.301962
NC	G5790	27.720528	42.184386	NG6815	27.746336	42.319314
NC	G7642	27.901132	42.111059	NG5888	27.710237	42.346562
	G8448	28.020053	41.983973	NG5980	27.710439	42.364573
	G5689	27.708319	42.175456	NG7608	27.85348	42.165462
	G6685	27.828917	42.138623			
	G6696	27.841136	42.14754	Mauremys rive	ulata - NG68: "	The road near
	G7519	27.864482	42.084322	0	mp″ (Bartosik,	
	G8507	27.973008	42.06544		nouth of Ropo	
	G7566	27.924535	42.056835); NG75 : "Velek	
	G8418	27.983843	41.984289			
	G8419	27.983982	41.993295		he mouth" (B	
	G8428	27.995913	41.984185		t al., 2017; Mollo	
	G8515	27.984815	42.047327	"Veleka River	r (Schluter, 20	05a; Rudloff,
	G3923	27.394868	42.393112	2007); NG76:	"Ahtopol" (Be	eshkov, 1985;
	G3932	27.406959	42.384064	Beškov, 1987; 7	Гhieme, 1986; Fr	itz & Wischuf,
	G5952 G5954	27.674394	42.400814		v & Nanev, 2	
	G5944	27.662244	42.400814		ulet N of Ahtop	
	55944 55945	27.662339	42.400885	,	km NW of Ahto	
	35945 35897					± `
		27.722273	42.337481	1987), "natu		
	G6805	27.734202	42.319393		(Stoyneva & N	
	G6744	27.781515	42.220012		09; Mollov et al.,	,
	G6734	27.7694	42.220094	"the lower :	reach of Rezo	ovska River″
	G6811	27.745911	42.283293	(Buresch & Ze	onkow, 1933; B	eshkov, 1955;
	G3979	27.456006	42.446921	1985; Beškov,	1987; Schluter,	2005a), "near
	G3953	27.431316	42.392981		ge" (Jablonski,	,
	G4927	27.516657	42.428652	ç	lov et al., 2021),	,
	G6803	27.733993	42.301382	•	Boutamyata (Bota	
	G6804	27.734097	42.310387		•	•
	G5883	27.70973	42.301534		illage", "the lo	
	G5896	27.72217	42.328475		(Beškov, 1987),	
	G5970	27.698296	42.364647		Veleka River", "	
	G4799	27.600205	42.266135	Silistar River"	(Stoyneva & N	/lichev, 2007),
	G4789	27.588081	42.266198	"the lower re	eaches of the V	'eleka River"
	G6708	27.73347	42.256354	(Tzankov et al.	, 2015).	
	G6718	27.745593	42.256276	,	,	
	G5779	27.697202	42.265587	Kornilev et	al. (2017, Appen	dix 3) provide
	G4897	27.60089	42.338181	previously unp	oublished distrib	ution data for
	G4896	27.600804	42.329175		ulata, based on	
	G5805	27.612854	42.320105		lilitary Grid Refe	
	G5804	27.612766	42.3111	0 (N, datum WGS 1	2
	G5814	27.6249	42.311034		he X, Y coord	,
	G5824	27.637033	42.310967			
	G6835	27.770605	42.319154		separated all loca	
	G6826	27.758579	42.3282		st and Strandzha	a NP and are
	G4861	27.563992	42.284332	given below.		
	G5850	27.673049	42.274737			
	G5841	27.661017	42.283813	Square	X (centroid)	Y (centroid)
	55882	27.709629	42.292529	NG7596	27.960787	42.056537
NC	G5873	27.697599	42.301609	NG7597	27.960923	42.065542

NG7587	27.948837	42.065643
NG7577	27.936752	42.065742
NG7576	27.936619	42.056737
NG7661	27.925189	42.101861
NG7671	27.937282	42.101763
NG7556	27.912451	42.056931
NG7566	27.924535	42.056835
NG7519	27.864482	42.084322
NG8437	28.007841	41.975075
NG8419	27.983982	41.993295
NG8409	27.97191	41.993398
NG8418	27.983843	41.984289

Psedopus apodus - NH30: "Burgas" (Kovachev, 1905; 1912; Buresch & Zonkow, 1933, Buresh & Popov, 1963), "Vaya Lake, Bourgas" (Stoyneva & Michev, 2007); NG39: "Poda" (Kovachev, 1912; Buresch & Zonkow, 1933; Telenchev et al., 2015), "Izvorska Reka River (Telenchev et al., 2015); NG49: "Otmanli Park, near Atia Village" (Beshkov, 1973; Telenchev et al., 2015); "Kraymorie" (Schlüter, 2005b); NG58: Swamp" "Arkutino (Beshkov, 1973; Michev, 2007); Stoyneva & NG59: "Sozopol" (Kovatscheff, 1903; 1905; 1912; Buresch & Zonkow, 1933, Buresh & Popov, 1963; Beshkov, 1993; Schlüter, 2005b); NG65: "Kosti Village" (Drenski, 1955); NG66: "Izgrev Village" 2006); (Balej, **NG67**: "Kiten" (Bischoff, 1969; Obst, 1978), "near Lozenets Village" (Bartoshik et al., 1981; Belcheva et al., 1988); NG68: "near Arkutino" (Speybroeck, 2005; KLOOIPLEK, 2007), "near the mouth of Ropotamo River" (Beshkov, 1973; Bartosik, 1981; Bartoshik et al., 1981; Speybroeck, 2005), "Maslen Nos Cape" (Beshkov, 1973), "Primorsko" (Bischoff, 1969; Obst, 1978; Beshkov, 1985; Beshkov & Nanev, 2002; Schlüter, 2005b); NG76: "Tsarevo" (Cyren, 1941); "Ahtopol" (Schlüter, 2005b); NG84: "Rezovo" (Buresch & Zonkow, 1933; Gvoždík & Šnajdr, 2001; Telenchev et al., 2015); NG85: "waterspill at the mouth of Veleka River" (Stoyneva & Michev, 2007).

Anguis colchicus - NH30: "Burgas" (Schlüter, 2005b); "Vaya Lake, Bourgas" (Stoyneva & Michev, 2007); NG36:

"Mladezhko Village" (Jablonski et al., 2016); NG44: "Malko Tarnovo" (Buresch & Zonkow, 1933); NG45: "area around Stoilovo Village" (Beschkov, 1966, p. 190, fig. 3); NG46: "area around Kalovo and Zebernovo Villages" (Beschkov, 1966, p. 190, fig. 3); NG49: "Rosenets Park" (Jablonski et al., 2016); NG54: "Slivarovo Village" (Jablonski et al., 2016); NG55: "area around Gramatikovo Village" (Buresch & Zonkow, 1933; Beschkov, 1966, p. 190, fig. 3; Mollov, 2010; Jablonski et al., 2016); NG56: "area around Kondolovo Village" (Buresch & Zonkow, 1933; Jablonski et al., 2016); NG65: "Kosti Village" (Speybroeck, 2005), "area Kosti and Bulgari Villages" around (Buresch & Zonkow, 1933; Beschkov, 1966, p. 190, fig. 3), "Silkosia Reserve" (Jablonski et al., 2016), "Marina Reka PA" (Mollov, 2016); NG66: "Izgrev Village" (Jablonski et al., 2016); NG67: "Kiten" (Bischoff, 1969); NG68: "area of the mouth of Ropotamo River" (Beschkov, 1966, p. 190, fig. 3; Bartosik, 1981; Jablonski et al., 2016), (Bischoff, "Primorsko" 1969); NG75: "Brodilovo Village" (Jablonski et al., 2016); NG85: "Sinemorets" (Jablonski et al., 2016).

Ablepharus kitaibelii - NG44: "Malko Tarnovo" (Buresch & Zonkow, 1933); NG58: "Arkutino" (Nöllert et al., 1986b; Moeller, 1990); NG65: "Bulgari Village" (Buresch & Zonkow, 1933); NG66: "Izgrev Village" (Balej, 2006); NG58: "Arkutino" (Schlüter, 2005b); NG68: "near the mouth of Ropotamo River" (Bartosik, 1981; Bartoshik et al., 1981), "Primorsko" (Bischoff, 1969); NG75: "between Ahtopol and Sinemorets Village" (Jablonski, 2006); NG76: "Brodilovo", "Ahtopol" (Vergilov & Natchev, 2018); NG84: "Rezovo Village" (Buresch & Zonkow, 1933); "Rezovska reka River" (Schlüter, 2005b).

Mediodactylus daniliewskii - NH30: "Burgas" (Kovachev, 1912; Buresch & Zonkow, 1933, Beutler, 1981; Schlüter, 2005b), "Vaya Lake, Bourgas" (Stoyneva & Michev, 2007); NG59: "Chernomorets" (Schlüter, 2005b); "Sozopol" (Kovachev, 1912; Buresch & Zonkow, 1933, Müller, 1939; Beutler, 1981; Beshkov, 1993; Schlüter, 2005b), "Kavatsite-Djuni" (Schlüter, 2005b); "St. Ivan Island near Sozopol" (Buresch & Zonkow, 1933; Müller, 1939; Schlüter, 2005b); NG68: "near Arkutino Beach" (Bartosik, 1981; Nöllert et al., 1986b; KLOOIPLEK, 2007), "St. Thomas Island (Zmyiski ostrov)" (Müller, 1939; Kabisch, 1972; Schlüter, 2005b), "Cape Maslen Nos" (Papsdorf, 1971; Bischoff, 1969; Nöllert et al., 2005b), "Primorsko" 1986b; Schlüter, (Beutler, 1981; Beshkov, 1993; Speybroeck, 2005; Schlüter, 2005b); NG76: "Tsarevo" (Balej, 2006).

Darevskia praticola - NG65: "Kosti Village" (Speybroeck, 2005); NG84: "near Rezovo Village" (Buresch & Zonkow, 1933); "Rezovska reka River" (Schlüter, 2005b).

Lacerta agilis - NG44: "Malko Tarnovo" (Buresch & Zonkow, 1933).

Lacerta trilineata - NH30: "Burgas" (Buresch & Zonkow, 1933; Kradorf, 1986); NG39: "Kraymorie" (Nöllert et al., 1986b); NG59: "Sozopol" (Kovachev, 1912; Buresch & Zonkow, 1933; Bartosik, 1981; Schlüter, 2005b); NG68: "Arkutino Beach" (Nöllert et al., 1986b; Speybroeck, 2005), "near the mouth of Ropotamo River" (Speybroeck, 2005); NG76: "Tsarevo" (Cyren, 1941).

"Burgas" Lacerta viridis _ NH30: (Kovachev, 1912; Donev et al., 2005; Nachev 2016), "Vaya Lake, et al., Bourgas" (Stoyneva & Michev, 2007); NG36: "fish farm near Mladezhko Village" (Natchev et al., 2015); NG39: "Poda" (Drenski, 1955; Speybroeck, 2005); NG49: "Chernomorets", "Kraymorie" (Schlüter, 2005b); NG55: "Gramatikovo Village" (Angelow et al., 1972); NG58: "near Arkutino Swamp" (Schlüter, 2005b; Speybroeck, 2005); NG59: "Kavatsite, Sozopol" (Schlüter, 2005b); NG65: "Kosti Village" (Speybroeck, 2005); NG66: "Izgrev Village" (Balej, 2006); NG67: "near Lozenets Village" (Bartoshik et al., 1981); NG68: "Arkutino Beach" (Schlüter, 2005b; Speybroeck, 2005; KLOOIPLEK, 2007), "near the mouth of Ropotamo River" (Bartoshik et al., 1981), "Cape Maslen Nos" (Bischoff, 1969), "Primorsko" (Cyren, 1941; Bischoff, 1969; Schlüter, 2005b; Speybroeck, 2005); NG75: "near Brodilovo Village" (Jablonski, 2006); NG76: "Tsarevo" (Buresch & Zonkow, 1933), "Papia Peak, north of Brodilovo" (Balej, 2006), "Ahtopol" (Gvoždík & Šnajdr, 2001; Schlüter, 2005b), NG84: "near Rezovo Village" (Buresch & Zonkow, 1933; Gvoždík & Šnajdr, 2001), "the NG85: mouth of Silistar River" (Stoyneva & Michev, 2007), "near Sinemorets Village" (Jablonski, 2006), "the mouth of Veleka River" (Jablonski, 2006).

Podarcis tauricus - NG30: "Burgas" (Kovachev, 1912); NG39: "Poda" (Buresch Zonkow, 1933); NG59: "Sozopol" & (Kovachev, 1912; Buresch & Zonkow, 1933; Schlüter, 2005b); NG67: "near Lozenets Village" (Bartoshik et al., 1981); NG68: "Arkutino area" (Buseke, 1982; Nöllert, 1983; Schlüter, 2005b), "near the mouth of Ropotamo River" (Bartoshik et al., 1981), "Cape Maslen Nos" (Bischoff, 1969), "Primorsko" (Cyren, 1941; Bischoff, 1969; Speybroeck, 2005); NG76: "Tsarevo" (Buresch & Zonkow, 1933, Balej, 2006), "Ahtopol" (Buresch & Zonkow, 1933; Gvoždík & Šnajdr, 2001; Schlüter, 2005b; Jablonski, 2006); NG84: "Rezovo Village" (Buresch & Zonkow, 1933; Gvoždík & Šnajdr, 2001; Jablonski, 2006).

Podarcis muralis - NH30: "Burgas" (Kovachev, 1905; Buresch & Zonkow, 1933; Schlüter, 2005b), "Vaya Lake, Bourgas" (Stoyneva & Michev, 2007); NG44: "Malko Tarnovo" (Buresch & Zonkow, 1933); NG65: "Kosti Village" (Speybroeck, 2005); NG68: "Arkutino area" (Buseke, 1982; Nöllert et al., 1986b; Schlüter, 2005b; KLOOIPLEK, 2007), "near the mouth of Ropotamo River" (Bartoshik et al., 1981; Koynova et al., 2022), "Primorsko" (Cyren, 1941; Bischoff, 1969; Schlüter, 2005b; Speybroeck, 2005); NG76: "Tsarevo" (Buresch & Zonkow, 1933, Belcheva et al., 1989; Balej, 2006), "Ahtopol" (Buresch & Zonkow, 1933; Gvoždík & Šnajdr, 2001; Schlüter, 2005b), "Brodilovo Village" (Buresch & Zonkow, 1933); NG84: "near Rezvo Village" (Buresch & Zonkow, 1933; Gvoždík & Šnajdr, 2001; Jablonski, 2006).

Podarcis erhardii - NG76: "Varvara Village" (Koynova et al., 2022).

Xerotyphlops vermicularis - NG58: "Coast north of Arkutino and south of Shofyorski Beach" (Thieme, 1986); NG59: "St. Ivan Island, near Sozopol" (Buresch & Zonkow, 1933; Beshkov, 1956; 1961; 1985), "south of Sozopol" (Beshkov, 1985; Beshkov & Nanev, 2002); NG67: "Kiten Village" (Papsdorf, 1971); NG68: "Mainland seaside vis-à-vis St. Thomas Island (Zmiyski Ostrov)" (Beshkov, 1985; Jablonski et al., 2019b), "abandoned hotel complex "Zname na Mira"" (Jablonski et al., 2019b), "near Arkutino Beach" (Bartoshik, 1981; Kühnemann, 1981; Buseke, 1982), "near the mouth of Ropotamo River" (Beshkov, 1985), "Ropotamo River valley" (Čihař, 1989), "Maslen Nos Cape" (Beshkov, 1956; 1961), "Unfinished hotel complex "Perla 2" (1.5 km north of Primorsko)" (Jablonski et al., 2019b); NG75: "A brook valley between Ahtopol and Veleka River" (Čihař, 1989).

Coronella austriaca - NG58: "Yasna Poliana Village" (Kovachev, 1912; Buresch & Zonkow, 1934; Schlüter, 2006a); NG59: "Sozopol" (Kovachev, 1912; Buresch & Zonkow, 1934; Schlüter, 2006a).

Platyceps collaris - NG37: "near Indzhe Voyvoda Village, Strandzha Mts." (Milchev, 2021); NG58: "Arkutino Swamp" (Beshkov, 1985; 2015; Schlüter, 2006a); NG59:

"Sozopol" (Beshkov, 2015); NG67: "near Lozenets Village" (Bartoshik et al., 1981; Rehak, 1985; Beshkov, 1985; 2015; Schlüter, 2006a), "near Primorsko" (Obst, 1981; Rehak, 1985; Speybroeck, 2005; Schlüter, 2006a); "near NG68: Arkutino Beach" (KLOOIPLEK, 2007), "near the mouth of Ropotamo River" (Bartoshik & Beshkov, 1979; Bartoshik et al., 1981; Rehak, 1985; Beshkov, 1985; 2015), "Primorsko" (Obst, 1981; Beshkov, 1985; 2015); NG75: "south of the town of Ahtopol" (Milchev, 2021); NG76: "Ahtopol" (Rehak, 1985; Schlüter, 2006a; Beshkov, 2015).

Platyceps najadum - NG59: "Sozopol" (Kovatscheff, 1903; Kovachev, 1905; 1912 Buresch & Zonkow, 1934; Schlüter, 2006a, p. 64, Fig. 10). This locality is unconfirmed according to Naumov et al. (2007).

Dolichophis caspius - NH30: "Burgas" (Buresch & Zonkow, 1934; Nachev et al., 2016), "Vaya Lake, Bourgas" (Stoyneva & 2007); NG58: "Yasna Poliana Michev, Village" (Kovachev, 1912); NG59: "Sozopol" (Müller, 1939; Schlüter, 2006a); NG66: "Izgrev Village" (Balej, 2006); NG67: "near Lozenets Village" (Bartoshik et al., 1981); NG68: "near Arkutino" (Speybroeck, 2005; KLOOIPLEK, 2007), "near the mouth of Ropotamo River" (Beshkov, 1964; Bartoshik et al., 1981; Speybroeck, 2005), "Kitka Peak, north of Primorsko" (Balej, 2006), "near Primorsko" (Speybroeck, 2005); NG75: "between Ahtopol and Sinemorets Village" (Jablonski, 2006); NG76: "Tsarevo" (Buresch & Zonkow, 1934; Kirin, 1994b; Balej, 2006), "Ahtopol" (Buresch & Zonkow, 1934; Schlüter, 2006a); NG85: "waterspill at the mouth of Veleka River" (Stoyneva & Michev, 2007), "near Sinemorets Village" (Jablonski, 2006).

Elaphe sauromates - NH30: "Burgas" (Kovachev, 1912; Buresch & Zonkow, 1934; Schlüter, 2006a), "Vaya Lake, Bourgas" (Stoyneva & Michev, 2007); NG39: "Poda"

(Stoyneva & Michev, 2007; Nachev et al., 2016; Jablonski et al., 2019a); NG58: "near Arkutino Swamp" (Speybroeck, 2005; Schlüter, 2006a); NG59: "Sozopol" (Müller, 1939; Schlüter, 2006a), "Alepou Swamp", (Buseke, 1982; Stoyneva & Michev, 2007), "Dyuni" (Jablonski et al., 2019a); NG65: "Kosti Village" (Schlüter, 2006a); NG67: "Kiten" (Beshkov, 2015); NG68: "Ropotamo" NG76: (Bartosik, 1981); "Ahtopol" (Schlüter, 2006a).

Natrix natrix - NH30: "Burgas" (Kovachev, 1912; Cyren, 1941; Buresch & Zonkow, 1934), "Vava Lake, Bourgas" (Stoyneva & Michev, 2007); NG36: "fish farm near Mladezhko Village" and "Mladezhka river" (Natchev et al., 2015); NG39: "Poda" (Stoyneva & Michev, 2007; Nachev et al., 2016); "Mandra Lake" (Schlüter, 2006a); NG44: "Malko Tarnovo" (Guicking et al., 2006); NG58: "Arkutino Swamp" (Nöllert et al., 1986a; 1986b; Speybroeck, 2005; Schlüter, 2006a; Stovneva Michev, 2007); & NG59: "Sozopol" (Buresch & Zonkow, 1934), "Alepou Swamp" (Stoyneva & Michev, "Chernomorets" (Dietrich, 1998); 2007); NG66: "Izgrev Village" (Balej, 2006); NG67: River" (Michev, "Karaagach 1958), "Karaagach Swamp" (Stoyneva & Michev, 2007), "Lozenets" (Schlüter, 2006a); NG68: "Arkutino area" (Buseke, 1982; Schlüter, 2006a; KLOOIPLEK, 2007), "St. Thomas Island (Zmiyski ostrov)" (Müller, 1939), "Primorsko" (Buresch & Zonkow, 1934; Speybroeck, 2005), "near the mouth of Ropotamo River" (Bartoshik et al., 1981; Spevbroeck, 2005; Schlüter, 2006a), "Stomoplou Swamp", "the mouth of Ropotamo River", "wetlands at the mouth of Dyavolska River" (Stoyneva & Michev, 2007), "Ropotamo" (Bartosik, 1981); NG75: "between Ahtopol and Sinemorets Village" and "near Brodilovo Village" (Jablonski, "Tsarevo" (Buresch 2006); NG76: Zonkow, 1934; Batchvarov & Kirin, 1994; Balej, 2006; Schlüter, 2006a), "Ahtopol" (Gvoždík & Šnajdr, 2001); NG84: "Rezovo

Village" (Buresch & Zonkow, 1934; Gvoždík & Šnajdr, 2001; Jablonski, 2006); NG85: "Sinemorets" (Buresch & Zonkow, 1934), "wetlands at the mouth of Boutamyata (Botamyata) River, Sinemorets Village", "waterspill at the mouth of Veleka River" (Balej, 2006; Jablonski, 2006; Schlüter, 2006a), "the mouth of Silistar River" (Stoyneva & Michev, 2007).

tessellata "Burgas" Natrix -**NH30**: (Kovachev, 1912; Buresch & Zonkow, 1934; Schlüter, 2006a), "Vaya Lake, Bourgas" & Michev, 2007); NH31: (Stoyneva "Atanasovsko Ezero Reserve" (Michev, 2003); NG36: "Mladezhko Village" (Naumov et al., 2011); NG39: "Mandra Lake" (Buresch & Zonkow, 1934; Stoyneva & Michev, 2007), "Poda" (Speybroeck, 2005; Stoyneva & Michev, 2007; Brischoux & Kornilev, 2014; Nachev et al., 2016), "Tvarditsa Village" (Naumov et al., 2011); NG46: "Kalovo Village" (Naumov et al., 2011); NG47: "Yasna Poliana reservoir" (Naumov et al., 2011); NG48: "Novo Panicharevo Reservoir" (Naumov et al., 2011); NG49: "Kraymorie" (Nöllert et al., 1986b; Schlüter, 2006a), "Rosen Village" (Schlüter, 2006a), "Tsiganski Zaliv Cove" (Naumov et al., 2011); NG55: "Gramatikovo Village" (Buresch & Zonkow, 1934); NG57: "Fazanovo Village" (Naumov et al., 2011); NG58: "the left bank of Ropotamo River near to the mouth (Bartosik et al. 1981), "Arkutino Swamp" (Nöllert et al., 1986b; Schlüter, 2006a; Stoyneva & Michev, 2007), "Yasna Poliana Village" (Kovachev, 1912; Buresch & Zonkow, 1934), "Alepu Swamp" (Naumov et al., 2011); NG59: "Sozopol" (Kovachev, 1912; Buresch & Zonkow, 1934; Balej, 2006; Guicking et al., 2006; Jablonski, 2006; Schlüter, 2006a), "Kavatsite" (Kabisch, 1966), "St. Ivan Island, near Sozopol" (Müller, 1939), "Chernomorets" (Dietrich, "Alepou Swamp" 1998), (Stoyneva & Michev, 2007); NG65: "Kosti Village" (Balej, 2006; Jablonski, 2006); NG67: "Wetlands Karaagach" (Stoyneva & Michev, 2007);

"near Lozenets Village" (Bartoshik et al., 1981), "between Fazanovo and Velika Villages" and "Arapya Cove" (Naumov et al., 2011); NG68: "Arkutino area" (Buseke, 1982; Speybroeck, 2005), "St. Thomas Island (Zmiyski ostrov)" (Hecht, 1930; Müller, 1939; Kabisch, 1972; Brecko et al., 2011), "near the mouth of Ropotamo River" (Bartoshik et al., 1981; Speybroeck, 2005; Brecko et al., 2011), "Stomoplou Swamp", "the mouth of Ropotamo River" (Beshkov & Nanev, 2002; Balej, 2006; Jablonski, 2006; Schlüter, 2006a; Stovneva & Michev, 2007), "wetlands at the mouth of Dyavolska River" (Stoyneva & Michev, 2007), "Kitka Peak, north of Primorsko" (Balej, 2006), "Primorsko" (Balej, 2006; Jablonski, 2006; Brecko et al., 2011); NG75: "Brodilovo Village" (Balej, 2006; Jablonski, 2006); NG76: "Tsarevo" (Kirin, 1994a; Balej, 2006; Jablonski, 2006), (Buresh & 1934; "Ahtopol" Zonkow, Gvoždík & Šnajdr, 2001; Balej, 2006; Jablonski, 2006; Schlüter, 2006a); NG84: "the lower reach of Rezovska River" (Buresch & Zonkow, 1934; Gvoždík & Šnajdr, 2001; 2006a); NG85: "Sinemorets" Schlüter, (Buresch & Zonkow, 1934; Schlüter, 2006a), "wetlands at the mouth of Boutamyata (Botamyata) River, Sinemorets Village", "waterspill at the mouth of Veleka River", "the mouth of Silistar River" (Stoyneva & Michev, 2007), "the mouth of Veleka River" (Speybroeck, 2005).

Malpolon insignitus - NG45: "15 km northeast from Malko Tarnovo on the road towards "Kachul" locality" (Beškov et al., 1967); NG58: "near Arkutino" (Beshkov & Dushkov, 1981; Bartosik, 1981; Buseke, 1982; Nöllert et al., 1986b; Schlüter, 2006a); NG59: "Sozopol" (Buresch & Zonkow, 1934; Schlüter, 2006a); NG67: "Lozenets Village" (Schlüter, 2006a); NG68: "Maslen Nos Cape" (Buresch & Zonkow, 1934), "near Ropotamo" (Beshkov, 1964), "near Primorsko" (Speybroeck, 2005; Schlüter, 2006a); NG75: "near Brodilovo Village" (Jablonski, 2006); NG76: "Tsarevo" (Kirin, 1994b); **NG74-NG84**: "Rezovska River" (Beshkov & Nanev, 2002); **NG84**: "Rezovo" (Buresch & Zonkow, 1934; Schlüter, 2006a).

Zamenis longissimus - NH30: "Vaya Lake, Bourgas" (Stoyneva & Michev, 2007); NG39: "Mandra wetlands" (Stoyneva & Michev, Tarnovo" 2007); NG44: "near Malko Zonkow, 1934); (Buresch & NG58: "Arkutino Swamp" (Stoyneva & Michev, 2007); NG65: "Kosti Village" (Speybroeck, 2005); NG68: "near the mouth of Ropotamo River" (Müller, 1939; Bartoshik et al., 1981, Beshkov & Dushkov, 1981), "near Arkutino Beach" (KLOOIPLEK, 2007), "Maslen Nos cape" (Buresch & Zonkow, 1934), "near Primorsko" (Speybroeck, 2005); NG76: "Tsarevo" (Balej, 2006), "Ahtopol" (Gvoždík & Šnajdr, 2001); NG74: "Rezovo Village" (Gvoždík & Šnajdr, 2001); NG85: "near Village" (Jablonski, Sinemorets 2006), "wetlands at the mouth of Boutamyata (Botamyata) River, Sinemorets Village", "waterspill at the mouth of Veleka River", "the mouth of Silistar River" (Stoyneva & Michev, 2007).

Zamenis situla - NG58: "Arkutino" (Bartosik, 1981); NG59: "Sozopol" (Kovachev, 1905; 1912; Buresch & Zonkow, 1934; Beshkov, 1961; 1985; 2015; Thieme, 1986; Moravec & Böhme, 2003; Schlüter, 2006a), "a cemetary park near Kavatsite Camping" (Buseke, 1982; Schlüter, 2006a); NG68: "near Primorsko" (Obst, 1981).

Vipera ammodytes - NH30: "Burgas" (Kovachev, 1905; 1912; Buresch & Zonkow, 1932), "Vaya Lake, Bourgas" (Stoyneva & Michev, 2007), NG49: "Rosen Village" (Christov & Beshkov, 1999), NG55: "Gramatikovo Village" (Buresch & Zonkow, 1934; Schlüter, 2006a), NG59: "Sozopol" (Kovachev, 1912; Buresch & Zonkow, 1932), NG66: "Izgrev Village" (Balej, 2006), NG67: "Kiten" (Biella & Blättler, 1992; Schlüter, 2006a) "near Lozenets Village" (Bartoshik et al., 1981; Christov & Beshkov, 1999), NG68:

"near Arkutino Beach" (Schlüter, 2006a; KLOOIPLEK, 2007), "near the mouth of Ropotamo River" (Bartoshik et al., 1981), "Primorsko" (Biella, 1983; Biella & Blättler, 1992; Speybroeck, 2005; Schlüter, 2006a), NG76: "Tsarevo" (Christov & Beshkov, 1999), "Ahtopol" (Buresch & Zonkow, 1932), NG84: "Rezovo Village" (Buresch & Zonkow, 1932; Gvoždík & Šnajdr, 2001), NG85: "Simorets Village" (Gvoždík & Šnajdr, 2001, Jablonski, 2006).

ECOLOGIA BALKANICA

2022, Special Edition 5

pp. 75-77

Short note

On the Distribution of the Otter (Lutra lutra L.) in Nature Park "Strandzha" (Bulgaria)

Dilian G. Georgiev^{*©}

University of Plovdiv "Paisii Hilendarski", Faculty of Biology, Department of Ecology and Environmental Conservation, 24 Tzar Assen Str., BG-4000 Plovdiv, BULGARIA *Corresponding author: diliangeorgiev@gmail.com

Abstract. A total of 18 transects near rivers and streams of different sizes in the area of "Strandzha" Nature Park were studied. The otter was found out in 92% of the studied transects of optimal habitats. It can be assumed that the total number of otters in "Strandzha" Nature Park is 60-70 individuals.

Key words: Otter, Balkans, distribution.

The mountain regions of Bulgaria are not so favorable areas for the European Otter (*Lutra lutra* L.) providing mainly temporary usable habitats to the species, and probably low food resources (Georgiev, 2005; 2006). However the region of Strandzha Mts. situated at SE Bulgaria is consisted of low elevated hilly areas close to the Black Sea Coast, and has very suitable river habitats usable for the otters throughout the year (Georgiev, 2005).

Two previous studies considering the otter distribution in the nature park were carried out: the first by Spassov (2007), and the second by Natchev et al. (2015). However first study was never published and the second was aimed mainly on the otter diet and did not use the "standard" monitoring method of Mason & Macdonald (1986).

This short note is aimed on providing current distributional data for this species in the protected area of the Nature Park "Strandzha" in Bulgaria as a base for future

Ecologia Balkanica https://ecologia-balkanica.com monitoring proposing particular transect localities.

The study was carried out during early June of 2021 at the largest rivers in the area, providing permanently inhabitable habitats for the species. The "standard" otter monitoring method of Mason & Macdonald (1986) accepted and for Bulgaria was used. This method for otter population monitoring was developed for rivers where 600 m lengths (transects) of river bank are selected at intervals of 5-8 km and searched for evidence of otter presence. If otter presence is detected the transect walk is stopped. If there are no any signs of otter presence in the whole 600 m bank length, the sample is considered "negative". Otter signs (spraints, footprints, food remains) were localized using GPS receiver.

A total of 18 transects near rivers of different sizes in the area of "Strandzha" Nature Park were studied. Photos and GPS files for all studied areas, as well as an Excel

> Union of Scientists in Bulgaria – Plovdiv University of Plovdiv Publishing House

file with a description of the points were created as database and given to the nature park authorities.

The otter was found out in 12 of a total of 18 studied transects (Fig. 1) of running waters. These were 66% positive sites. However, some of these studied habitats in which the species has not been registered were secondary, temporarily inhabitable ones. These were: a small river in Ahtopol Town, a karst stream in the Kovach Area, a small stream near the village of Evrenozovo and a small river near the chapel of St. Panteleimon near the village of Brashlyan. If they are excluded, the otter was found out in 12 of the 13 studied transects of optimal habitats - 92% positive sites.

Registrations of the species in the respective transects with their GPS coordinates:

8.6.2021, Silistar River, spraints, N42 01 20.8 E27 59 57.0; 9.6.2021, Veleka River, west of the bridge at Sinemorets, spraints, N42 03 36.7 E27 57 59.3; 10.6.2021, estuary between Ahtopol and Varvara, spraints, N42 06 38.8 E27 54 44.4; 10.6.2021, estuary north of Varvara, spraints, N42 08 04.6 E27 53 49.0; 10.6.2021, a small river near the village of Brodilovo, spraints, N42 05 15.6 E27 51 08.3; 10.6.2021, Veleka River near the village of Brodilovo, foot prints on sand and mud, N42 04 53.8 E27 51 36.9; 10.6.2021, a small river in the village of Kosti, spraints, N42 03 29.7 E27 46 52.0; 10.6.2021, Veleka River near the bridge east of Malko Tarnovo, spraints, N42 01 40.7 E27 37 18.3; 10.6.2021, small river south of the village of Stoilovo, spraints and food remains (crabs), N42 01 00.1 E27 30 16.1; 11.6.2021, Mladezhka River, at a road bridge, spraints, N42 08 15.4 E27 26 28.4; 11.6.2021, Mladezhka River, near the village of Mladezhko, spraints, N42 09 10.6 E27 22 21.9; 11.6.2021, Mladezhka River, near the Izvora Cave, spraints, N42 09 04.1 E27 21 31.7.

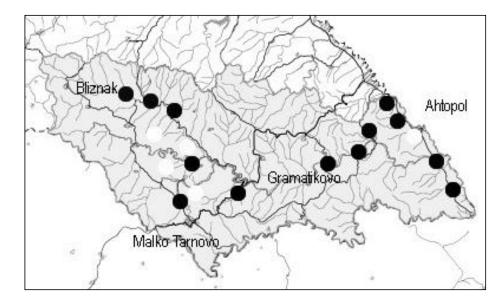


Fig. 1. Approximate transect position in "Strandzha" Nature Park during present study: black circles – positive transects, white circles – negative transects.

Species was not found at the Aidere River south of the village of Stoilovo. The possible reason could be the registered poaching: night fishing with nets and light. A report for these illegal activities was submitted immediately to the "Strandzha" Nature Park authorities by the author.

According to the accepted methodology for monitoring of the species, its population in Strandzha Nature Park can

be considered as such in a very good condition, and extrapolate the maximum density of 0.3 individuals per kilometer of river section using the criteria of Georgiev (2008). On this base, the following number of specimens along the two large rivers in the park was calculated: Veleka River - 40-50 resident individuals and Mladezhka River - 10-15 resident individuals. If we add and the shorter river sections and small tributaries in the park, providing capacity for a permanent residence of otters, it can be assumed that the total number of otters in "Strandzha" Nature Park is 60-70 individuals.

Acknowledgements

The study was funded by project "BSB ECO MONITORING - 884" Joint Monitoring for Environmental Protection in BSB countries (2020-2022). Its contents are the sole responsibility of the author and do not necessarily reflect the views of the European Union.

References

- Georgiev, D. (2005). Habitats of the Otter (*Lutra lutra* L.) in some Regions of Southern Bulgaria. *IUCN Otter Specialist Group Bulletin*, 18(1), 6-13.
- Georgiev, D. (2006). Diet of the Otter *Lutra lutra* in Different Habitats of South-Eastern Bulgaria. *IUCN Otter Specialist Group Bulletin*, 23(1), 4-10.
- Georgiev, D. (2008). Ecological monitoring study of the otter (Lutra lutra L.) in the catchments of Tundzha and Maritsa Rivers. University of Plovdiv, Faculty of Biology, Department of Ecology and Environmental Conservation. (In Bulgarian).
- Mason, C. & Macdonald, S. (1986). *Otters: Ecology and Conservation*. Cambridge University Press.
- Natchev, N., Petkov, Z., Dashev, G., Atanasova, I. & Chipev, N. (2015). Dietary specifications reflect the feeding behavior of the European

otter (*Lutra lutra*) in "Strandzha" Natural Park (Bulgaria). *Acta Scientifica Naturalis*, 1, 21-38.

Spassov, N. (2007). Order Carnivores (Carnivora). In S. Miteva, B. Mihova, K. Georgiev, B. Petrov & D. Vansink (Ed.). Mammals - important for conservation in Bulgaria. (1st Edition, pp. 217-290). Arnhem, Dutch Mammal Society VZZ. (In Bulgarian).

> Received: 24.05.2022 Accepted: 26.07.2022

ECOLOGIA BALKANICA

2022, Special Edition 5

pp. 79-81

Short note

On the Freshwater Snails of Strandzha Mountains and its Adjacent Coastal Area

Dilian Georgiev^{*1®}, Teodora Trichkova², Milcho Todorov^{2®}, Ivaylo Dedov^{3®}

¹University of Plovdiv, Faculty of Biology, Department of Ecology and Environmental Conservation, 24 Tzar Assen Str., BG-4000 Plovdiv, BULGARIA ²Institute of Biodiversity and Ecosystem Research, Bulgarian Academy of Sciences, 1 Tsar Osvoboditel Blvd., 1000 Sofia, BULGARIA ³Institute of Biodiversity and Ecosystem Research, Bulgarian Academy of Sciences, 2 Gagarin Street, 1113 Sofia, BULGARIA *Corresponding author: diliangeorgiev@gmail.com

Abstract. Six species of freshwater snails were newly recorded to the area of Strandzha Mts (Bulgaria): *Acroloxus lacustris, Anisus spirorbis, Aplexa hypnorum, Planorbarius corneus, Gyraulus albus,* and *G. laevis.* An updated check list was provided for this area containing a total of 27 species. The sum of the Palearctic and Holarctic species is highest in number (34%) but the percentage of local endemics is high too (27%). These endemics inhabit a few very restricted spring sites in the karstic regions of the mountains and belong to the genera *Bythinella, Radomaniola* and *Strandzhia.*

Key words: freshwater, snails, Balkan Peninsula, Strandzha Mountains, diversity, distribution, zoogeography.

Introduction

The freshwater snails of Strandzha Mts. are not studied in detail. A review of all published literature was done (Valkanov, 1957; Lyutskanov, 1990; Angelov, 2000; Damyanov & Liharev, 1975; Georgiev & Glöer, 2013; Georgiev & Hubenov, 2013; Georgiev, 2014). Till now a total of 21 species of freshwater snails (Mollusca, Gastropoda) have been known from Strandzha Mts. and its adjacent coastal area.

Material and Methods

Data were collected from published sources and field surveys. A portion of the materials were collected in the course of the

Ecologia Balkanica https://ecologia-balkanica.com project "Joint Monitoring for Environmental Protection in BSB countries" in various habitats in Strandzha Mts. New collections in the area were carried out by the authors mainly during various projects between 2009 and 2021. One single record from 1993 was also added. The snails were hand-collected as well as by a standard hydrobiological net.

The zoogeographical groups are considered according to Georgiev (2014). The following abbreviations are used: LE – local endemic, EuA – European-Anatolian, P – Palearctic, H – Holarctic, MSEu – middlesouth European, EuS – European-Siberian, EM – East Mediterranean, Eu – European, A – alien to Bulgaria and Europe.

> Union of Scientists in Bulgaria – Plovdiv University of Plovdiv Publishing House

Results and Discussion

Six species of freshwater snails were newly recorded to the area of Strandzha Mts:

Acroloxus lacustris (Linnaeus, 1758): 06.08.2011, Fakyiska River near Varovnik Village, N42 13 22.7 E27 11 33.5, T. Trichkova, M. Todorov leg., det.

Anisus spirorbis (Linnaeus, 1758): 29.09.2011, Arkutino Lake, N42 19 55.2 E27 43 34.1, T. Trichkova, M. Todorov leg., det.

Aplexa hypnorum (Linnaeus, 1758): 23-29.05.1993, Veleka River (?), near Sinemorets Village, coordinates not known, P. Mitov leg., I. Dedov det.;

Planorbarius corneus (Linnaeus, 1758): 06.08.2011, Fakyiska River near Varovnik Village, N42 13 22.7 E27 11 33.5, T. Trichkova, M. Todorov leg., det.

Gyraulus albus (O. F. Müller 1774): 08.06.2009, a small river at Popski Beach near Tsarevo Town, N42 10 12.4 E27 49 25.9, D. Georgiev leg., det.

Gyraulus laevis (Alder, 1838): 03.10.2012, Ropotamo River, "Velyov Vir" reservation, N42 17 59.1 E27 42 37.3, T. Trichkova, M. Todorov leg., det.

One new locality of the invasive *Potamopyrgus antipodarum* (J. E. Gray, 1843) was recorded during present study: a small river near the village of Brodilovo, 10.6.2021, N42 05 15.6 E27 51 08.3, D. Georgiev leg., det.

After our study a total of 27 species of freshwater snails were known from Strandzha Mts.

Updated check list of the freshwater snails of Strandzha Mountains

(The newly recorded species are marked with an asterisk and are in bold)

Neritidae

Theodoxus fluviatilis (Linnaeus, 1758) - EuA

Bythinellidae

Bythinella dedovi Glöer & Georgiev, 2011 - LE Bythinella elenae Glöer & Georgiev, 2011 - LE Bythinella izvorica Glöer & Georgiev, 2011 - LE Bythinella margritae Glöer & Georgiev, 2011 - LE Bythinella temelkovi Georgiev & Glöer, 2014 - LE Hydrobiidae

Radomaniola strandzhica Georgiev & Glöer, 2013 - LE Strandzhia bythinellopenia Georgiev & Glöer, 2013 - LE

Tateidae

Potamopyrgus antipodarum (J. E. Gray, 1843) - A

Lymnaeidae

Galba truncatula (O. F. Müller, 1774) - P Radix auricularia (Linnaeus, 1758) - P Radix balthica (Linnaeus, 1758) - P Radix labiata (Rossmässler, 1835) - MSEu

Acroloxidae

*Acroloxus lacustris (Linnaeus, 1758) - EuS

Physidae

**Aplexa hypnorum* (Linnaeus, 1758) - H *Physella acuta* (Draparnaud, 1805) - A

Planorbidae

Ancylus fluviatilis (O.F. Müller, 1774) - Eu *Anisus spirorbis (Linnaeus, 1758) - P Anisus vorticulus (Troschel, 1834) - EuS Ferrissia fragilis (Tryon, 1863) - A *Gyraulus albus (O. F. Müller 1774) - H *Gyraulus laevis (Alder, 1838) - H Gyraulus piscinarum (Bourguignat, 1852) - EM Hippeutis complanatus (Linnaeus, 1758) - P *Planorbarius corneus (Linnaeus, 1758) - EuS Planorbis planorbis (Linnaeus, 1758) - H Segmentina nitida (O. F. Müller, 1774) - P

With its unique geographical location and geology, Strandzha Mountains have a specific complex of freshwater snail species, taking into distribution (Fig. account their 1). The percentage of Palearctic and Holarctic species is typically the highest (34%), followed by local endemics which percentage is also high (27%). The endemics inhabit a few very small spring sites in the karstic regions of the mountains. These are mainly representatives of the genus Bythinella (5 recently described species), one species of Radomaniola, and one of Strandzhia (the only known species from this genus). The other zoogeographical categories are represented with a low percentage and are relatively evenly distributed. However some parts of the mountains still remain unexplored, especially its underground waters where some more local endemics of Rissooidea could be found.

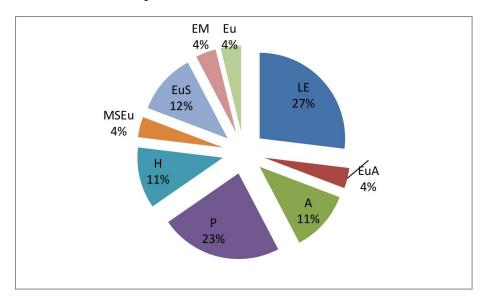


Fig. 1. Zoogeographical structure of the freshwater snail complex known from Strandzha Mountains and its adjacent coastal area.

Acknowledgements. Part of the trips of D. Georgiev were financed by project "BSB ECO MONITORING - 884" Joint Monitoring for Environmental Protection in BSB countries (2020-2022). The contents of this short note are the sole responsibility of the authors and do not necessarily reflect the views of the European Union. We thank Prof. Plamen Mitov for the provided specimens of *A. hypnorum*.

References

- Angelov, A. (2000). *Mollusca (Gastropoda et Bivalvia) aquae dulcis, catalogus Faunae Bulgaicae.* Pensoft & Backhuys Publishing, Sofia, Leiden.
- Georgiev, D. (2014). *The Freshwater Snails of Bulgaria*. Plovdiv University Press. (In Bulgarian).
- Georgiev, D. & Glöer, P. (2013). Identification key of the Rissooidea (Mollusca: Gastropoda) from Bulgaria with a description of six new species and one new genus. *North-Western Journal of Zoology*, 9(1), 103–112.
- Georgiev, D. & Glöer, P. (2014). A new species of *Bythinella* from Strandzha Mountain, SE

Bulgaria (Gastropoda: Risooidea). *Ecologica Montenegrina*, 1(2), 78-81. doi: 10.37828/em.2014.1.10.

- Georgiev, D. & Hubenov, Z. (2013). The freshwater snails (Mollusca: Gastropoda) of Bulgaria: updated checklist of species and distributional data. *Folia Malacologica*, 21(4), 237-263. doi: 10.12657/folmal.021.026.
- Glöer, P. & Georgiev, D. (2011). Bulgaria, a hot spot of biodiversity (Gastropoda: Rissooidea)? *Journal of Conchology*, 40(5), 1-16.
- Lyutskanov, D. (1990). Size-weight characteristic of the representatives of the genus *Theodoxus* Montfort in Veleka River. *Travaux Scientifiques, Universite de Plovdiv "Paisii Hilendarski", Biologie, Animalia,* 28(6), 11-25. (In Bulgarian).
- Valkanov, A. (1957). Katalog unserer Schwarzmeerfauna. *Trudove na Morskata Biologichna Sluzhba, Varna, 19, 1-*62. (In Bulgarian, Russian and German summary).

Received: 06.06.2022 Accepted: 30.07.2022

ECOLOGIA BALKANICA

2022, Special Edition 5

pp. 83-86

Short note

A Case of Deformed Carapaces of the European Pond Turtle (Emys orbicularis) from Veleka River (SE Bulgaria)

Ivelin A. Mollov^{1*0}, Tsvetelina D. Petrova²

¹University of Plovdiv "Paisii Hilendarski", Faculty of Biology, Department of Ecology and Environmental Conservation, 24 Tzar Assen Str., BG-4000 Plovdiv, BULGARIA ²Regional Natural History Museum – Plovdiv, 34 Hristo G. Danov Str., BG-4000 Plovdiv, BULGARIA *Corresponding author: mollov_i@uni-plovdiv.bg

Abstract. Herein we report a peculiar case of deformed carapaces of 4 individuals of the European Pond Turtle (*Emys orbicularis*) from Veleka RIver in "Strandzha" Nature Park. A discussion of their potential causes and comparison with similar cases are also given.

Key words: carapaces deformities, Emys orbicularis, Veleka River, Strandzha, Bulgaria.

During a monitoring study on the populations of the European Pond Turtle Emys orbicularis (Linnaeus, 1758) and the Balkan Pond Turtle Mauremys rivulata (Valenciennes, 1833) in "Strandzha" Nature Park (Mollov et al., 2021) we managed to capture 4 adult individuals with strangely deformed carapaces (Fig. 1). All turtles were captured on land by hand in a spillway at the mouth of Veleka River (42°03'55.7"N, 27°58'24.2"E) and on the right riverbank, close to the mouth (42°03'53.1"N, 27°58'12.5"E). The carapaces and plastrons of the captured individuals looked very deformed from their normal shape and color (Fig. 1). Some authors describe the same phenomenon for E. orbicularis from other locations in Bulgaria and Europe. Unjiyan (2000) published a photo of an adult female (p. 74, fig. 31) from 23.05.1967, from the Srebarna Reserve (NE Bulgaria), with similar deformations on the carapace, which we also observed at the mouth of the Veleka River, but the author does not give any explanations for this condition. Similar deformations of the carapace

Ecologia Balkanica https://ecologia-balkanica.com were also observed by Dr. O. Todorov (2022, pers. comm.) from the Srebarna Reserve.



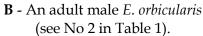
Fig. 1. The study site (a temporary spillway near the mouth of Veleka River ("Strandzha" NP).

A possible explanation for the observed deformities is provided by Cyren (1941), who described an adult *E. orbicularis* of Euboea, Greece with a carapace that also had deformities (very similar to those observed by us). The stated cause is a significant overgrowth of algae on the shell. According to the author, this did not interfere in any way with the turtle he describes.

Union of Scientists in Bulgaria – Plovdiv University of Plovdiv Publishing House A Case of Deformed Carapaces of the European Pond Turtle (Emys orbicularis) from Veleka River (SE Bulgaria)



A - An adult female *E. orbicularis* (see No 1 in Table 1).





C - An adult male *E. orbicularis* (see No 3 in Table 1).



D - An adult female *E. orbicularis* (see No 4 in Table 1).

Fig. 2. The captured individuals of *E. orbicularis* from the mouth of Veleka River. Photos: I. Mollov. All captured individuals have severe deformities on the carapace and plastron, where the black smooth other shell with the normal coloration for this species is completely destroyed and lower layers significantly deformed.

Table 1. Morphometric characteristics of the captured *Emys orbicularis* individuals with deformed carapaces from Veleka River (see Mollov et al. (2021) for methodology and abbreviation).

No	Sex	Weight (W), g	SCL, mm	MPL, mm	H, mm	MCW, mm	Date (hour)
1.	Female	475	131.5	125.0	56.0	96.0	01.06.2021 / 17:09
2.	Male	485	140.0	134.0	59.0	108.6	01.06.2021 / 17:29
3.	Male	660	153.0	147.0	66.0	112.4	01.06.2021 / 17:29
4.	Female	515	133.5	130.0	55.0	120.0	2.7.2021 / 14:35

We think that this explanation fits, since the same deformities are presented in Akgul et al. (2014, p. 27, fig. 4) from *E. orbicularis* individuals from Turkey, and the extend of the deformities, depends on the the extent of the algal plaques. If the reason for these deformities was something in the water (like pH, salinity, etc.), then all turtles would have been affected. We found these deformities on only these four individuals. In our opinion much more individuals are affected by the algae, but we managed to capture only four. All captured individuals seemed otherwise healthy and undisturbed by these deformities. Also we did not observe this phenomenon on *Mauremys rivulata* (occurring simpatrically with *E. orbicularis* at the study site). Again based on the results presented by Akgul et al. (2014) *E. orbicularis* is much more affected (especially adult turtles), than *M. rivulata*.

Soylu et al. (2006) reported fifty-three species of epizoic algae growing on Emys orbicularis from several locations in the Central Anatolia region, Turkey, with significant variation in algal communities from different sites. Akgul et al. (2014) studied in more detail the algae developing on the surface of the carapace of individuals of M. rivulata and E. orbicularis from Kayak River Delta (Saros Gulf, Canakkale Province, Turkish Thrace). The study describes fourteen taxa of epizoic algae, the most common being species from the genera Chamaesiphon, Phormidium and Oscillatoria. Greater algal growth was found on E. orbicularis than in M. rivulata. A similar study was also done by Fayolle et al. (2016), who studied epizoic algae on the carapaces of a total of 60 ind. of Emys orbicularis in three shallow Mediterranean wetlands located in the Camargue, France. The carapace and plastron of the individuals were sampled, and seventy-seven epizoic algal species were identified, grouped into 51 Bacillariophyta, 11 Chlorophyta, 7 Cyanophyta, 6 Euglenophyta, 1 Dinophyta and 1 Xanthophyta taxa. These findings show a clear distribution of epizoic algae according to taxonomic group density, with the taxa Chlorophyta and Cyanophyta dominating the carapace and representatives from the taxon Xanthophyta (genus Vaucheria) dominating the plastron. Algal assemblages did not vary significantly among the wetlands studied.

Studies on the epizoic algal assemblages on the freshwater turtles in Bulgaria has not been conducted so far, so in our opinion this finding is important and could serve as basis on future research on this interesting symbiotic relationship. The relationship between turtle and algae is considered commensal, since algae take advantage of the movement of their host for access to resources and dispersion, while algae generally have little effect on the health of their host (Wahl, 2008; Roubeix et al., 2021).

Acknowledgements. This short note was produced with the financial assistance of the European Union under the project "BSB ECO MONITORING - 884" funded by Joint Operational Program for Cross-Border Cooperation - the European Neighborhood Instrument "Black Sea Basin 2014-2020. Its contents are the sole responsibility of the authors and do not necessarily reflect the views of the European Union. The authors would like to thank Dr. Ognyan Todorov (Regional Natural History Museum Plovdiv) for his data and valuable comments.

References

- Akgul, R., Çaprazli, T., Türker, N., Erduğan, H. & Tosunoğlu, M. (2014). Epizoic algae on *Emys orbicularis* (Linnaeus, 1758), and *Mauremys rivulata* (Valenciennes, 1833), in the Kayak River Delta (Saros Bay, Turkey) (Testudines: Emydidae, Geoemydidae). *Herpetozoa*, 27, 21-28.
- Cyren, O. (1941). Beitrage zur Herpetologie der Balkanhalbinsel. Herausgegeben von Buresch I. Mitteilungen aus den Königlichen Naturwissenschaftlichen Instituten in Sofia - Bulgarien. Sofia. pp. 41-45.
- Fayolle, S., Moriconi, C., Oursel, B., Koenig, C., Suet, M., Ficheux, S., Logez, M. & Olivier, A. (2016). Epizoic algae distribution on the carapace and plastron of the European pond turtle (*Emys orbicularis*, Linnaeus, 1758): A study from the

Camargue, France. *Cryptogamie, Algologie,* 37(4), 221-232. doi: 10.7872/crya/v37.iss4.2016.221.

- Mollov, I., Petrova, Ts., Todorov, O. (2021). Local and Invasive Species of Freshwater Turtles (Reptilia: Emydidae, Geoemydidae) in the Eastern Part of Strandzha Nature Park (Bulgaria) - Distribution and Populations Assessment. *Ecologia Balkanica*, 13(2), 223-237.
- Roubeix, V., Attia, L., Chavaux, R., Very, F., Olivier, A., Ector, L. & Vassal, V. (2021). Specificity of diatom communities attached on the carapace of the European pond turtle (*Emys orbicularis*). Advances in Oceanography and Limnology, 12(1). doi: 10.4081/aiol.2021.9119.
- Soylu, E.N., Gönülol, A., Sukatar, A., Ayaz, D. & Tok, C.V. (2006). Epizoic freshwater algae on *Emys orbicularis* (Testudinata: Emydidae) from the Central Anatolia region of Turkey. *Journal of Freshwater Ecology*, 21(3), 335-338. doi: 10.1080/02705060.2006.9665033.
- Undjian, E. (2000). Studies on the vertebrates in the valley of "Lomovete" and the territory of nature park "Russenski Lom", district Russe and Razgrad, III. Amphibians, IV. Reptiles. Publ. NP "Russenski Lom", Russe, 88 p. (In Bulgarian).
- Wahl, M. (2008). Ecological lever and interface ecology: epibiosis modulates the interactions between host and environment. *Biofouling*, 24, 427-438. doi: 10.1080/08927010802339772.

Received: 28.07.2022 Accepted: 18.08.2022

ECOLOGIA BALKANICA

2022, Special Edition 5

pp. 87-89

Short note

Body Condition of the European Pond Turtle (Emys orbicularis) and the Balkan Pond Turtle (Mauremys rivulata) from Silistar River (SE Bulgaria)

Ivelin A. Mollov^{*®}

University of Plovdiv "Paisii Hilendarski", Faculty of Biology, Department of Ecology and Environmental Conservation, 24 Tzar Assen Str., BG-4000 Plovdiv, BULGARIA *Corresponding author: mollov_i@uni-plovdiv.bg

Abstract. Fulton's condition factor and the scaled mass index of the European Pond Turtle (*Emys orbicularis*) and the Balkan Pond Turtle (*Mauremys rivulata*) populations from Silistar RIver in "Strandzha" Nature Park were calculated and compared. *E. orbicularis* shows greater values of both indices, than *M. rivulata*.

Key words: Emys orbicularis, Mauremys rivulata, body condition.

Introduction

Body condition is a major concept in ecology considered in many studies, and a variety of non-destructive methods are often used to estimate the condition of individuals based on the relationship between the mass and the length of the body. There is currently no consensus among ecologists about the most appropriate body condition index (BCI) method, and most authors usually tend to apply a method used previously by their peers (Peig & Green, 2010).

Condition indices are used to quantify individual health and they are often used in addition to ecological studies (Stevenson & Woods Jr., 2006). In a previous study on the populations of the European Pond Turtle -*Emys orbicularis* (Linnaeus, 1758) and the Balkan Pond Turtle - *Mauremys rivulata* (Valenciennes, 1833) in "Strandzha" Nature Park (Mollov et al., 2021) we presented new data on the ecological properties of the above-mentioned species of aquatic turtles.

Ecologia Balkanica https://ecologia-balkanica.com In our stidy we used a BCI defined in the sense of Willemsen & Hailey (2002), where the log_{10} actual weight of the individual is devided the expected weight of the individual as a function of size. The expected weight of the individuals was obtained according to the modified ellipsoid volume formula (after Loehr et al., 2004).

In the current short note a different aproach for calculating the BCI is applied, based on weight and length of the body.

Material and Methods

For the estimating the body condition of the two species of aquaic turtles we used two separate approaches, based on weight and length of the body.

Fulton's condition factor (CF)

Originally developed for fish this is probably the most frequently used metric, for calculating individual fitness (Fulton 1904; Stevenson & Woods Jr., 2006). *CF* is computed as body mass divided by the

> Union of Scientists in Bulgaria – Plovdiv University of Plovdiv Publishing House

cube of body length. In the current study we used a multiplier of 10^4 . The calculation of CF assumes isometric growth (isometry in which shape and body composition does not change with size) because length is raised to the 3^{rd} power. This is a fair approximation for many species, including Emys orbicularis (Zuffi et al., 2017).

Scaled mass index (SMI)

The scaled mass index was calculated as an index of body condition following Peig & Green (2009; 2010) and is calculated with the following formula:

$$SMI_i = M_i * \left(\frac{L_0}{L_i}\right)^{b_{SMA}},$$

where: SMI - scaled mass index (the predicted body mass for individual i when the linear body measure is standardized to L_0); M_i - the mass (body weight) of the individual i, measured in grams (g); L_i - straight carapace length, measured with a caliper (with an accuracy of 0.1 mm), L_0 - the arithmetic mean value for L for the

study population; b_{SMA} - the scaling exponent, that is, the slope of a standardised major axis (SMA) regression (also know as RMA or reduced major axis regression) of the length relationship. The scaling exponent b_{SMA} was calculated using In-transformed data by dividing the slope from the RMA regression by the Pearson's correlation coefficient r, using the "RMA" v.1.21 software (Bohonak & van der Linde 2004).

The data were analyzed by descriptive statistics. Comparison of CF and SMI between the two aquatic turtle species was done using the Mann-Whitney U-test, where differences with p<0.05 [α =5%] were considered statistically significant. All statistical analises (except for the RMA regression) were performed using the PAST v.4.0 software (Hammer et al., 2001).

Results and Discussion

Details of the morphometric variables measured in both studied species species of aquatic turtles from Silistar River are presented in Table 1.

Table 1. Straight carapace length (L, mm), body weight (M, g), Fulton's condition factor (CF), scaled mass index (SMI) and standard deviations (SD), and details of the scaling exponents used to calculate the SMI in the two studied species of freshwater turtles. The regression coefficients for standardised major axis regressions of M on L (b_{SMA}) and the 95% confidence intervals are also shown. Mean length shown was used as L_0 , when calculating the SMI.

Species	n	$L \pm SD$	M ± SD	CF ± SD	SMI ± SD	b _{SMA}	b _{SMA} (CI 95%)
Emys orbicularis	14	120.60 ± 20.87	303.0 ± 134.37	1.62 ± 0.16	284.01 ± 26.12	2.871	2.50 - 3.08
Mauremys rivulata	16	129.23 ± 32.05	318.12 ± 226.05	1.26 ± 0.20	222.89 ± 37.21	3.235	2.71 - 3.47

As mentioned before the Fulton's condition factor assumption is growth to be isometric, since the length is raised to the 3^{rd} power. This seems to be true for *Mauremys rivulata*, since the b_{SMA} value is 3.235, and somewhat true for *Emys orbicularis* as the b_{SMA} value is very close to 3, namely 2.871 and all confidence intervals for b_{SMA} were below around 3 as well (Table 1).

E. orbicularis shows a statistically significant higher values of the *CF* (U=17.0,

z=3.93, p=0.0001) and *SMI* index (U=18.00, z=3.98, p=0.00002) than *M. rivulata* in Silistar River.

These results could be used in future studies on the body condition of the native aquatic turtles in Bulgaria.

Acknowledgements. This short note was produced with the financial assistance of the European Union under the project "BSB ECO MONITORING - 884" funded by Joint Operational Program for Cross-Border Cooperation - the European Neighborhood Instrument "Black Sea Basin 2014-2020. Its contents are the sole responsibility of the authors and do not necessarily reflect the views of the European Union.

References

- Bohonak, A.J. & van der Linde, K. (2004). RMA: Software for Reduced Major Axis regression, Java version. v.1.21. Retrieved from: kimvdlinde.com.
- Fulton, T.W. (1904). The rate of growth of fishes. Fish Board of Scotland Annual Report, 22, 141–241.
- Loehr, V., Henen, B. & Hofmeyr, M. (2004). Reproduction of the smallest tortoise, the Namaqualand speckled padloper, *Homopus signatus signatus*. *Herpetologica*, 60, 444–454. doi: 10.1655/03-59.
- Mollov, I., Petrova, Ts., Todorov, O. (2021). Local and Invasive Species of Freshwater Turtles (Reptilia: Emydidae, Geoemydidae) in the Eastern Part of Strandzha Nature Park (Bulgaria) -Distribution and Populations Assessment. *Ecologia Balkanica*, 13(2), 223-237.
- Peig, J. & Green, A.J. (2009). New perspectives for estimating body condition from mass/length data: the scaled mass index as an alternative method. *Oikos, 118,* 1883–1891. doi: 10.1111/j.1600-0706.2009.17643.x.
- Peig, J. & Green, A.J. (2010). The paradigm of body condition: a critical reappraisal of current methods based on mass and length. *Functional Ecology*, 24, 1323–1332.
- Stevenson, R.D. & Woods Jr., W.A. (2006). Condition indices for conservation: new uses for evolving tools. *Integrative and Comparative Biology*, 46(6), 1169– 1190. doi: 10.1093/icb/icl052.
- Willemsen, R. & Hailey, A. (2002). Body mass condition in greek tortoises: regional and interspecificvariation. *Herpetological Journal*, 12, 105-114.

Zuffi, M.A.L., Mangiacotti, M., Masucci, G.D., Sacchi, R., Scali, S. & Sannolo, M. (2017). Stable or plastic body shape? *Ennys* orbicularis hatchlings-juveniles growth patterns under different ecological conditions. *North-Western Journal Of Zoology*, 13(2), 262-270.

> Received: 28.07.2022 Accepted: 25.08.2022

Reviewers Acknowledgment

Peer reviewers are key to advancing scholarship and contributing to the quality of scholarly journals. We would like to thank the following reviewers who have taken part in the peer-review process for Special Edition 5, 2022 of Ecologia Balkanica.

Richard Seigel - Towson University, Department of Biological Sciences, Towson (USA)

Gana Gecheva - University of Plovdiv "Paisii Hilendarski", Faculty of Biology, Department of Ecology and Environmental Conservation (BULGARIA)

Ivelin Mollov - University of Plovdiv "Paisii Hilendarski", Faculty of Biology, Department of Ecology and Environmental Conservation (BULGARIA)

Kiril Vassilev - Institute of Biodiversity and Ecosystem Research, BAS (BULGARIA)

Dian Georgiev - Trakia University, Stara Zagora (BULGARIA)

Miroslav Antov - University of Plovdiv "Paisii Hilendarski", Faculty of Biology, Department of Zoology (BULGARIA)

Michael Weingardt - Friedrich Schiller University Jena, FSU (GERMANY)

Spas Uzunov - Bulgarian Biodiversity Foundation (BULGARIA)

Teodora Pashova - Agricultural University - Plovdiv (BULGARIA)

Zdravko Hubenov - Institute of Biodiversity and Ecosystem Research, BAS (BULGARIA)

Nikolay Spassov - National Natural History Museum - Sofia (BULGARIA)

Nikolay Natchev - Shumen University, Faculty of Natural Sciences, Department of Biology (BULGARIA)

ECOLOGIA BALKANICA - INSTRUCTIONS FOR AUTHORS (2022)

General information

Submissions to "Ecologia Balkanica" can be original studies dealing with all fields of ecology, including ecology and conservation of microorganisms, plants, animals, physiological ecology, behavioral ecology, population ecology, population genetics, community ecology, ecosystem ecology, parasitology, animal evolution, ecotoxicology, ecological monitoring and bioindication, landscape and urban ecology, conservation ecology, as well as new methodical contributions in ecology. The journal is dedicated to publish studies conducted on the Balkans and Europe. Studies conducted anywhere else in the world maybe accepted only as an exception after decision of the Editorial Board and the Editor-In-Chief. The Editorial Board of "Ecologia Balkanica" reserves its right to reject publication of any manuscript which does not fit the aim and scope or does not comply with these instructions.

Manuscript submission

The following types of manuscripts are accepted: *short research notes* (up to 4 pages) and *research articles* (4 to 10 pages). The author's fee for a research article is 50 euros for standard length up to 10 pages. Additional 3 euros are charged for each extra page above 10. *Research articles* should present significant original research in the various fields of ecology, mentioned above. *Short research notes* are shorter submissions of a preliminary nature or those including new records or observed phenomenon, etc. The author's fee for short notes is 30 euros. The Editor reserves the right to decide if a manuscript should be treated as a short note or research article. In general, studies that are purely descriptive, mathematical, documentary, and/or natural history will not be considered for publication.

Manuscripts must conform strictly with the instructions for authors and sent to the Editor. All manuscripts must be accompanied with a cover letter, signed by ALL authors, which can be downloaded from here. All fields from the cover letter form must be filled out and the cover letter must be sent along with the full text of the manuscript to the journal's e-mail. Incoming manuscripts are initially judged by the Editor. *Manuscripts may be rejected without peer review if they do not comply with the instructions to authors or are beyond the scope of the journal.* If the manuscript is acceptable, it will be forwarded to referees for evaluation. All manuscripts are peer-reviewed by 2 or 3 independent reviewers. After final edition and approval by the Editorial Board, the manuscript will be accepted for publication. The Editor reserves the right to make editorial changes. Authors retain copyright and grant the journal right of first publication with the work simultaneously licensed under a Creative Commons Attribution (CC-BY) 4.0 License that allows others to share the work with an acknowledgment of the work's authorship and initial publication in this journal.

Legal requirements

Ecologia Balkanica follows the standards for Ethics and Publication Malpractice set by the Committee on Publication Ethics (COPE) and guidelines of Open Access Scholarly Publishing Association (OASPA). Conformance to standards of ethical behavior is therefore expected of all parties involved: authors, reviewers, editors, and the publisher. Submission of a manuscript implies: that the work described has not been published previously (except in the form of an abstract, or as part of a published lecture, or thesis); that it is not under consideration for publication anywhere else; that its publication has been approved by all co-authors, if any, as well as by the responsible authorities - tacitly or explicitly - at the institute where the work has been carried out. The publisher will not be held legally responsible should there be any claims for compensation.

Manuscript preparation

Language

The manuscripts must be written in English. *Contributors who are not native English speakers are strongly advised to ensure that a colleague fluent in the English language*, if none of the authors is so, *has reviewed their manuscript*. Spelling should be British or American English and should be consistent throughout the text. All abbreviations and acronyms should be defined at first mention. To facilitate reader comprehension, abbreviations should be used sparingly.

Technical information

Submissions must be in **electronic version only**, as well as the original figures and tables, implemented in the text. Figures must be sent as separate files as well (see more information below). The manuscript text should be **prepared in MS Office format (.docx)**, justified, font size 11, font "Book Antiqua", without footnotes, column or page breaks, single spaced (about 60 lines per page), on A4 (210 x 297 mm) paper, with margins of exactly 2.5 cm on each side. Pages and lines should not be numbered!

The manuscripts should conform to the following format:

Title: Provide a title that is concise, but also an informative synthesis of the study. Where appropriate, include family or higher taxon.

Author(s): Full first name(s), middle initials and surname(s) in *bold italic*. The corresponding author should be marked with the *-symbol. **Please provide the ORCID IDs for ALL authors and co-authors.**

Affiliation(s) with postal address: As complete as possible. Affiliation should be given in the following order – University (Institute), Faculty, Department, postal address, city, COUNTRY (in capital letters). E-mail address is given only for the corresponding author!

Abstract: Maximum length 250 words. The abstract should state briefly the objective of the research, the primary results and major conclusions, with no description of methods, discussions, references and abbreviations.

Key words: Usually 3-10 words suitable for information-retrieval system.

The standard order of sections should be: Abstract, Key words, Introduction, Material and Methods, Results, Discussion (or Results and Discussion), Conclusions (optional), Acknowledgments (optional) and References.

The *Introduction* has to explain the actuality of the researched problem and give the aim of the study.

Materials and Methods have to provide sufficient information to permit repetition of the experiment and/or fieldwork. The technical description of study methods should be given only if such methods are new; otherwise a short presentation is enough.

The *Results* section must be a concise presentation of the finding of the study. <u>Presentation of the same information as text and/or figure and/or table is</u> <u>forbidden!</u>

The *Discussion* section should be separated from the results section at full-length papers and should deal with the significance of the results and their relationship to the aims of the paper. Also include how the findings of the paper will change or influence the state of our knowledge about the topic at hand. In separate cases a joint section "Results and Discussion" is allowed, but not preferable.

The *Conclusions* should shortly describe the main contributions and recommendations of the study without including citations and statistics.

In the *Acknowledgments* section all persons and organizations that helped during the study in various ways, as well as the organization that financed the study must be listed.

Short Notes (generally less than four-five manuscript pages) should be produced as continuous text, preceded by an abstract of no more than 150 words.

Tables: The tables must not repeat information already presented in the figures or in the text. Each table must be self-explanatory and as simple as possible. Avoid large landscape oriented tables! Tables must be numbered consecutively. <u>They should be placed within the text at the desired position by the author(s).</u> An explanatory caption, located on the top of the table, should be provided.

Example:

Table 1. Shannon-Wiener indexes in the burned (H_{burned}) and control ($H_{control}$) territory for the total duration of the study (2004–2006).

Figures: They must not repeat information already presented in the tables or in the text. Lines and letters in figures must be able to be enlarged or reduced without reduction in quality. They should conform to the size of the type area (up to 16×24 cm) which is the limit for all illustrations. Magnification should be shown by scale bars. All illustrations must be sharp, of high quality with at least 300 dpi. The following formats are acceptable: JPEG, PNG, TIFF, EPS. The figures must be numbered consecutively and should be provided with an explanatory legend below them. *When the figures present maps of the studied area, we recommend using some kind of*

GIS software for the preparation of the maps, or use of other indicative or topographical maps. Satellite or aerial photos (especially from Google Earth) of the studied area will no longer be acceptable! <u>All figures must be placed within the text at the desired</u> <u>position by the author(s)</u>.

Example:

Fig. 1. Indicative map of the study area.

All tables and figures must be referred to in the text!

Citations and references

From January 2020, Ecologia Balkanica adopts the APA (American Psychological Association) bibliographic style (7th edition – 2020).

APA Referencing Basics: In-Text Citation

In-text references must be included following the use of a quote or paraphrase taken from another piece of work. Direct copy-paste from another source is not acceptable! Submitted manuscripts will be pre-checked for plagiarism and auto-plagiarism. Intext citations are citations within the main body of the text and refer to a direct quote or paraphrase. They correspond to a reference in the main reference list. These citations include the surname of the author and date of publication only. For example: Smith (2017) states... Or ...(Smith, 2017). In case of two authors: the surname of both authors is stated with an ampersand between. For example: Smith & Smith (2017) state... Or ...(Smith, 2017). In case of three or more authors add "et al." after the first author's surname (*et alii*, from Latin means "and others"): Smith et al. (2017) state... Or ...(Smith et al., 2017).

If the author of the cited source is unknown, the first few words of the reference should be used. This is usually the title of the source. If this is the title of a book, periodical, brochure or report, is should be italicised. For example: (*A guide to citation*, 2017). If this is the title of an article, chapter or web page, it should be in quotation marks. For example: ("APA Citation", 2017).

Citing authors with multiple works from one year:

Works should be cited with a, b, c etc. following the date. These letters are assigned within the reference list, which is sorted alphabetically by the surname of the first author. For example: (Smith, 2017a) Or (Smith, 2017b).

Citing multiple works in one parentheses:

If these works are by the same author, the surname is stated once followed by the dates in order chronologically. For instance: Smith (2007, 2013, 2017) Or (Smith, 2007, 2013, 2017)

If these works are by multiple authors then the references are ordered alphabetically by the first author separated by a semicolon as follows: (Brooks, 2000; Smith & Smith 2017; Swaen, 2015, 2017a, 2017b; Thomson et al., 2015).

Citing a group or organisation: (World Health Organization, 2015).

Examples:

A journal article

Citing a journal article in print:

- Author, A. (Publication Year). Article title. Periodical Title, Volume(Issue), pp-pp.
- Author, A. & Author, B. (Publication Year). Article title. *Periodical Title, Volume*(Issue), pp-pp.
- Author, A., Author, B. & Author, C. (Publication Year). Article title. *Periodical Title, Volume*(Issue), pp-pp.

Citing an online journal article:

- Author, A. (Publication Year). Article title. *Periodical Title, Volume*(Issue), pp-pp. doi: XX.XXXX or Retrieved from URL.
- Author, A. & Author, B. (Publication Year). Article title. *Periodical Title, Volume*(Issue), pp-pp. doi: XX.XXXX or Retrieved from URL.
- Author, A., Author, B. & Author, C. (Publication Year). Article title. *Periodical Title, Volume*(Issue), pp-pp. doi: XX.XXXX or Retrieved from URL.
- *Notes:* When creating your online journal article citation, keep in mind: APA does NOT require you to include the date of access/retrieval date or database information for electronic sources. You can use the URL of the journal homepage if there is no doi number assigned and the reference was retrieved online. A doi (digital object identifier) is an assigned number that helps link content to its location on the Internet. It is therefore important, if one is provided, to use it when creating a citation. All doi numbers begin with a 10 and are separated by a slash.

A book

Citing a book in print:

Author, A. (Year of Publication). *Title of work*. Publisher City, Country: Publisher.

Author, A. & Author, B. (Year of Publication). *Title of work*. Publisher City, Country: Publisher.

Author, A., Author, B. & Author, C. (Year of Publication). *Title of work*. Publisher City, Country: Publisher.

Notes: When citing a book in APA, keep in mind: capitalize the first letter of the first word of the title and any subtitles, as well as the first letter of any proper nouns. The full title of the book, including any subtitles, should be stated and *italicized*.

Citing an e-book:

E-book is short for "electronic book." It is a digital version of a book that can be read on a computer, e-reader (Kindle, Nook, etc.), or other electronic device.

APA format structure:

- Author, A. (Year of Publication). *Title of work*. Retrieved from http://xxxx or DOI: xxxxxxxxxx
- Author, A. & Author, B. (Year of Publication). *Title of work*. Retrieved from http://xxxx or DOI: xxxx
- Author, A., Author, B. & Author, C. (Year of Publication). *Title of work*. Retrieved from http://xxxx or DOI: xxxx

Citing edited book:

Author, A. (Ed.). (Year of Publication). *Title of work.* Publisher City, Country: Publisher.

Author, A. & Author, B. (Eds.). (Year of Publication). *Title of work*. Publisher City, Country: Publisher.

Author, A., Author, B. & Author, C. (Eds.). (Year of Publication). *Title of work*. Publisher City, Country: Publisher.

Book without known author:

Example: Management plan for the protected area for birds BG 0002086, "Rice Fields Tsalapitsa". (2013). Retrieved from https://plovdiv.riosv.com (In Bulgarian)

Proceedings or book chapter:

Author, A. (Year of Publication). Title of work. In A. Author (Ed.). *Title of the book or proceedings.* (Edition, pp. XX-XX). Publisher City, Country: Publisher.

Author, A. & Author, B. (Year of Publication). Title of work. In A. Author, & B. Author (Eds.). *Title of the book or proceedings.* (Edition, pp. XX-XX). Publisher City, Country: Publisher.

Author, A., Author, B. & Author, C. (Year of Publication). Title of work. In A. Author, B. Author, & C. Author (Eds.). *Title of the book or proceedings.* (Edition, pp. XX-XX). Publisher City, Country: Publisher.

Software:

Author, A. (Year of Publication). *Name of software*. Vers. XX. Retrieved from http://xxxx

Example:

StatSoft Inc. (2004). *STATISTICA* (*Data analysis software system*), Vers. 7. Retrieved from http://www.statsoft.com

Website:

Author, A. (Year of Publication). *Title of page*. Retrieved from http://xxxx *In case of citing website with unknown author: "Title of page"*. (Year of Publication). Retrieved from http://xxxx

European Directive:

Official European directives, issued from the European parliament and of the Council (EC) should be cited as follows (example):

EC. (2010). Directive 2010/63/EU of the European Parliament and of the Council on the protection of animals used for scientific purposes. Official Journal of the European Union, L276, 33-79. Retrieved from https://eurlex.europa.eu/LexUriServ.do?uri=OJ:L:2010:276:0033:0079:en:PDF

Legislation:

Official laws, orders etc. should be cited as follows (see examples). Biological Diversity Act. (2002). *State Gazette*, 77, 09.08.2002. (In Bulgarian). Medicinal Plants Act. (2000). *State Gazette*, 29, 07.04.2000. (In Bulgarian). Protected Areas Act. (1998). *State Gazette*, 133, 11.11.1998 (In Bulgarian).

In case of papers written in other than Latin letters, if there is an English (or German, or French) title in the summary, it is recommended to be used. If there is not such a summary, the author's names must be transcribed and the title of the paper must be translated into English. If the name of the journal is also not in Latin letters it also should be transcribed (not translated). This should be noted in round brackets at the end of the paragraph, for instance: (In Bulgarian, English summary).

Examples:

- Angelov, P. (1960). Communications entomologiques. I. Recherches sur la nourriture de certaines espèces de grenouilles. *Godishnik na muzeite v grad Plovdiv, 3,* 333-337. (In Bulgarian, Russian and French summary).
- Korovin, V. (2004). Golden Eagle (*Aquila heliaca*). Birds in agricultural landscapes of the Ural. Ekaterinburg, Russia: Published by Ural University. (In Russian).

Names of persons who provided unpublished information should be cited as follows: "(Andersson, 2005, Stockholm, pers. comm.)".

<u>Unpublished theses (BSc, MSc, PhD, DSc) are not considered officially published</u> <u>scientific literary sources, therefore from January 2015, "Ecologia Balkanica"</u> no <u>longer allows citations of such references.</u>

<u>Citing references that are still "in press" is also considered frown upon, but not forbidden. If possible, please avoid using such references.</u>

Additional requirements

For special symbols (Greek letters, symbols for male and female etc.) use the Symbol list on the Insert menu in Microsoft Word with the following preferable fonts: Symbol, Webdings, Wingdings, Wingdings 2 and Wingdings 3. Degree symbols (°) must be used (from the Symbol list) and not superscript letter "o" or number "0". Multiplication symbols must be used () and not small "x" letters. Spaces must be inserted between numbers and units (e.g., 3 kg) and between numbers and mathematical symbols (+, -, , =, <, >), but not between numbers and percent symbols (e.g., 45%).

Nomenclature and units. Follow internationally accepted rules and conventions: use the International system of units (SI). If other quantities are mentioned, give their equivalent in SI. Please use a standard format for the units and be uniform in the text, tables and figures. Please choose one of two possible styles: "m/s" or "m s-1". When using "m s-1" leave a space between the symbols.

Italic letters. The Latin genus and species names must be cited completely once in the text and should be typed in *italic*.

Statistics

Mean values should always be accompanied by some measure of variation. If the goal is to describe variation among individuals that contribute to the mean standard deviation (SD) must be used. When the aim is to illustrate the precision of the mean standard errors (SE) should be given. The last paragraph of Materials and Methods section should briefly present the significance test used. Quote when possible the used software. Real *p* values must be quoted both at significance or non-significance. The use of the sign is acceptable only at low values of *p* (e.g. p<0.0001).

Ethics

The authors of articles that are based on experiments that caused injuries or death of animals should explain and justify the grounds of the study and state that the scientific results of the study is at least in trade-off with the sufferings caused. In the Materials and Methods section of the manuscript, the authors should explain in detail and as precisely as possible the conditions of maintenance, transport, anaesthesia, and marking of animals. When available, references should be added to justify that the techniques used were not invasive. When alternative non-harming techniques exist, but were not used, the manuscripts may not be considered for publication.

Proofs and Reprints

Proof will be sent to the **first (or corresponding) author** for checking (a PDF file) only once and it should be returned without delay. Corrections should be limited to typographical errors. No additional changes of the manuscript are allowed. Following publication, the first (or corresponding) author will be provided with electronic copy (PDF) of the article. <u>Hardcopy reprints are no longer sent to the authors, since 2011.</u>

E-mail: ecologia_balkanica@abv.bg

Joint Operational Programme Black Sea Basin 2014-2020 Association for Culture, Technology, Education and Development - Plovdiv University - Strandzha 2022

Joint Operational Programme Black Sea Basin 2014-2020 is co-financed by the European Union through the European Neighbourhood Instrument and by the participating countries: Armenia, Bulgaria, Georgia, Greece, Republic of Moldova, Romania, Turkey and Ukraine. This publication was produced with the financial assistance of the European Union. Its contents are the sole responsibility of Association for Culture, Technology, Education and Development - Plovdiv University - Strandzha and other project partners and do not necessarily reflect the views of the European Union.